

Department of Community Development

Master Plan Executive Summary



Post Office Box 11130, Reno, NV 89520-0027 – 1001 E. Ninth St., Reno, NV 89512 Telephone: 775.328.6100 – Fax: 775.328.6133 – www.washoecounty.us/comdev

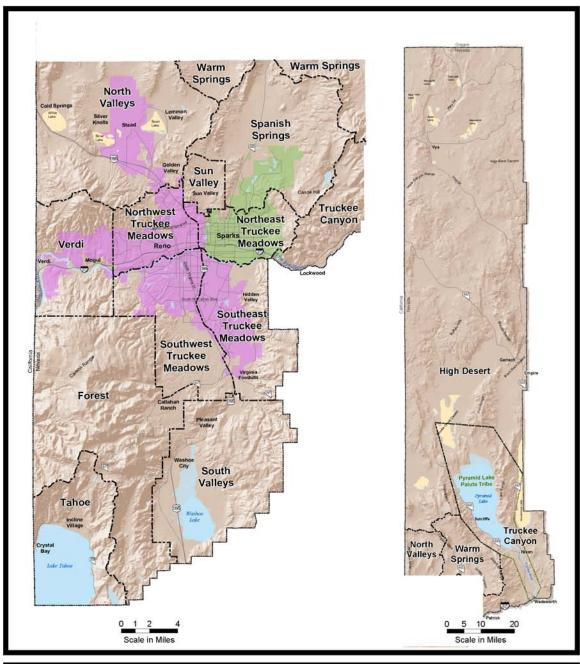


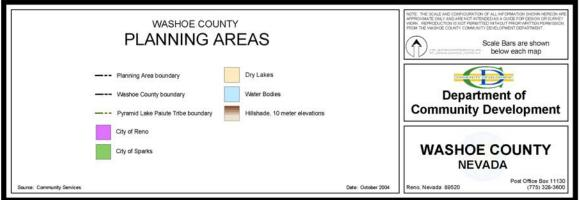
Master Plan Executive Summary

This document is one of a series which, as adopted, constitutes a part of the Master Plan for Washoe County, Nevada. This document is available at no charge from the Washoe County Department of Community Development. If you have a copy of the Master Plan notebook, please place this behind the Executive Summary tab. The Washoe County Master Plan is also available on our department's website.

In accordance with Article 820 of the Washoe County Development Code, the Executive Summary (CP10-002) was adopted by Resolution Number 10-11 of the Washoe County Planning Commission on May 20, 2010, by the Washoe County Commission on July 13, 2010, and found in conformance with the Truckee Meadows Regional Plan by the Regional Planning Commission on September 8, 2010. The adopting resolution was signed by the Washoe County Commission Chairman on September 9, 2010.

THIRD PRINTING, SEPTEMBER 2010





September 9, 2010 Page ii

Contents

	Page
Acknowledgements	iv
Introduction	1
Volume One	1
Volume Two	2
Volume Three	2
List of Maps	
Washoe County Planning Areas	ii

Acknowledgements

Washoe County Board of County Commissioners

David Humke, Chair Bonnie Weber, Vice Chair John Breternitz Kitty Jung Robert Larkin

Office of the County Manager

Katy Simon, County Manager John Berkich, Assistant County Manager David Childs, Assistant County Manager

Washoe County Planning Commission

Dian A. VanderWell, Chair Neal Cobb, Vice Chair Roger Edwards Vaughn Hartung Roy H. Hibdon William Weber D.J. Whittemore

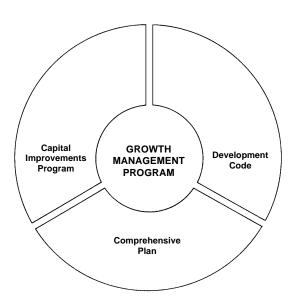
Washoe County Department of Community Development

Adrian P. Freund, FAICP, Community Development Director

September 9, 2010 Page iv

Introduction

The purpose of the Master Plan is to act as a guide for the Washoe County Board of County Commissioners, the Washoe County Planning Commission, and the community on matters relating to growth and development. The Master Plan consists of seven elements and 13 area The elements guide growth by establishing and implementing policies and action programs which address countywide issues and concerns. The area plans recognize critical conservation areas, establish existing and future land use and transportation patterns, and identify current and future public services and facilities needs for the County's planning areas. Washoe County planning and decision-making is coordinated through a series of plans and programs designed to best manage limited fiscal and environmental resources. The Master Plan plays an important part in achieving this coordination.



In general, the Master Plan applies to all of unincorporated Washoe County. However, some services and facilities that the County provides in incorporated areas are also addressed (e.g. libraries, parks, general government buildings, etc.). In accord with Nevada Revised Statute 278.025 (Tahoe Regional Planning Agency legislation) and Nevada Revised Statute 278.026 - 278.029 (Truckee Meadows Regional Planning Agency legislation), the Washoe County Master Plan must be consistent with the Tahoe Regional Plan and the Truckee Meadows Regional Plan. This is achieved through the Master Plan elements, area plans, specific and community plans. The elements cover all areas under County jurisdiction whether included in the Tahoe Regional Plan, the Truckee Meadows Regional Plan, or both. Each area plan covers a particular planning area in greater detail.

The Washoe County Master Plan provides a blueprint for all parties to follow to create a better future for our County. Any action of a local government or private developer relating to the subdivision or development of land, capital improvements, and similar activities must conform to the master plan of the local government. The Master Plan maps define the future land use patterns that the County is striving to achieve through. Ultimately, every citizen of unincorporated Washoe County is responsible for the plan and its implementation.

Volume One

Volume One of the Master Plan includes the following:

- Executive Summary
- ☐ Introduction Growth management concept, background information and plan purpose, plan implementation, format, acronyms, glossary and similar information.
- ☐ Housing Element Information, policies and action programs, and maps necessary to provide guidance to the County in addressing present and future housing needs.
- □ **Population Element** Projections of population, housing characteristics, trends in employment, and income and land use information for the County.
- ☐ Conservation Element Information, policies and action programs, and maps necessary for protection and utilization of cultural and scenic, land, water, air and other resources.

September 9, 2010 Page 1

☐ Land Use and Transportation Element Information, policies and action programs, and maps defining the County's vision for development and related transportation facilities needed for the forecasted growth, and protection and utilization of resources. ☐ Public Services and Facilities Element Information, policies and action programs, and maps for provision of necessary services and facilities (i.e. water, sewer, runoff, public safety and general government facilities, libraries, schools, parks and recreation, etc.) to serve the land use and transportation system envisioned by the County. Open Space and Natural Resource Management Plan Element Information, policies and action programs, and maps providing the necessary framework for the management of natural resources and open spaces **Volume Two** Volume Two of the Master Plan includes the following: ☐ Area Plans Sections of the Washoe County Master Plan that focus on the unincorporated planning areas and provide more detailed conservation, land use and transportation, and public services and facilities information, policies and action programs, and maps related to each area. The following area plans have been adopted for the County: Cold Springs Area Plan Forest Area Plan High Desert Area Plan North Valleys Area Plan South Valleys Area Plan Southeast Truckee Meadows Area Plan Southwest Truckee Meadows Area Plan Spanish Springs Area Plan Sun Valley Area Plan Tahoe Area Plan Truckee Canyon Area Plan Verdi Area Plan Warm Springs Area Plan **Volume Three** Volume Three of the Master Plan includes the following Specific Plans, Joint Plans, and Community Plans. □ Specific Plans Warm Springs Specific Plan □ Joint Plans Reno-Stead Corridor Joint Plan □ Community Plans

> Incline Village Tourist Community Plan Ponderosa Ranch Community Plan

North Stateline Community Plan

Incline Village Commercial Community Plan

September 9, 2010 Page 2