PLUMAS SIERRA RURAL ELECTRIC COOPERATIVE

FORT SAGE TRANSMISSION LINE

Washoe County
Planning Commission
September 5, 2023







WHO IS PSREC?

- Member-owned electric distribution utility
- Founded in 1937
- Provides service to +/- 8,000 members in
 Washoe, Plumas, Lassen, and Sierra counties
- Consumer-owned and not-for-profit

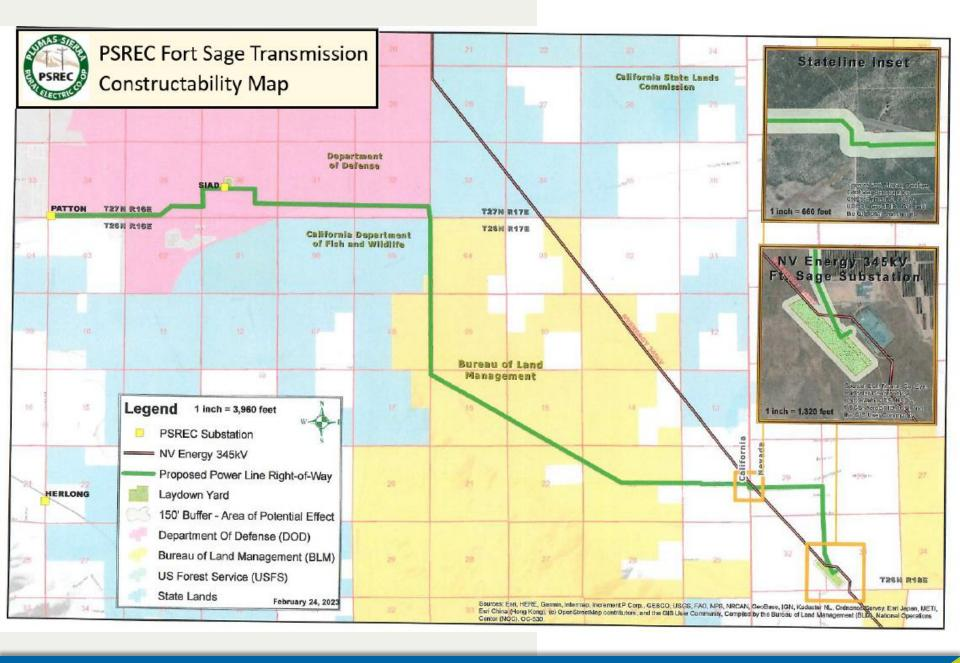


LOCATION

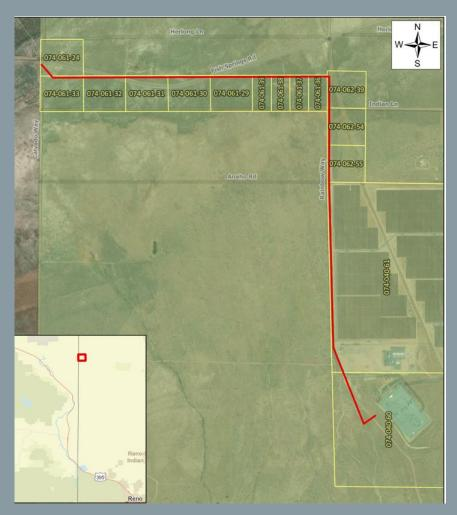
Along Rainbow Way north of the existing NV Energy Fort Sage Substation, then continuing west between Indian Lane and Herlong Lane to the California State line.



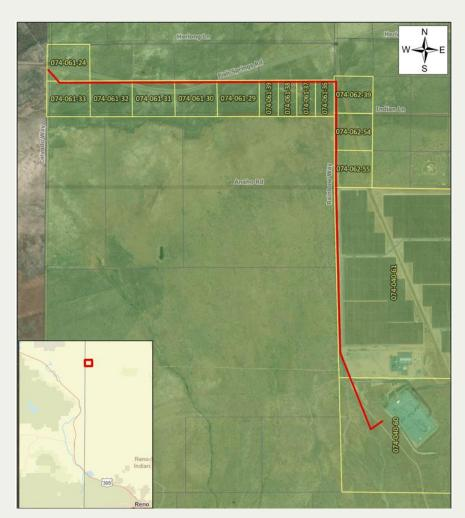
Parcels



LAND USE DESIGNATIONS



Master Plan: Rural



Zoning: General Rural





APPLICATION



SPECIAL USE PERMIT

For "Utility Service" use in the Rural zoning designation







Extension of a 69 kV transmission line through Washoe County

Existing easements

+/- 35 poles

Waive landscaping requirements

Vary the maximum height from 35 ft. to 65 ft.

No major grading review

No off-street parking needed

Project of Regional Significance



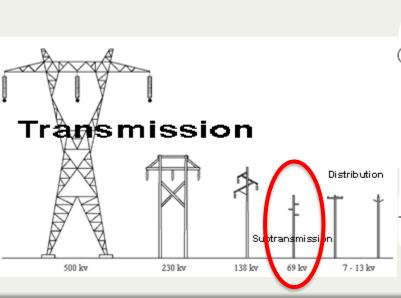


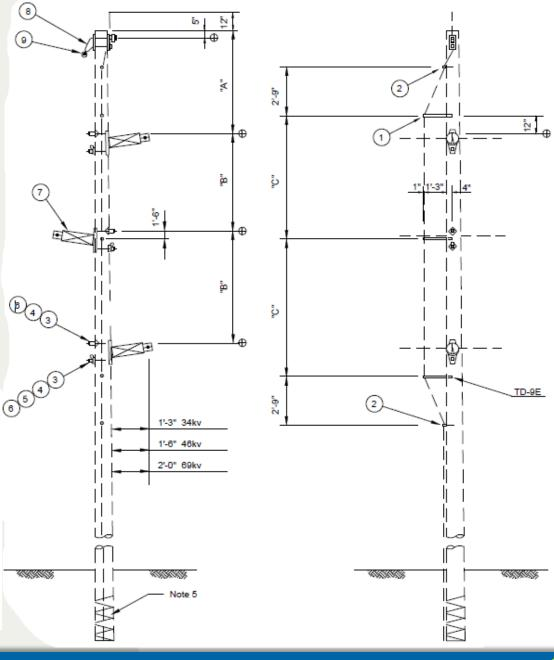
Approximate Location of Transmission Line





PROJECT





Increase reliability of service to +/- 450 homes of Red Rock (Washoe County).

HIGHLIGHTS

Increase reliability of service from wildfire issues.

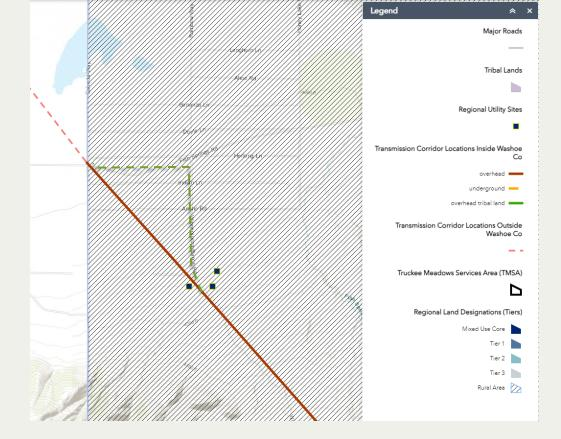
Assist the Sierra Army Depot achieve compliance with the 2018 National Defense Authorization Act.

Increase reliability of service to the Federal Correctional Institute (Herlong) and High Desert State Prison (Susanville).

Working with Bureau of Land Management (BLM), Department of Defense (DoD), and Department of Justice (DoJ) as Cooperating Agencies for the CA portion of the project.

TMRPA

- Conformance review for a transmission line that carries 60 kV or more
- Amendment to the TMRPA Regional Utility Corridor Map



- Existing corridor is an NV Energy easement
- Pole location through existing corridor could impact archaeological site
- TMRPA's initial review: no potential conformance issues



Q&A



