

Envision Washoe County Background

Overall Process

Background

 The Master Plan, the Development Code and their related programs are used to manage expected growth to ensure access to housing, transportation, employment, public services, and recreation in a manner that is consistent with the community's values regarding natural resources and social equity.

What is the Master Plan?

 Establishes a community vision and then guides and shapes that vision with goals, policies and actions that guide the location of development.

Why Update?

 The last comprehensive master plan update occurred between 2003 and 2010. The plan that arose from that effort has reached the end of its anticipated timeframe of 10 to 20 years.

Significant Changes

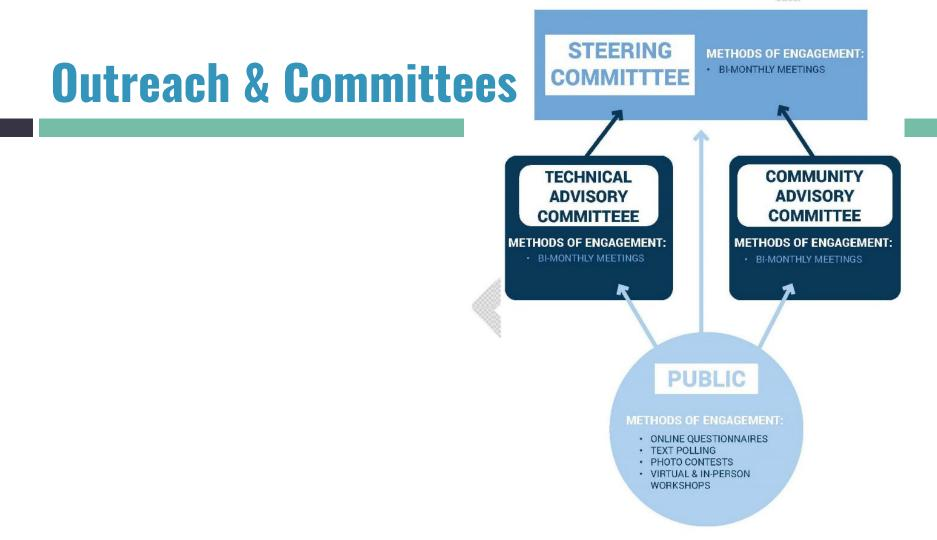
- New Regional Plan
- Changing Population
- Build Out
- Truckee River Operating Agreement
- Truckee Meadows Water Authority

- Annexation
- New Information Technologies
- Climate Change
- Role of Land Use Planning

• Public Health

Guiding Principles

- The update is *Efficient*.
- The update is *Clear.*
- The update is *Accessible*.
- The update is *Supported*.



Committees

Steering

• Vahid Behmaram, Water Rights Consultant


- Eric Brown, Manager
- Cori Burke, Chief Deputy Assessor
- Eric Crump, Operations Division
- Amy Cummings, RTC
- $_{\circ}$ Daniel Doenges, RTC
- Kelly Echeverria, Emergency Management
- Commissioner Vaughn Hartung
- Elizabeth Jourdin, Assistant to the County Manager
- Steve McBride, Human Services Agency
- o Chris Melton, Sun Valley Public Works
- Jeremy Smith, Truckee Meadows RPA
- Jeff Scott, Washoe County Libraries
- Dale Way, Truckee Meadows Fire Protection District

Technical Advisory

- Vahid Behmaram
- Sarah Chvilicek
- Angela Fuss
- $_{\circ}$ Chad Giesinger
- Sophia Kirschenman
- Chris Melton
- Roger Pelham
- Mike Railey
- Aaron Smith
- Dave Snelgrove
- Paulo Vandenburg
- Timber Weiss

Community Advisory

- Teresa Aquila
- $_{\circ}$ James Barnes
- Tom Burkhart
- \circ Bob C.
- Marc Chapelle
- 。 Kevin Cook
- 。 Robert Dunbar
- Marge Frandsen
- 。 Carmen Ortiz
- 。 Seth Schrenzel
- Patrick Shea
- 。 Ken Theiss
- 。 Karen Valitski



Process and Schedule

Overall Process

Overall Process Timeline

NOV	DEC	JAN	FEB	MAR	APR	MAY-AUG
Finalize Outreach Plan & Website Documents for Public Release	Launch 1st Public Questionnair e and Document Notification TAC/CAC Meetings Update to	Vision Events and Updates to Document from Outreach Site Tour Public Events/Update to BCC		Preparation for Opportunities Outreach Events including Area Plan- Specific Events	Opportunities Outreach Events including Area Plan- Specific Events Public Events/Update to PC/BCC TAC/CA Meeting	



To-Date Materials Overview

Plan Audit • Existing Conditions • Vision • Questions/Enhancements

Plan Audit

- Compares the existing Master Plan to the TMRP
- Identifies State Statutes to be addressed
- Pulls in best practices
- Looks at all elements and each Area Plan



ELEMENTS

GOALS

POLICIES

PROGRAMS

36

6

93

275

Existing Conditions

- Purpose and Introduction
- 2. Organization
 - A. Relationship to the TMRP
- 3. Elements:
 - A. Population Growth
 - Housing ٠
 - B. Regional Form & Coordination
 - C. Natural Resources & Open Space
 - D. Public Facilities & Services
 - Transportation, Water, Sewer, Broadband

NATURAL RESOURCES & OPEN SPACE

0.06% State of Nevada

► 0.02% Bureau of Reclamation

COORDINATION OF LAND

Like the rest of the State of Nevada Washne County is largely composed of federally owned land with approximately 80% of the unincorporated County being federally managed (Map 5). The langest federal land manager in 98ishoe County is the Bureau of Land Management (BLM), which manages 65% of the land in the unincorporated County, The next two largest federal land managers are the Bunsu of Indian Afairs (BIA) and the US Hish and Wildlife Service (USEW), which manage 70% and 46% of the land in the unincomposited County respectively. This land convership poses an opportunity for the County to continue to work concernizely with local state, and federal agencies to manage the County effectively. Periodically concepts for the disposal of certain

federal lands are considered. These are usually referred to as a Federal Lands Bill, or Washoe Lands Bill. These ideas are gaining momentum and it is not unexpected that in the future, lands that meet criteria in a Lands Bill will be sold. Some of these lands could potentially be used for future development. Washoe County will continue to monitor these concepts and to actively take part in the development of potential lancuage for future Lands Bills. Future updates to the Regional Plan may well need to consider the best way In incornerate federal lands into the restfolio of developable lands.

Courty Boundary	Trisel Lends
THMA Service Area	Federally Managed Lands
Laire	Barona of Land Managome
Ralizad	Barriaa af Rocamation
Highnay	Esh and Millife Service
- Nejor Road	Forest Service
Incorporated	Nevocie Statu
Rano	
Sparks	
City Of Rano Sphere Of Srift.	erka
1////, City Of Sperie Sphere Of an	fuorea

WASHOE COUNTY MASTER PLAN UPDATE // EXISTING CONDITIONS





NATURAL RESOURCES & OPEN SPACE

Washoe County is subject to wildfires, earthquakes, floods, avalanches, and landslides as well as extreme winter and summer weather events. Each of these natural hazards has both an immediate and long-term impact on development, however, flouds and wildfire pose the most frequent threats to the community.

Catastrophic floods are part of the history of the region and have played a significant role in shaping current. development practices. Significant efforts have been made to mitigate the impact of these floods on the community, including implementation of development standards and the creation of the Truckee River Rood Management Authority. More recently, as in other western areas, wildfire has become a more consistent threat with large portions of the County affected by fires between 2011 and 2020 (Map 6). The areas along the southwestern edge of Pyramid Lake and east of Sparks were most affected by fire, but areas further north were also affected. The Truckee Meadows has been increasingly impacted by smoke from local and distant wildfires, causing increasing air guality and health issues throughout the region. Washoe Counthas adopted WUI development codes intended to help lessen the potential for these fires to impact the developed area. However, as the threat continues, Washoe County will have an opportunity to establish new best management practices in response. Fire response in Washoe County is currently solit between three fire

departments (FDs) and two fire protection districts (FPDs) with a combined total of 47 stations and departments.

SHOE COUNTY FPD AND FD
North Lake Tahoe FPD
Reno FD
Sparks FD
Truckee Meadows FPD
Washoe Rural FD

safe quarding the region's natural resources.

Washine County currently implements development standards that address each of the natural hazards residents may face. However, as certain threats change in response to local or global conditions, Washoe County will have the opportunity explore and create new practices to best protect the community. In the long term, site and building standards must align to best practices for climate change mitigation, including the State of Nevada's Climate Action Plan. When a best practice solution requires an area wide or regional effort Washoe County will need to seek opportunities to be productively encaded in those efforts.

These resources are vulnerable to the impacts of climate change. Nevada's Climate Action Plan identifies the ways in which Nevada's climate is changing. In the future, there is a strong likelihood that the community will experience hotter temperatures, more extreme droughts

a reduction in snow pack, and more frequent extreme floods and wildlines. The Climate Action Plan also outlines climate solutions, including greenhouse cas 7 Firen 2611-2020 reduction targets and innovative methods for building community resilience. These solutions often on hand-Infeat in-hand with recreation goals and job opportunities. As the population increases over the next twenty years and the impacts of climate change intensify, Washoe County will need to balance the demand to provide continuing opportunities for access to outdoor recreation with the MAP 5, 2011-2020 FIRES AND FIRE



WASHOE COUNTY MASTER PLAN UPDATE // EXISTING CONDITIONS

Existing Conditions

2040 Heradi

REGIONAL FORM & COORDINATION

POPULATION

In come obscalability data certains to the set of populating appendix with in Vets too Cumy will in be main study, so not the notice of gravity and and a study of the set of the populating appendix of the set of the populating appendix of the set of the populating appendix of the set of the set of the populating appendix of the set of the

TABLE 1. POTENTIAL POPULATION INCREASE BY JURISDICTION

	Average Dwelling Unit Growth Share (%)	2019 NV Governor's Certilied Estimate	Minimum Population Increase (-5%) 2020 to 2040	Naximum Population Increase (+5%) 2020 to 2049	Minimum 2040 Population Estimute **	Maximum 2040 Population Estimate **
City of Reno	50,1	255,170	50,823	60,047	330,406	319,532
City of Sparks	24	102,543	17,525	25,745	121,031	131,355
Unincorporated Washoe County	15.5	112,088	10,064	18,278	123,310	132,534

** Substite the solution provide connect of 1947 people from the 2015 General's Conflict activate of 403,001 people to the 2020 start value of the Connector Forenation 470746 distinct house on the sensing starts of dealling and greats by people for.

1943 Server 2019 (528) 1950 S

It is analyze population in zonase can be apply attributed to mixplants. Based as data chained for the LS Constant of Societar Constant Constant Mixed Construct Network (Societa) and Networks Mixed Construct Network (Societa) and Networks Mixed Construct Network (Societa) and Networks Mixed Constructions and Networks (Societa) and Networks (

The Consense Fercard relizes to 20% decretely controls control Fence and Provide Provi

WASHOE COUNTY MASTER PLAN UPDATE // EXISTING CONDITIONS



PUBLIC FACILITIES & SERVICES

TRANSPORTATION

Weblied Carary generoses segretarioted y traffice sound ordine their sounds (46M) and rocks to the 3 with succes highest 45M) architect are Caro Confect form of the 100 keV and the 100 keV architect are the stratus of caracy 64 sex 18 protocols or in to generation of the caracy 64 sex 18 protocols or in the generation of the 100 keV architect are strategies and the stratus of the strategies are strategies and the strategies of the strategies and the strategies are papelies are strategies and the strategies of the strategies are strategies are strategies of the strategies are strategies are strategies are strategies are strategies of the strategies are strategies are strategies of the strategies of the strategies are strategies are strategies of the strategies of the strategies are strategies are strategies of the strategies of the strategies are strategies are strategies of the strategies of the strategies are strategies are strategies of the strategies of the strategies are strategies are strategies of the strategies of the strategies are strategies of the strategies of the strategies of the strategies are strategies are strategies of the strategies of the strategies are strategies are strategies of the strategies of the strategies are strategies of the strategies of the strategies of the strategies are strategies of the strategies of the strategies of the strategies are strategies of the strategies of the strategies of the strategies are strategies of the strategies of the strategies of the strategies are strategies of the strategies of the strategies of the strategies of the strategies are strategies of the strategies of the

Loshing at the staffs counts on major work in Walvess County 2006 does when Highware traffic counts on Han US 200, 4500 and 58 (60, 2006 dots shown the Highest fair factors and 580, 5900, 15 (55, and 58 (66) This includes and count is encount and factor and 58 and a decrease in fairling on S16 (50). The Stational Interpretation Countrilistion (FIC) of Walvess

County gives a way only in the hone the test forms of the County by earch of the processing for exceeding of the processing providing public liters is variculated as the regional models provided. Provide a structure and conserve the structure of the structure test of the endowed as the test and the structure to not the endowed as the structure endowed as the test of the structure endowed as the structure test of the structure endowed as the provided endowed by the structure endowed as the provided endowed by the structure test. The structure count endowed by the structure test of the structure endowed by the structure test of the structure endowed by the structure test of the structure endowed by the structure structure as the structure endowed by the structure as the structure of the structure endowed by the structure structure as the structure endowed by the structure as the structure as the structure endowed by the structure as the structure as the structure endowed by the structure as the structure as the structure endowed by the structure test of the structure endowed by the structur

and pedetrain table ourrently cells in Washee County The FCC Boyle and Pedetrain Matter Han pooling publices policies and actions of mayoring the Society and pedetrain interstances within Washee County. The FIGURE 6. RTC BUS BOUTES MAP

Protects in the esticing tests within "Redone Domy's as boated with friend on the Service in the nearly recess in areas listers a the apportunity a provide greater bits and production and the service in the service receives the initial calify to second those one rections to other parts either and the initial calify the second second

WASHOE COUNTY MASTER PLAN UPDATE // EXISTING CONDITIONS

WATER

Washes County's purvey or voter is the Teckes Vasious Ware valuability (TMRR), a not-bar part), community-acount heatrr utility memere for a revenmenter voter of a rectors race up at existe of clair for million. Spink, and Vasione County, as well as an applicited Oliterin Million Vary Countilies. IMWA heads are delivers areity one or 42000 relations in the Turken backware Rights.

TWAS has a device start apply, with a risk of articles and pourchease essuances have an electroned in tables where approver means indexes, at a new securics. The finale Back operating apprevent is implemented to Eq. provides address and approver the approximate binding by the security of the security of the security of the security of the back is noticing be produced on while it flowly also tables approved the security of the security of the security of the security of the back is noticing be produced on while it flowly also tables are part of the Fish back is noticing be produced on while it flowly also tables are part of the Fish back is noticing be produced on which are back and apply be insigned and apply are the security of the produced on apply and the security above the security of the anomaly apply and the security above and approximate value and the security above tables and produced and an effective and when controls have not apply related and apply and the security of a dward product and the security above and apply attractive above controls.



2000-2020 TMWA

Consumer Base

DEMAND PREDICTIONS Source, 73594 Bidge Deciliber Plan

FIGURE 7. 2000-2020 WATER DEMAND AND 2040

In editions to providing users: TMM area have the contrast-variate λ_{0} to barbor the weight of the users in model and contraster to λ_{0} shares the series 2006, seen through TMMS to and enter these loss grows to argumentate 5208, however, 4508, 5509 as contrast and 250, series weight and 250, series weight and 250, series weight the contrast and the magnetization of the CMM and t

Lecend

THUR Section from

MAP 6. THWA SERVICE AREA WATER AND SEWER

SERVICE BOUNDARY

Reco

Spaths

Will Che C I Taula Spin

Chy C' Iana Selan Ca

WASHOE COUNTY MASTER PLAN UPDATE // EXISTING CONDITIONS

P. 4

WASHOE COUNTY MASTER PLAN UPDATE # EXISTING CONDITIONS

Vision

WHAT IS ENVISION WASHOE?

Washoe County has begun the Washoe County Master Plan Update, which will guide future growth and development within the County over the next ten to twenty years.

The Master Plan is used to determine the most desirable location of each type of development. The plan has policies and maps designated to define development suitability and conserve natural resources.

PRELIMINARY COMMUNITY VISION

"Washoe County is a place of diverse and resilient opportunities to build a quality life in a safe and engaging community offering unparalleled access to Washoe County's natural landscape, its arts, culture, and history, and its rich network of community services."

WHY THIS PLANNING EFFORT?

The completion of the 2019 Truckee Meadows Regional Plan and significant changes to the County's economic and demographic landscape make it necessary to update the Plan. The current Master Plan can be viewed at: https://www.washoecounty.gov/csd/planning_and_development/master_ plan.php



NEXT STEPS

Visit the project website www.envisionwashoe2040.com and follow the County's social media to receive project updates and learn about involvement opportunities.

Hearing from you is vital to this planning process to ensure the policies and programs in the Plan Update are shaped by your and for you.

ENVISION

ANASI-

2040

PRELIMINARY ISSUES & OPPORTUNITIES

- ...distilled from early conversations with stakeholders:
- » Preserve and enhance access to open space, recreation, and natural resources.
- » Expand and emphasize economic, recreational, and cultural opportunities.
- » Promote pride in self-sufficiency and a rooted history in the region.
- » Address housing affordability.
- » Incorporate resiliency into county-wide decision making (climate, market, etc.).
- Increase access to public transportation, quality education, and mental health services.

Vision

"Washoe County is a place of diverse and resilient opportunities to build a quality life in a safe and engaging community offering unparalleled access to Washoe County's natural landscape, its arts and culture, and its rich network of community services."



Next Steps

Public Launch and Meeting Notification • Next Steering Committee Meeting

Outreach Plan

. . .

PHASE 2 ENGAGEMENT

VISIONING & VALUES

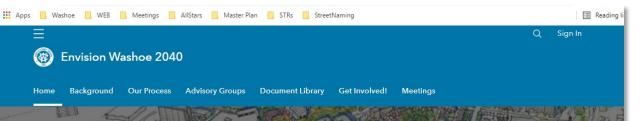






www.EnvisionWashoe2040.org

- Background
- Process
- Advisory Groups
 - Steering Committee
- Document Library
 - Stakeholder
 Interview Summary
 - o Plan Audit
 - Existing Conditions
- Get Involved!
 - D Questionnaire
- Meetings



WELCOME TO ENVISION WASHOE 2040

In response to the opportunities and challenges facing our region, Washoe County is re-envisioning the County's approach to growth. Envision Washoe 2040 is a community driven process aimed at updating the County's Master Plan and Development Code to focus on the goals, policies, codes, and programs needed for our diverse and dynamic community to thrive in the next ten to twenty years.

Announcements and Updates

Washoe County to Establish Information Hubs for the EnvisonWashoe2040 Project at Key Locations

Beginning the week of December 6th, EnvisionWashoe2040 Information Hubs will be popping up in County libraries, community centers, parks and other public locations. Information Hubs contain useful project