

Planning Commission Staff Report

Meeting Date: September 7, 2021

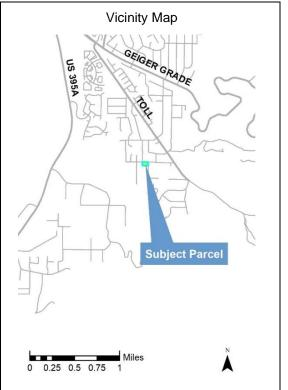
Agenda Item: 9B

ABANDONMENT CASE NUMBER:		WAB21-0006 (Liles Abandonment)		
BRIEF SUMMARY OF REQUEST:		Partial abandonment of west-side access easement from 33 ft. to 20 ft.		
STAFF PLANNER:	Planner's Name: Phone Number: E-mail:	Katy Stark, Planner Trainee 775.328.3618 <u>krstark@washoecounty.us</u>		

CASE DESCRIPTION

For hearing, discussion, and possible action to approve the abandonment of 13 feet of an existing 33-foot access easement on the western property line of APN 017-200-21. If the applicant's request is granted, the length of the easement to be abandoned is 205 feet, and the total area of the abandonment is 2,665 square feet.

Applicant:	Danelle Liles
Property Owner:	Kelly and Danelle Liles
Location:	15755 Secret Pass Rd.,
APN:	Reno, NV 89521 017-200-21
Parcel Size:	1.574 acres
Master Plan:	Suburban Residential (SR)
Regulatory Zone:	Medium Density Suburban (MDS)
Area Plan:	Southeast Truckee Meadows
Development Code:	Authorized in Article 806, Vacations and Abandonments of Streets and Easements
Commission District:	2 – Commissioner Lucey



STAFF RECOMMENDATION

APPROVE

PARTIAL APPROVAL WITH CONDITIONS

DENY

POSSIBLE MOTION

I move that, after giving reasoned consideration to the information contained in the staff report and information received during the public hearing, the Washoe County Planning Commission partially approve, with the conditions included as Exhibit A to this matter, Abandonment Case Number WAB21-0006 for Danelle Liles to include the abandonment of 8 feet of a 33-foot public access easement, having made all three findings in accordance with Washoe County Code Section 110.806.20.

(Motion with Findings on Page 7)

Staff Report Contents

Abandonment Definition	3
Site Plan	4
Project Evaluation	4
Southeast Truckee Meadows Area Plan	6
Reviewing Agencies	6
Recommendation	7
Motion	7
Appeal Process	7

Exhibits Contents

Conditions of Approval	Exhibit A
Agency Comments	Exhibit B
Public Notice	Exhibit C
Project Application	Exhibit D
Updated Site Plan 6-30-21	Exhibit E

Abandonment Definition

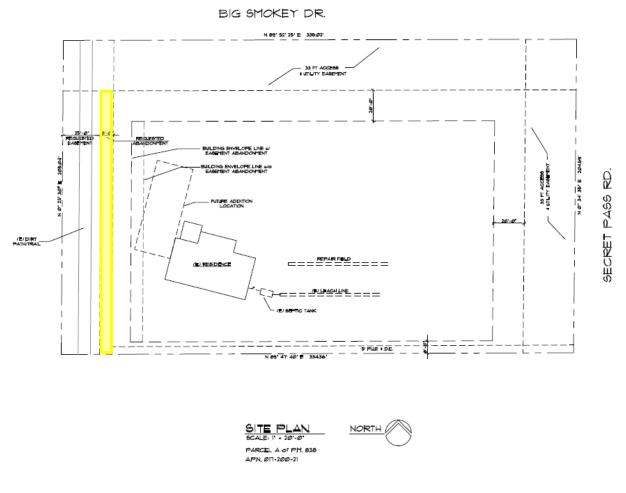
The purpose of an abandonment is to allow for the vacation or abandonment of easements or streets. If the Planning Commission grants an approval of the abandonment, that approval is subject to conditions of approval. Conditions of approval are requirements that need to be completed prior to the recordation of the <u>Resolution and Order of Abandonment</u>.

The <u>Resolution and Order of Abandonment</u> is the legal record, prepared by the Engineering and Capital Projects Division which is recorded to complete the abandonment process. The Engineering and Capital Projects Division completes a technical review of the legal description, exhibit maps and any new easements, submitted by the applicant's surveyor, that are required by the conditions of approval. When the Engineering and Capital Projects Division is satisfied that all conditions of approval have been met, then the Engineering and Capital Projects Division will record the <u>Resolution and Order of Abandonment</u> with the County Recorder. The abandonment is complete upon the recordation of the <u>Resolution and Order of Abandonment</u> with the County Recorder.

The conditions of approval for Abandonment Case Number WAB21-0006 are attached to this staff report and will be included with the Action Order if granted approval.

- All conditions of approval are required to be completed before the abandonment can be recorded and finalized.
- The abandonment will be effective after the approval of a <u>Resolution and Order of</u> <u>Abandonment</u> by the Engineering and Capital Projects Division and after the recordation of the <u>Resolution and Order of Abandonment</u> by the County Recorder.

The subject property has a regulatory zone of Medium Density Suburban (MDS). The front and rear setbacks are 20 feet, and the side yard setbacks are 8 feet. The subject parcel has an existing home, and the intent of the abandonment is to allow for an addition to the existing home.



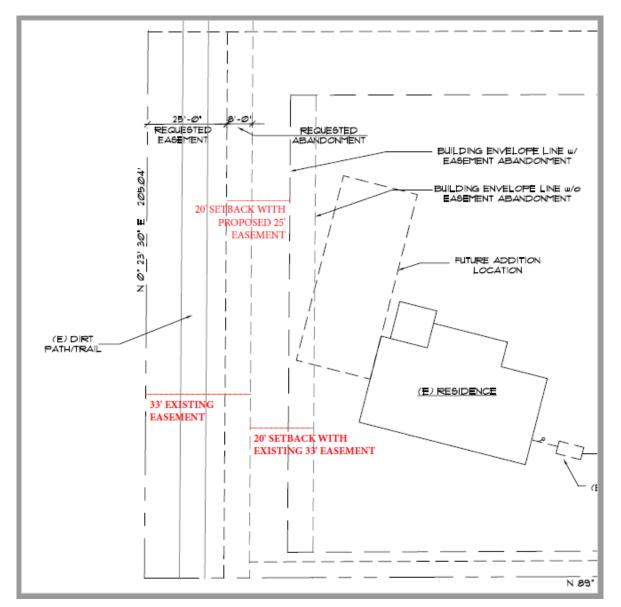
<u>Site Plan</u>

Project Evaluation

The owner of 15755 Secret Pass Road (APN:017-200-21) submitted an application requesting the partial abandonment of the existing 33-foot access and public utility easement along the west side of their property. The original request was to abandon 13 feet; however, Washoe County Engineering and Capital Projects (Engineering) submitted a condition requiring the preservation of a 25-foot-wide access easement along the west boundary of the property. This would result in vacating 8 feet of the existing 33-foot access easement on the western property line, rather than the 13 feet requested. Per Engineering's conditions, the abandonment would only apply to the access easement portion, of which 8 feet of access easement would be abandoned. The full 33-foot public utility easement would remain. The public utility easement portion will not impact the setbacks further. With the preservation of a 25-foot access easement, the length of the access easement to be abandoned is 205 feet, and the total area is 1,640 square feet.

The intent of the partial abandonment is to allow for the construction of a 24-foot-wide addition to the current home. The parcel's regulatory zone is Medium Density Suburban (MDS), and the setbacks are 20 feet in the front and rear and 8 feet on the sides. Per Washoe County Code Section 110.406.05, the applicant will be required to meet the minimum front yard setback from the edge of the easement closest to the proposed structure. This setback measurement from the edge of the easement is required when an access easement traverses a portion of a property and

has a total width of more than twenty (20) feet. With the existing 33-foot easement, the applicant's proposed home addition would extend approximately 5.5 feet into the setback. A 25-foot access easement would allow the applicant to build their addition without encroaching into the setback.



The residence on the property was constructed in 1987. The access and public utility easements are located on the western property line. The existing easement was established in 1979 with the recordation of Parcel Map Number 838. The applicant indicated there are no restrictive covenants, recorded conditions, or deed restrictions (CC&Rs) that apply to the site of the abandonment request. No changes will be made to the current access for surrounding property owners. Staff is recommending approval of the abandonment.

It should be noted that there is language within the abandonment application which represents a "quitclaim" by the County of whatever interest that it may hold in the easements included in the application. This does not affect any other property owner's ownership interests in these easements. The applicant's abandonment request only pertains to the County's interest in 8 feet of the 33-foot-wide access easement. The language can be found below:

IMPORTANT NOTICE REGARDING ABANDONMENTS:

To the extent that Washoe County does not own the easements in question, it cannot abandon them. Therefore, an abandonment request is in effect a "quitclaim" by the County of whatever interest it might have in the easements in favor of the owners who applied for the abandonment. For example, if the abandonment is approved by Washoe County and recorded, it will likely affect the allowable building envelope on the property, to the benefit of the applicant. However, even if the abandonment is approved, it should not be construed as an assertion by the County of ownership over the easements in question. To the extent other property owners nearby or other entities might have any ownership interests in these easements, an approved abandonment by the County does not affect those interests and the property owners associated with this abandonment are responsible for utilizing whatever legal mechanisms are necessary to address those interests on their own.

Southeast Truckee Meadows Area Plan

The subject parcel is located within the Southeast Truckee Meadows Area Plan. There were no relevant Area Plan policies regarding abandonments.

Reviewing Agencies

The following agencies/individuals received a copy of the project application for review and evaluation.

Agency	Sent to Review	Responded	Provided Conditions	Contact
Nevada Dept of Transportation	\boxtimes	\boxtimes		Alex Wolfson, P.E., PTOE / awolfson@dot.nv.gov
Nevada Div. of Wildlife	\boxtimes			
Washoe County Building & Safety	\boxtimes			
Washoe County Parks & Open Spaces	\boxtimes	\boxtimes		Sophia Kirschenman / skirschenman@washoecounty.us
Washoe County Engineering	\boxtimes	\boxtimes		Walter West, P.E. / <u>wwest@washoecounty.us</u>
Washoe County Sherriff	\boxtimes			
WCHD – Environment Health	\boxtimes	\boxtimes		David Kelly / DAKelly@washoecounty.us
WCHD- EMS	\boxtimes	\boxtimes		Jackie Lawson / jlawson@washoecounty.us
Truckee Meadows Fire Protection District	\boxtimes	\boxtimes		Brittany Lemon / <u>blemon@tmfpd.us</u>
RTC Washoe	\boxtimes			
Washoe-Storey Conservation District	\boxtimes	\boxtimes		Jim Shaffer & Bret Tyler / <u>shafferjam51@gmail.com</u> & <u>brettyler2@gmail.com</u>
AT&T	\boxtimes			
NV Energy	\boxtimes			

All conditions required by the contacted agencies can be found in Exhibit A, Conditions of Approval.

Staff Comment on Required Findings

WCC Section 110.806.20 requires that all of the following findings be made to the satisfaction of the Washoe County Planning Commission before granting approval of the abandonment request. Staff has completed an analysis of the application and has determined that the proposal is in compliance with the required findings as follows:

1. Master Plan. The abandonment or vacation is consistent with the policies, action programs, standards and maps of the Master Plan and the Southeast Truckee Meadows Area Plan.

<u>Staff Comments</u>: The proposed project does not affect any policies, action programs, standards, or maps of either the Master Plan or the Southeast Truckee Meadows Area Plan.

2. No Detriment. The abandonment or vacation does not result in a material injury to the public.

<u>Staff Comments</u>: The proposal of a partial abandonment does not result in material injury to the public. A 25-foot existing access easement and 33-foot public utility easement will remain.

3. Existing Easements. Existing public utility easements in the area to be abandoned or vacated can be reasonably relocated to provide similar or enhanced service.

<u>Staff Comments</u>: Abandoning this section of the access easement does not deprive any other properties of access or public utility easements. A 25-foot existing access easement and 33-foot public utility easement will remain.

Recommendation

After a thorough analysis and review, Abandonment Case Number WAB21-0006 is being recommended for approval with conditions. Staff offers the following motion for the Commission's consideration.

<u>Motion</u>

I move that, after giving reasoned consideration to the information contained in the staff report and information received during the public hearing, the Washoe County Planning Commission partially approve, with the conditions included as Exhibit A to this matter, Abandonment Case Number WAB21-0006 for Danelle Liles to include the abandonment of 8 feet of a 33-foot public access easement, having made all three findings in accordance with Washoe County Code Section 110.806.20:

- 1. <u>Master Plan</u>. The abandonment or vacation is consistent with the policies, action programs, standards and maps of the Master Plan and the Southeast Truckee Meadows; and
- 2. <u>No Detriment</u>. The abandonment or vacation does not result in a material injury to the public; and
- 3. <u>Existing Easements</u>. Existing public utility easements in the area to be abandoned or vacated can be reasonably relocated to provide similar or enhanced service.

Appeal Process

Planning Commission action will be effective 10 calendar days after the written decision is filed with the Secretary to the Planning Commission and mailed to the applicant(s), unless the action

is appealed to the Washoe County Board of County Commissioners, in which case the outcome of the appeal shall be determined by the Washoe County Board of County Commissioners. Any appeal must be filed in writing with the Planning and Building Division within 10 calendar days from the date the written decision is filed with the Secretary to the Planning Commission and mailed to the applicant(s).

- Applicant: Danelle Liles 15755 Secret Pass Rd. Reno, NV 89521 <u>danelleliles@aol.com</u>
- Property Owner: Kelly and Danelle Liles 15755 Secret Pass Rd. Reno, NV 89521 <u>danelleliles@aol.com</u>



Conditions of Approval

Abandonment Case Number WAB21-0006

The project approved under Abandonment Case Number WAB21-0006 shall be carried out in accordance with the conditions of approval granted by the Washoe County Planning Commission on September 7, 2021. Conditions of approval are requirements placed on a permit or development by each reviewing agency. These conditions of approval may require submittal of documents, applications, fees, inspections, amendments to plans, and more. These conditions do not relieve the applicant of the obligation to obtain any other approvals and licenses from relevant authorities required under any other act or to abide by all other generally applicable Codes, and neither these conditions nor the approval by the County of this project/use override or negate any other applicable restrictions on uses or development on the property. Furthermore, to the extent that Washoe County does not own the easements in question, it cannot abandon them. Therefore, this request is in effect a "quitclaim" by the County of whatever interest it might have in the easements in favor of the owners who applied for the abandonment. Nothing in this abandonment should be construed as an assertion by the County of ownership over the easements in question. To the extent other property owners nearby or other entities might have any ownership interests in these easements, this abandonment does not affect those interests and the property owners associated with this abandonment are responsible for utilizing whatever legal mechanisms are necessary to address those interests on their own.

<u>Unless otherwise specified</u>, all conditions related to the approval of this Abandonment shall be met prior to recordation of the <u>Resolution and Order of Abandonment</u>. Prior to recordation of the <u>Resolution and Order of Abandonment</u>, each agency shall determine when compliance of their specific conditions is met by the applicant as set forth in the Conditions of Approval. All agreements, easements, or other documentation required by these conditions shall have a copy filed with the County Engineer and the Community Services Department – Planning and Building Division.

Compliance with the conditions of approval related to this abandonment is the responsibility of the applicant, his/her successor in interest, and all owners, assignees, and occupants of the property and their successors in interest. All conditions of approval must be met prior to the Engineering and Capital Projects Division recording the required <u>Resolution and Order of Abandonment</u>.

For the purpose of conditions imposed by Washoe County, "may" is permissive and "shall" or "must" is mandatory.

- All conditions of approval are required to be completed before the Abandonment can be recorded and finalized.
- The abandonment will be effective after the approval of a <u>Resolution and Order of</u> <u>Abandonment</u> by the Engineering and Capital Projects and after the recordation of the <u>Resolution and Order of Abandonment</u> by the County Recorder.

FOLLOWING ARE CONDITIONS OF APPROVAL REQUIRED BY THE REVIEWING AGENCIES. EACH CONDITION MUST BE MET TO THE SATISFACTION OF THE ISSUING AGENCY.

Washoe County Planning and Building Division

1. The following conditions are requirements of CSD – Planning and Building Division, which shall be responsible for determining compliance with these conditions.

Contact Name – Katy Stark, Planner Trainee, 775.328.3618, krstark@washoecounty.us

- a. The applicant shall attach a copy of the action order approving this project to all permits and applications (including building permits) applied for as part of this abandonment.
- b. The applicant shall demonstrate substantial conformance to the plans approved as part of this abandonment action. The County Engineer shall determine compliance with this condition.
- c. Prior to the recordation of the <u>Resolution and Order of Abandonment</u>, the applicant shall submit to the County Engineer for review and approval a description prepared by a registered professional of the offer of dedication to be abandoned and replacement private access.
- d. The applicant shall comply with all conditions necessary to affect the <u>Resolution and</u> <u>Order of Abandonment</u> within two (2) years from the date of the action by the Washoe County Planning Commission or this conditional abandonment will be null and void.
- e. This Abandonment will be effective upon recordation of the <u>Resolution and Order of</u> <u>Abandonment</u> by the County Recorder.

Washoe County Engineering and Capital Projects

2. The following conditions are requirements of Engineering and Capital Projects, which shall be responsible for determining compliance with these conditions.

Contact Name – Walter West, P.E., 775.328.2310, wwest@washoecounty.us

- a. Prior to recordation of the Order of Abandonment, the applicant shall submit legal descriptions and exhibit maps for the areas of abandonment, any new easements and any easement reservations that are required, to the Engineering and Capital Projects Division for review and approval. Legal descriptions and exhibit maps shall be prepared by a Nevada professional land surveyor.
- b. Retention or relocation of all public utility easements is required to the satisfaction of and at no expense to Washoe County or the existing public utilities that originally accepted and approved said easements, as well as any other public utilities now in existence that currently utilize said easements. Said relocations shall be evidenced by the recordation of properly executed documents reflecting the grant of new easements (if required) to said public utilities and the relinquishment by said public utilities of their former easements.
- c. The applicant shall comply with conditions necessary to effect the Resolution and Order of Abandonment within two (2) years from the date of the action by the Planning Commission or this conditional abandonment will be null and void.
- A 25-foot-wide access easement along the west boundary of the property APN 017-200-21, shall be preserved. The approved abandonment for this said easement is for 8 feet (from 33 feet to 25 feet).
- e. This Abandonment approval is for access easement only. Any drainage or utility easement rights are hereby expressly reserved.

*** End of Conditions ***



WASHOE COUNTY COMMUNITY SERVICES DEPARTMENT Engineering and Capital Projects 1001 EAST 9TH STREET RENO, NEVADA 89512 PHONE (775) 328-3600 FAX (775) 328.3699

- Date: June 25, 2021
- To: Katy Stark, Planner, Planning and Building Division
- From: Walter West, P.E., Engineering and Capitol Projects Division
- Re: Abandonment Case WAB21-0006 Liles Abandonment APN 017-200-21

GENERAL PROJECT DISCUSSION

Washoe County Engineering and Capital Project staff has reviewed the above referenced application. The application is for the abandonment of roadway and public utility easement along the west boundary of the subject parcel. The Engineering and Capital Projects Division recommends approval with the following comments and conditions of approval which supplement applicable County Code and are based upon our review of the application prepared by the applicant. The County Engineer shall determine compliance with all the following conditions of approval.

For questions related to sections below, please see the contact name provided.

GENERAL CONDITIONS

Contact Information: Walter West, P.E. (775) 328-2310

- 1. Prior to recordation of the Order of Abandonment, the applicant shall submit legal descriptions and exhibit maps for the areas of abandonment, any new easements and any easement reservations that are required, to the Engineering and Capital Projects Division for review and approval. Legal descriptions and exhibit maps shall be prepared by a Nevada professional land surveyor.
- 2. Retention or relocation of all public utility easements is required to the satisfaction of and at no expense to Washoe County or the existing public utilities that originally accepted and approved said easements, as well as any other public utilities now in existence that currently utilize said easements. Said relocations shall be evidenced by the recordation of properly executed documents reflecting the grant of new easements (if required) to said public utilities and the relinquishment by said public utilities of their former easements.
- 3. The applicant shall comply with conditions necessary to effect the Resolution and Order of Abandonment within two (2) years from the date of the action by the Planning Commission or this conditional abandonment will be null and void.

WWW WASHOFCOUNTY US





WAB21-0006 EXHIBIT B Subject:Liles Abandonment – WAB21-0006Date:June 25, 2021Page:2

- A 25-foot-wide access easement along the west boundary of the property APN 017-200-21, shall be preserved. The approved abandonment for this said easement is for 8 feet (from 33 feet to 25 feet).
- 5. This Abandonment approval is for access easement only. Any drainage or utility easement rights are hereby expressly reserved.

DRAINAGE (COUNTY CODE 110.416, 110.420, and 110.421)

Contact Information: Leo Vesely, P.E. (775) 328-2313

There are no Drainage related comments.

TRAFFIC AND ROADWAY (COUNTY CODE 110.436)

Contact Information: Mitchell Fink (775) 328-2050

There are no Traffic related comments.

UTILITIES (County Code 422 & Sewer Ordinance)

Contact Information: Tim Simpson, P.E. (775) 954-4648

There are no utility related conditions of approval.



June 23, 2021

Washoe County Community Services Planning and Development Division PO Box 11130 Reno, NV 89520-0027

RE: Liles Abandonment; 017-200-21 Abandonment; WAB21-0006

Dear Washoe County Staff:

The following conditions are requirements of the Washoe County Health District, Environmental Health Division (EHS), which shall be responsible for determining compliance with these conditions.

a) EHS has no issues with the abandonment as proposed.

If you have any questions or would like clarification regarding the foregoing, please contact David Kelly regarding all EHS comments.

Sincerely,

David Kelly EHS Supervisor Environmental Health Services Washoe County Health District



From:	Lawson, Jacqueline
То:	Stark, Katherine
Cc:	Hunter, Julie D.
Subject:	FW: June Agency Review Memo 1
Date:	Wednesday, June 16, 2021 8:59:42 AM
Attachments:	image001.png image002.png image003.png image004.png image005.png Agency Review Memo I.pdf

Good Morning,

The EMS Oversight Program has reviewed Abandonment Case Number WAB21-006 (Liles) and does not currently have any questions, comments or concerns regarding this request.

Please let me know if you have any questions.

Thank you,

Jackie Lawson

Office Support Specialist | Division of Epidemiology & Public Health Preparedness | <u>Washoe County Health District</u> <u>jlawson@washoecounty.us</u> | O: (775) 326-6051 | F: (775) 785-4185 | 1001 E. Ninth St., Bldg B, Reno, NV 89512



From: Kerfoot, Lacey <LKerfoot@washoecounty.us>
Sent: Monday, June 14, 2021 11:27 AM
To: Program, EMS <EMSProgram@washoecounty.us>; English, James <JEnglish@washoecounty.us>;
Rubio, Wesley S <WRubio@washoecounty.us>; Kelly, David A <DAKelly@washoecounty.us>
Cc: EHS Plan Review <EHSPlanReview@washoecounty.us>; Emerson, Kathy
<KEmerson@washoecounty.us>
Subject: June Agency Review Memo 1

Good morning,

Please find the attached Agency Review Memo with cases received in June by Washoe County Community Services Department, Planning and Building Division. The item descriptions and links to the applications are provided in the memo.

EMS: You've been asked to review the applications for Items 1 and 2.

Environmental Health: You've been asked to review the application for Item 2.

Please remember to send any agency review responses/comments directly to the Planner for the case, rather than replying to me.

Regards,



Lacey Kerfoot Office Support Specialist | Community Services Department LKerfoot@washoecounty.us | Office: 775-328-3606| Fax: 775-328-6133 1001 E. 9th Street, Reno, NV 89512

From:	Wolfson, Alexander
To:	Stark, Katherine
Cc:	D2 Traffic DL
Subject:	RE: June Agency Review Memo 1
Date:	Thursday, June 17, 2021 2:37:40 PM
Attachments:	image001.png image002.png image003.png image004.png image005.png

[NOTICE: This message originated outside of Washoe County -- DO NOT CLICK on links or open attachments unless you are sure the content is safe.]

Hi Katy,

Upon review of WAB21-0006, NDOT has no comments or concerns at this time.

Thank you for the opportunity to review.

Alex Wolfson, P.E., PTOE Traffic Engineer – District 2 Nevada Department of Transportation m 775.301.8150 | o 775.834.8365 e awolfson@dot.nv.gov | w dot.nv.gov

From: Kerfoot, Lacey <LKerfoot@washoecounty.us>
Sent: Monday, June 14, 2021 11:26 AM
To: D2 Traffic DL <D2Traffic@dot.nv.gov>
Cc: Wolfson, Alexander <AWolfson@dot.nv.gov>; Emerson, Kathy <KEmerson@washoecounty.us>
Subject: June Agency Review Memo 1

Good morning,

Please find the attached Agency Review Memo with cases received in June by Washoe County Community Services Department, Planning and Building Division.

You've been asked to review the application for Item 2. The item description and link to the application are provided in the memo.

Please remember to send any agency review responses/comments directly to the Planner for the case, rather than replying to me.

Regards,

Lacey Kerfoot



Office Support Specialist | Community Services Department LKerfoot@washoecounty.us | Office: 775-328-3606| Fax: 775-328-6133 1001 E. 9th Street, Reno, NV 89512

Visit us first online: <u>www.washoecounty.us/csd</u> For Planning call (775) 328-3600, Email: <u>Planning@washoecounty.us</u>

From:	Kirschenman, Sophia
To:	Stark, Katherine
Subject:	Parks Comments Re: WAB21-0006
Date:	Friday, June 25, 2021 9:02:50 AM
Attachments:	Outlook-kkmdpacd.png
	Outlook-c1gvaot3.png
	Outlook-fms5rb4a.png
	Outlook-y33umkgh.png
	Outlook-vnfistdi.png

Hi Katy,

I've reviewed Abandonment Case Number WAB21-0006 (Liles) on behalf of Washoe County Regional Parks and Open Space and have no comments or conditions.

All the best,



Sophia Kirschenman Park Planner | Community Services Department 775.328.3623 | 1001 E. 9th Street, Reno, NV 89512

Please consider the environment before printing this e-mail.

Lemon, Brittany
Stark, Katherine
<u>Way, Dale; Lee, Brett</u>
WAB21-0006 (Liles)
Tuesday, June 15, 2021 11:46:43 AM
image002.png

Katy,

We have no specific comments on this request beyond adopted codes and amendments.

Thank you.

Brittany Lemon

Fire Prevention Specialist II | Truckee Meadows Fire & Rescue <u>blemon@tmfpd.us</u> | Office: 775.326.6079 | Cell: 775.379.0584 3663 Barron Way, Reno, NV 89511



"Committed to excellence, service, and the protection of life and property in our community"



Washoe-Storey Conservation District

Bret Tyler Chairmen Jim Shaffer Treasurer Cathy Canfield Storey app Jean Herman Washce app

1365 Corpotate Blvd. RenoNV 89502 775 857-8500 ext. 131 nevadaconservation.com

June 28, 2021

Washoe County Community Services Department

C/O Julee Olander, Planner

1001 E Ninth Street, Bldg A

Reno, NV 89512

Re: WAB21-0006 Liles

Dear Julee,

In reviewing the reduction of an easement from 33 feet to 20 feet, the Conservation District has no comments.

Thank you for providing us the opportunity to review the project that may have impacts on our natural resources.

Sincerely,

Shaffer-Tyler

Public Notice

WAB21-0006 (Liles Abandonment)



15 parcels

Washoe County Development Application

Your entire application is a public record. If you have a concern about releasing personal information, please contact Planning and Building staff at 775.328.6100.

Project Information	S	taff Assigned Case No.:		
Project Name: Liles Property Easement Abandonment				
Decomption		west side easement, from 3 APN 017-200-21.	33 ft to 20 ft, for	
Project Address: 15755 Secret	Pass Rd, Reno NV 89	521		
Project Area (acres or square fe	eet): 1.574			
Project Location (with point of r	eference to major cross	streets AND area locator):		
Parcel located west	on corner of S	Secret Pass Rd & Big	Smokey Dr.	
Assessor's Parcel No.(s):	Parcel Acreage:	Assessor's Parcel No.(s):	Parcel Acreage:	
017-200-21	1.574			
Indicate any previous Wash Case No.(s).	oe County approval	s associated with this applicat	ion:	
Applicant In	formation (attach	additional sheets if necess	ary)	
Property Owner:		Professional Consultant:		
Name: Kelly & Danelle Liles		Name:		
Address: 15755 Secret Pass Rd		Address:		
Reno, NV Zip: 89521		Zip:		
Phone: 775-721-6505 Fax:		Phone:	Fax:	
Email: danelleliles@aol.com		Email:		
Cell: 775-721-6505 Other:		Cell: Other:		
Contact Person: Danelle Liles		Contact Person:		
Applicant/Developer:		Other Persons to be Contacted:		
Name: Danelle Liles		Name:		
Address: 15755 Secret Pass R	d	Address:		
Reno, NV	Zip: 89521		Zip:	
Phone: 775-721-6505	Fax:	Phone:	Fax:	
Email: danelleliles@aol.com		Email:		
Cell: 775-721-6505	Other:	Cell:	Other:	
Contact Person: Danelle Liles		Contact Person:		
	For Office	Use Only		
Date Received:	Initial:	Planning Area:		
County Commission District:		Master Plan Designation(s):		
CAB(s):		Regulatory Zoning(s):		

Property Owner Affidavit

Applicant Name:

The receipt of this application at the time of submittal does not guarantee the application complies with all requirements of the Washoe County Development Code, the Washoe County Master Plan or the applicable area plan, the applicable regulatory zoning, or that the application is deemed complete and will be processed.

STATE OF NEVADA

COUNTY OF WASHOE

(please print name)

being duly sworn, depose and say that I am the owner* of the property or properties involved in this application as listed below and that the foregoing statements and answers herein contained and the information herewith submitted are in all respects complete, true, and correct to the best of my knowledge and belief. I understand that no assurance or guarantee can be given by members of Planning and Building.

(A separate Affidavit must be provided by each property owner named in the title report.)

Assessor Parcel Number(s): 017-200-21

	Printed Name Kelly Liles
	Signed Helly A
	\mathcal{T}
	Address15755 Secret Pass Rd
	Reno, NV 89521
Subscribed and sworn to before me this 28th day of May.	(Notary Stamp)
Notary Public in and for said county and state	ERIC GARCIA Notary Public State of Névada Appt. No. 18-3837-2
My commission expires: <u>Jy 23, 2022</u>	My Appt. Expires July 23, 2022
*Owner refers to the following: (Please mark appr	ropriate box.)
🖾 Owner	
Corporate Officer/Partner (Provide copy of the copy	f record document indicating authority to sign.)

- Dever of Attorney (Provide copy of Power of Attorney.)
- Owner Agent (Provide notarized letter from property owner giving legal authority to agent.)
- Derived Property Agent (Provide copy of record document indicating authority to sign.)
- Letter from Government Agency with Stewardship

Property Owner Affidavit

Applicant Name:

The receipt of this application at the time of submittal does not guarantee the application complies with all requirements of the Washoe County Development Code, the Washoe County Master Plan or the applicable area plan, the applicable regulatory zoning, or that the application is deemed complete and will be processed.

STATE OF NEVADA COUNTY OF WASHOE grelle Liles

please print name)

being duly sworn, depose and say that I am the owner* of the property or properties involved in this application as listed below and that the foregoing statements and answers herein contained and the information herewith submitted are in all respects complete, true, and correct to the best of my knowledge and belief. I understand that no assurance or guarantee can be given by members of Planning and Building.

(A separate Affidavit must be provided by each property owner named in the title report.)

Assessor Parcel Number(s): 017-200-21

Printed Name Dandle LiLes 15755 Secret Pass Rd Address Reno, NV 89521 Subscribed and sworn to before me this (Notary Stamp) 29th day of 1cy 1021 ERIC GARCIA Notary Public State of Nevada Notary Public in and for said county and state Appt. No. 18-3837-2 My commission expires: 5-1723, 2022 My Appt. Expires July 23, 2022 *Owner refers to the following: (Please mark appropriate box.)

🛛 Owner

- Corporate Officer/Partner (Provide copy of record document indicating authority to sign.)
- Dever of Attorney (Provide copy of Power of Attorney.)
- Owner Agent (Provide notarized letter from property owner giving legal authority to agent.)
- Property Agent (Provide copy of record document indicating authority to sign.)
- Letter from Government Agency with Stewardship

Washoe County Treasurer P.O. Box 30039, Reno, NV 89520-3039 ph: (775) 328-2510 fax: (775) 328-2500 Email; tax@washoecounty.us

Washoe County Treasurer Tammi Davis

						Disclaimer
	Back to Account	t Detail Cha	inge of Address	Print	this Page	<u>ALERTS:</u> If your real
Collection	Cart					property taxes are delinguent, the search
ItemsTotalCollection Cart0\$0.00					results displayed may not reflect the correct amount owing. Please contact our office	
Pay Online	8					for the current amount due.
No paymo	ent due for this a	ccount.				 For your convenience, online payment is available on this site.
Washoe C	ounty Parcel In	formation				E-check payments are accepted without a fee
Parcel ID Status				Last Update	However, a service	
01720021			Active		5/19/2021 1:40:32 AM	fee does apply for online credit card
Current Or LILES, KELI	wner: _Y & DANELLE		SITUS: 15755 SECRET	PASS RD		payments. See Payment Information for details
15755 SEC RENO, NV 8	RET PASS RD 39521					
Taxing Dis	strict		Geo CD:			Pay By Check
4000						Please make checks payable to: WASHOE COUNTY TREASURER
		tax year for du	e dates and fur	ther detai	ls)	Mailing Address: P.O. Box 30039 Reno. NV 89520-3039
Tax Bill (C	lick on desired			Interest	Balance Due	Overnight Address:
Tax Bill (C	Click on desired	Total Paid	Penalty/Fees			1001 E. Ninth St., Ste D140
		Total Pald \$1,787.41	Penalty/Fees \$0.00	\$0.00	\$0.00	Reno, NV 89512-2845
Tax Year	Net Tax		and the second	\$0.00 \$0.00	\$0.00 \$0.00	
Tax Year 2020	Net Tax \$1,787.41	\$1,787.41	\$0.00			
Tax Year 2020 2019	Net Tax \$1,787.41 \$1,735.29	\$1,787.41 \$1,735.29	\$0.00 \$0.00	\$0.00	\$0.00	

\$0.00

Total

Special Assessment District

> Installment Date Information

Assessment Information

Abandonment Application Supplemental Information

(All required information may be separately attached)

1. What and where is the abandonment that is being requested?



2. On which map or document (please include with application) is the easement or right-of-way first referenced?

Parcel Map No. 838 dated 1978

3. What is the proposed use for the vacated area?

24 ft wide addition to current home.

4. What replacement easements are proposed for any to be abandoned?

20 ft easement for access and utility.

5. What factors exist or will be employed to prevent the proposed abandonment from resulting in significant damage or discrimination to other property in the vicinity?

20 ft easement will remain for access & utility. No changes will be made to current access.

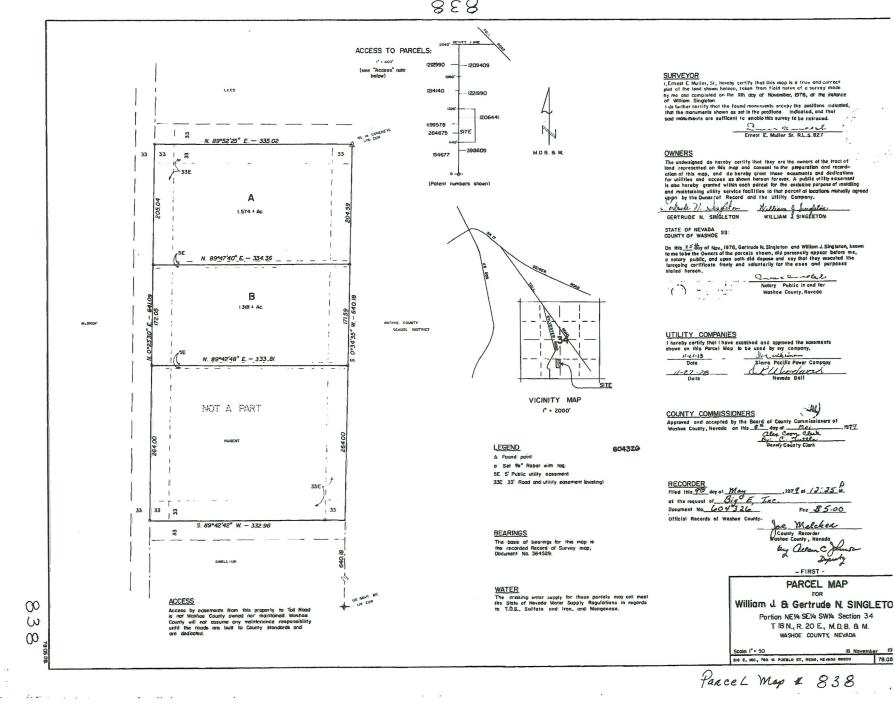
- 6. Are there any restrictive covenants, recorded conditions, or deed restrictions (CC&Rs) that apply to the area subject to the abandonment request? (If so, please attach a copy.)
 - * Yes * No X

IMPORTANT

NOTICE REGARDING ABANDONMENTS:

To the extent that Washoe County does not own the easements in question, it cannot abandon them. Therefore, an abandonment request is in effect a "quitclaim" by the County of whatever interest it might have in the easements in favor of the owners who applied for the abandonment. For example, if the abandonment is approved by Washoe County and recorded, it will likely affect the allowable building envelope on the property, to the benefit of the applicant. However, even if the abandonment is approved, it should not be construed as an assertion by the County of ownership over the easements in question. To the extent other property owners nearby or other entities might have any ownership interests in these easements, an approved abandonment by the County does not affect those interests and the property owners associated with this abandonment are responsible for utilizing whatever legal mechanisms are necessary to address those interests on their own.

December 2018

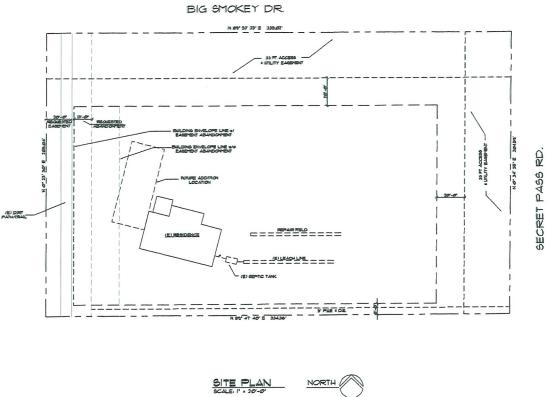


WAB21-0006 **EXHIBIT D**

19

. 1





PARCEL A of PM. 838 APN. 017-200-21


100 100

brill, B-18-2401 468 H3, F-2005 FIPARET LOLARA B-186 GEORET ULABUDE COM



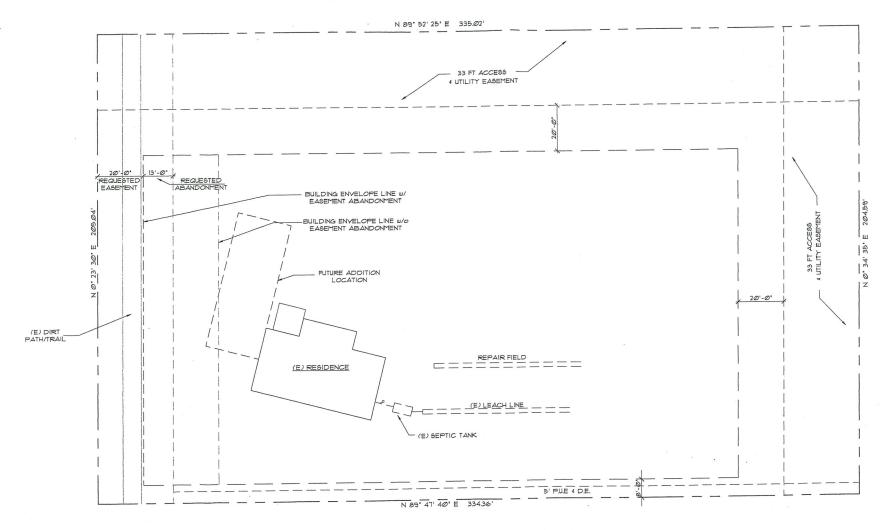


APN



Source: Esri, Maxar, GeoEye, Earthstar Geographics, CNES/Airbus DS, USDA, USGS, AeroGRID, IGN, and the GIS User Community

This information for illustrative puroposes only. Not be used for boundary resolution or location and not intended to be used for measurement Washoecounty used for measurement Washoecounty used for Washoe County Technology Services - Regional Services Division, 1001 E. 9th St, Building C-200, Reno, NV 89512 www.washoecounty.use(15/75) 3252345 EXHIBIT D



BIG SMOKEY DR.

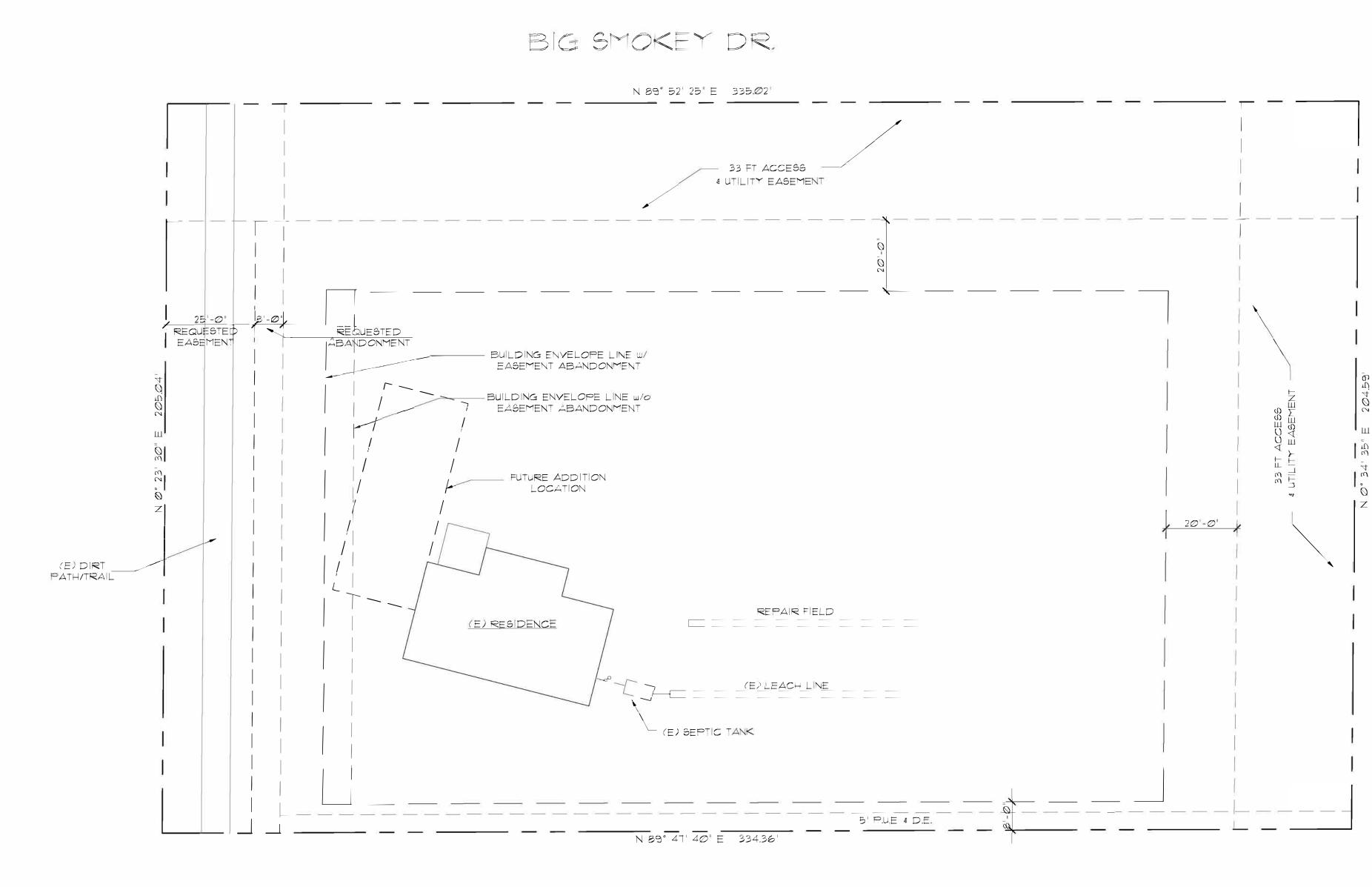
SITE PLAN SCALE: |" = 20'-0"

NORTH

PARCEL A of P.M. 838 A.P.N. 017-200-21



PASS SECRET



SCALE: 1" = 20'-0"

PARCEL A of P.M. 838 A.P.N. Ø17-200-21



WAB21-0006 EXHIBIT E



DATE: 6-30-2021 DOB NOI: 21-XXX PROJECT LOCATION: PROJECT LOCATION: BTE PLAN AN EASEMENT ADJUGTMENT FOR DANELLE & KELLY LILEO MASHOE COUNTY, NV. DANELLE & KELLY LILEO			
JOB NO.: 21-XXX PROJECT LOCATION: B755 SECRET PASS RD. WASHOE COUNTY, NV.		DATE: 6-30-2021	
PROJECT LOCATION: IBTB5 SECRET PASS RD. WASHOE COUNTY, NV.		JOB NO.: 21-XXX	I -
	- NUN	PROJECT LCCATION:	AN MAGEMENT ADJUGTMENT FOR
	1 I	15155 SECRET PASS RD.	
		WASHOE COUNTY, NV.	₩

SECRET PASS RD.