

TENTATIVE PARCEL MAP CASE NUMBER: WTPM23-0006 (Ophir Hill)

BRIEF SUMMARY OF REQUEST: Merger of three parcels of land and re-

division into four parcels of land

STAFF PLANNER: Katy Stark, Planner

Phone Number: 775.328.3618 E-mail: krstark@washoecounty.gov

CASE DESCRIPTION

For hearing, discussion, and possible action to approve a tentative parcel map to allow the merger and subsequent re-division of three existing parcels of land into four parcels of land. The existing parcels are 5.29 acres, 2.48 acres and 3.58 acres in size. The resulting parcels will be 2.53 acres, 2.53 acres, 2.97 acres, and 3.26 acres.

Applicant/Owner: Burdick Excavating Co., Inc. Location: 632 Old US 395, Washoe

Valley, NV 89704

APN: 046-032-02, 046-032-04 &

046-032-05

Parcel Size: 5.29 acres, 2.48 acres & 3.58

acres (total: 11.35 acres)

Master Plan: Rural Residential

Regulatory Zone: High Density Rural (HDR)

Area Plan: South Valleys

Development Code: Authorized in Article 606,

Parcel Maps

Commission District: 2 - Commissioner Clark



DENY

STAFF RECOMMENDATION

APPROVE APPROVE WITH CONDITIONS

POSSIBLE MOTION

I move that, after giving reasoned consideration to the information contained within the staff report and the information received during the public meeting, that the Washoe County Parcel Map Review Committee approve Parcel Map Case Number WTPM23-0006 for Burdick Excavating Co., Inc., subject to the conditions of approval included as Exhibit A with the staff report, and make the determination that the following criteria is or will be adequately provided for pursuant to Washoe County Code, Section 110.606.30(e).

(Motion with Findings on Pages 11 and 12)

Staff Report Contents

Parcel Map	3
Site Plan	4
Tentative Parcel Map Evaluation	4
Development Information	5
Ophir Hill Special Use Permit	6
Neighborhood Meeting	7
South Valleys Area Plan Modifiers	7
Area Plan Evaluation	7
Reviewing Agencies	9
Recommendation	11
Motion	11
Appeal Process	12

Exhibits Contents

Conditions of Approval	.Exhibit A
Agency Comments	.Exhibit B
Project Application	Exhibit C
Site Plan – Updated with Remaining Building	Exhibit D
Site Plan – Front Yard Setback	.Exhibit E

Parcel Map

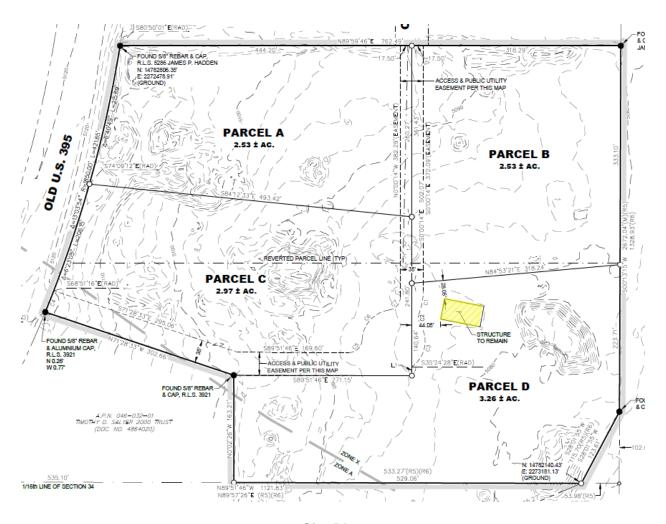
The purpose of a parcel map is to allow for divisions of land into four lots or less, merger and redivision of existing lots, and common-interest communities consisting of four or fewer parcels pursuant to Washoe County Code Chapter 110, Article 606, Parcel Maps. A tentative parcel map must be submitted to the Planning and Building Division for the purpose of review prior to or concurrent with the final parcel map. Every tentative parcel map must be prepared by a professional land surveyor. The parcel map process exists to establish reasonable standards of design and procedures for dividing land in order to further the orderly layout and use of land and ensure proper legal descriptions and monumenting of divided land. Additionally, the process helps to safeguard the public health, safety and general welfare by establishing minimum standards of design and development for any land division platted in the unincorporated area of Washoe County. If the Washoe County Parcel Map Review Committee grants an approval of the tentative parcel map, that approval is subject to conditions of approval. Conditions of approval are requirements that may need to be completed during different stages of the proposed project. Those stages are typically:

- Prior to recordation of a final map.
- Prior to obtaining a final inspection and/or a certificate of occupancy on a structure.
- Prior to the issuance of a business license or other permits/licenses.
- Some conditions of approval are referred to as "operational conditions." These
 conditions must be continually complied with for the life of the project.

Within 22 months from the date of approval of the tentative parcel map, the applicant must file a final parcel map along with any required supporting materials with the Planning and Building Division and the County Engineer showing that all conditions imposed by the Washoe County Parcel Map Review Committee have been met. Approval or conditional approval of a tentative parcel map imposes no obligation on the part of the Director of the Planning and Building Division or the Washoe County Board of County Commissioners to approve the final parcel map or to accept any public dedication shown on the tentative or final parcel map. Failure to submit a complete final parcel map and pay the required fees within 22 months from the date of approval and record the map within the two-year time period shall cease any further action on the map and shall render the tentative parcel map as expired.

The conditions of approval for Tentative Parcel Map Case Number WTPM23-0006 are attached to this staff report and will be included with the action order if approved by the Parcel Map Review Committee.

Staff Report Date: June 22, 2023



Site Plan

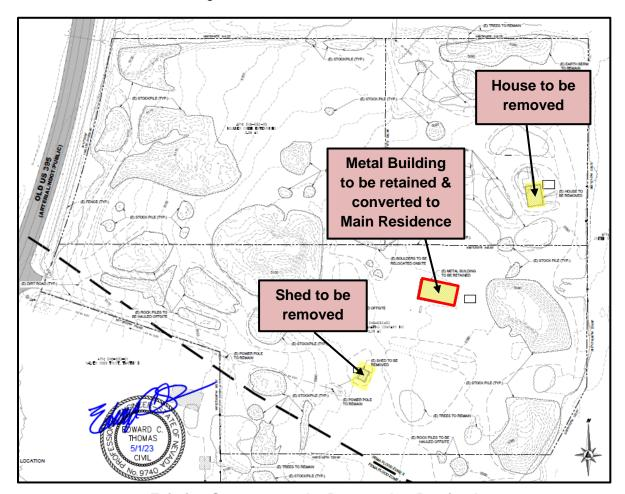
Tentative Parcel Map Evaluation

Requirement	Evaluation
Area Plan	South Valleys
Truckee Meadows Service Area (TMSA)	Outside TMSA
Regulatory Zone	High Density Rural (HDR)
Maximum Lot Potential	4
Number of Lots on Parcel Map	4
Minimum Lot Size Required	2 acres
Minimum Lot Size on Parcel Map	2.53 acres
Minimum Lot Width Required	150 feet
Minimum Lot Width on Parcel Map	163 feet
Development Suitability Map	Most Suitable for Development & Some portions Slopes Greater than 15%
Hydrographic Basin	Washoe Valley Hydrographic Basin

The tentative parcel map meets all minimum requirements for the High Density Rural (HDR) regulatory zone.

The proposed division of land is not a second or subsequent division of a parcel map approved within the last five years.

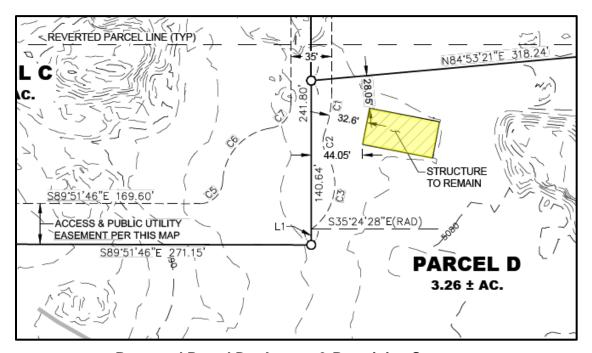
<u>Development Information</u> The subject parcels are developed with a single-family residence and several detached accessory structures. The required setbacks for the High Density Rural (HDR) regulatory zone are 30 feet from the front and rear yard property lines and 15 feet from the side yard property lines. The applicant has indicated that the single-family residence and the shed will be removed. See image below.



Existing Structures to be Removed or Retained

There is a detached accessory structure (metal building in the image above), located on proposed Parcel D, which the applicant would like to retain. Per WCC Section 110.306.15, it is unlawful to construct, erect or locate accessory structures and/or uses on any lot without an existing main structure or principal use as provided for under Article 302, Allowed Uses. In order to retain this accessory structure on proposed Parcel D, the applicant will be required to convert the accessory structure to a main residence prior to recordation of the final map or construct a new residence on proposed Parcel D prior to recordation of the final map. This condition is included in Exhibit A. If the applicant chooses not to convert the accessory structure to a main residence or construct a new residence on the parcel, then the accessory structure must be removed prior to recordation of the final map.

An additional image of proposed Parcel D is shown below. There is a 35-foot access and public utility easement shown on the parcel map. According to the site plan (see page 4), the existing accessory structure is located 44.05 feet from the proposed front yard property line. The front yard building setback for the HDR regulatory zone is 30 feet. However, WCC Section 110.406.05 states: "All required yard setbacks are measured from the property line with the following exceptions: (1) when an access easement traverses a portion of a property and has a total width of more than twenty (20) feet, the required yard setback is measured from the edge of the easement closest to the proposed structure". The 30-foot front yard setback must be measured from the edge of the 35-foot access easement. Prior to recordation of the final parcel map, the applicant will need to provide evidence of this 30-foot minimum setback. This condition of approval is included in Exhibit A. At staff's request, the applicant provided an updated image for illustration, showing a distance of 32.6 feet between the edge of the access easement and the west side of the accessory structure (see image below and Exhibit E). A distance of 32.6 feet meets the HDR setback requirement.



Proposed Parcel D – Access & Remaining Structure

Ophir Hill Special Use Permit

The applicant also submitted a special use permit application (WSUP22-0027) to legalize the grading that took place on site and to legalize the grading required to bring the previous grading of subject site into conformance with code requirements per Article 438 of the Washoe County Development Code. The special use permit includes grading of 22,050 cubic yards of cut, 16,750 cubic yards of fill, and a net result of 5,300 cubic yards remaining, which will be exported off site. The proposal also includes 5,500 cubic yards of export for existing rock piles on site. The rock piles will be hauled to Mound House, Nevada. The proposed special use permit also includes restoration efforts for unpermitted grading on the adjacent Bureau of Land Management (BLM) parcel; the total unpermitted disturbed area to be restored is 0.82 acres.

The applicant has proposed a 2-phase approach to the requested special use permit. Phase 1 includes hauling off the rock stockpiles, excess materials, old equipment, palletized rocks, and any other bulk items necessary for removal within a 4-month time frame. Phase 2 includes grading for building pads, the roadway, installing utilities, paving, and complete restoration of BLM land, with temporary irrigation included for revegetation within a 6-month time frame.

Special Use Permit WSUP22-0027 (Ophir Hill Grading) was heard by the Washoe County Board of Adjustment on July 6, 2023.

Neighborhood Meeting

Neighborhood meetings are not required for a parcel map. However, the subject parcels are currently going through the special use permit for grading. As a result, the applicant held a neighborhood meeting as part of the special use permit process. The applicant provided information to those present at the meeting that the end goal of the special use permit is a parcel map for residential units.

The applicant held a neighborhood meeting on August 8, 2022. The primary concerns were related to roadway safety, house positioning, setbacks, legal access and disruptions to the legal access.

The applicant held a second neighborhood meeting on February 20, 2023. There were two citizens present at the neighborhood meeting. The primary concerns were related to the rock piles and if they would remain on site, trees along old highway 395, and the project timeline.

South Valleys Area Plan Modifiers

The subject parcel is located within the South Valleys Area Plan. The following is the pertinent policy from the Area Plan:

Section 110.210.05 Water Rights Dedication Requirements.

(a) Washoe Valley Hydrographic Basin. Dedication of sufficient certificated water rights from the Washoe Valley Hydrographic Basin, or imported water rights from an adjoining hydrographic basin when a parcel is split by the Washoe Valley Hydrographic Basin, or "will serve" letters when served by a water purveyor, shall be provided for all development in the Washoe Valley Hydrographic Basin, including maps of division into large parcels, parcel maps, and subdivision maps, and new civic, commercial and industrial use types.

The parcels are located in the Washoe Valley Hydrographic Basin. The proposed parcel map was reviewed by Washoe County Water Rights. Water Rights staff provided conditions of approval included in Exhibit A. These conditions of approval require the applicant to provide appropriate water rights and to take the required steps for domestic wells. Nevada Division of Water Resources also reviewed the project application and provided a condition included in Exhibit A.

Area Plan Evaluation

The subject parcel is located within the South Valleys Area Plan and the West Washoe Valley Rural Character Management Area (CMA). The following are the pertinent Policies from the Area Plan:

Relevant Area Plan Policies Reviewed

Policy	Brief Policy Description	Complies	Condition of Approval
SV.14	Prior to final map recordation of tentative mapsin the South Valleys planning area, the Nevada Department of Conservation and Natural Resources and/or the State Historic Preservation Office (SHPO) will be contacted and, if required, an appropriate archaeological investigation/survey will be conducted.		The application was provided to SHPO for review. No response was received from SHPO.
SV.15	.5 As new residential and commercial	Yes	The application was reviewed by

	properties develop in the South Valleys planning area, the Washoe County Department of Regional Parks and Open Space will review development proposals for potential trail connections.		Washoe County Regional Parks and Open Space (Parks). Parks did not provide any conditions related to potential trail connections. The condition provided by Parks is included in Exhibit A.
SV.18.2	Development in the South Valleys area will comply with all local, state and federal standards regarding air quality.	Yes	The application was provided to Washoe County Health District, Air Quality, for review. No response was received.
SV.20.1	Prior to the recordation of final maps for approved tentative mapsor any project impacting 10 or more acres in the South Valleys planning area, the Nevada Department of Wildlife will be contacted and given an opportunity to provide conservation, preservation, or other wildlife and habitat management input to the project.	Yes	Nevada Department of Wildlife (NDOW) reviewed the application. NDOW did not provide any conditions, and NDOW does not require a wildlife mitigation plan for this division of land.
SV.24.4	Washoe County will require all new development in the Washoe Valley hydrographic basin to use certificated rights from that basin in an amount necessary to serve the development unless a new source of water from outside the basin is approved by the appropriate regulatory authorities.	Yes	Washoe County Water Rights and Nevada Division of Water Resources reviewed the application. Their responses are included in Exhibit B, and their conditions are included in Exhibit A. Both entities are requiring appropriate water rights and permits.
SV.24.7	Water rights shall be dedicated to Washoe County for all maps of division into large parcels, parcel maps, and subdivision maps, as well as all new, civic, commercial and industrial uses.	Yes	Washoe County Water Rights and Nevada Division of Water Resources reviewed the application. Their responses are included in Exhibit B, and their conditions are included in Exhibit A. Both entities are requiring appropriate water rights and permits.

Reviewing Agencies

The following agencies/individuals received a copy of the project application for review and evaluation.

	Sent to		Provided	
Agencies	Review	Responded	Conditions	Contact
BLM - NV State Office	Х			
NDOW (Wildlife)	Х	Х		Katie Andrle, kmandrle@ndow.org
NV Water Resources	X	X	X	Steve Shell, sshell@water.nv.gov
Washoe County Building &	Х			
Safety	^			
Washoe County Operations	X	×		Rich Thomsen, Road Supervisor,
Division Director	^	^		rthomsen@washoecounty.gov
Washoe County Parks &	Х	x	X	Faye-Marie Pekar,
Open Space	^	^	^	fpekar@washoecounty.gov
Washoe County Sewer	X			
Washoe County Surveyor	Х			
(PMs Only)	^			
Washoe County Water	X			
Resource Planning	^			
Washoe County Water	X	×	X	Timber Weiss, tweiss@washoecounty.gov
Rights Manager (All Apps)	^	^	^	Timber weiss, tweiss@washoecounty.gov
WCSO Law Enforcement	X			
Washoe County Engineering				Matthew Philumalee,
(Land Development) (All	X	X	X	mphilumalee@washoecounty.gov
Apps)				mpiniumaiee@washoecounty.gov
WCHD Air Quality	X			
	X	×		Sabrina Brasuell,
WCHD EMS	^	^		sbrasuell@washoecounty.gov
WCHD Environmental	X	×	×	Wesley Rubio, wrubio@washoecounty.gov
Health	^	^	^	westey habio, wrabio@wasiioecounty.gov
TMFPD	X	X	X	Dale Way; dway@tmfpd.us
Nevada State Historic	X			
Preservation	^			

All conditions required by the contacted agencies can be found in Exhibit A, Conditions of Approval.

Staff Comment on Required Findings

WCC Section 110.606.30(e) requires that all of the following findings be made to the satisfaction of the Washoe County Parcel Map Review Committee before granting approval of the request. Staff has completed an analysis of the application and has determined that the proposal is in compliance with the required findings as follows.

- 1) General improvement considerations for all parcel maps including, but not limited to:
 - (i) Environmental and health laws and regulations concerning water and air pollution, the disposal of solid waste, facilities to supply water, community or public sewage disposal and, where applicable, individual systems for sewage disposal.

<u>Staff Comment</u>: Compliance with environmental and health laws and regulations concerning water and air pollution, the disposal of solid waste, facilities to supply water, community or public sewage disposal and, where applicable, individual systems for sewage disposal will be ensured, as appropriate, with the recordation of the map and/or upon development on each parcel of land. The application was

reviewed by the appropriate agencies and no recommendation for denial was received. Washoe County Water Rights, Nevada Division of Water Resources, and Washoe County Health District, Environmental Health Division, reviewed the proposed parcel map and provided conditions related to water supply and sewage disposal. These conditions are included in Exhibit A.

(ii) The availability of water which meets applicable health standards and is sufficient for the reasonably foreseeable needs of the parcels of land being created.

<u>Staff Comment</u>. Water will be supplied by individual domestic wells. Washoe County Water Rights, Nevada Division of Water Resources, and Washoe County Health District, Environmental Health Division, reviewed the proposed parcel map and provided conditions related to water rights and water supply. Appropriate ground water rights must be relinquished. These conditions are included in Exhibit A.

(iii) The availability and accessibility of utilities.

<u>Staff Comment</u>: The proposed parcels will receive water from individual domestic wells. Sewage disposal will occur via septic systems on each parcel. Washoe County Water Rights, Nevada Division of Water Resources, and Washoe County Health District, Environmental Health Division, reviewed the proposed parcel map and provided conditions related to water supply and septic systems. These conditions are included in Exhibit A. Power will be provided through NV Energy.

(iv) The availability and accessibility of public services such as schools, police and fire protection, transportation, recreation and parks.

<u>Staff Comment</u>: The proposed parcel map would create one additional lot, which is anticipated to have minimal impacts on local services. There are existing public services such as schools, police and fire protection, transportation, recreation and parks available to the South Valleys Planning Area.

(v) Conformity with the zoning ordinances and master plan.

<u>Staff Comment</u>: The proposed division of land conforms with the applicable provisions of the Washoe County Development Code and Master Plan, as discussed in this staff report, and with the regulatory zoning on the property.

- (vi) General conformity with the governing body's master plan of streets and highways.
 - <u>Staff Comment</u>: The application was reviewed by the appropriate agencies and no recommendation for denial was received. The proposal is in conformance with the area plan and master plans for streets and highways.
- (vii) The effect of the proposed division of land on existing public streets and the need for new streets or highways to serve the parcels of land being created.

<u>Staff Comment</u>: The application was reviewed by the appropriate agencies, including Washoe County Engineering and Washoe County Operations/Roads, and no recommendations for new streets or highways was received.

(viii) Physical characteristics of the land such as floodplain, slope and soil.

<u>Staff Comment</u>: The subject parcel is designated as "Most Suitable" for development, with some portions designated "Slopes Greater than 15%", on the South Valleys Development Suitability map. Washoe County Engineering has provided conditions related to FEMA flood zones in Exhibit A. The applicant has also submitted a special use permit application (WSUP22-0027) for major grading, which is scheduled to be heard by the Washoe County Board of Adjustment on July 6, 2023.

- (ix) The recommendations and comments of those entities reviewing the tentative parcel map pursuant to NRS 278.330 and 278.348, inclusive.
 - <u>Staff Comment</u>: These provisions of statute refer to the preparation of tentative maps. All recommended conditions of approval from the reviewing agencies have been included with the staff report.
- (x) The availability and accessibility of fire protection including, but not limited to, the availability and accessibility of water and services for the prevention and containment of fires including fires in wild lands.
 - <u>Staff Comment</u>: The application was reviewed by the Truckee Meadows Fire Protection District, and no recommendation for denial was received.
- (xi) Community antenna television (CATV) conduit and pull wire.
 - <u>Staff Comment</u>: The application was reviewed by the appropriate agencies, and no recommendation for denial was received. All appropriate easements shall be provided prior to approval of the final map.
- (xii) Recreation and trail easements.
 - <u>Staff Comment</u>: The application was provided to Washoe County Regional Parks and Open Space staff, and no conditions or recommendation for denial was received.

Recommendation

After a thorough analysis and review, Parcel Map Case Number WTPM23-0006 is being recommended for approval with conditions. Staff offers the following motion for the Parcel Map Review Committee's consideration.

Motion

I move that, after giving reasoned consideration to the information contained within the staff report and the information received during the public meeting, that the Washoe County Parcel Map Review Committee approve Parcel Map Case Number WTPM23-0006 for Burdick Excavating Co., Inc., subject to the conditions of approval included as Exhibit A with the staff report, and make the determination that the following criteria is or will be adequately provided for pursuant to Washoe County Code, Section 110.606.30(e):

- 1) General improvement considerations for all parcel maps including, but not limited to:
 - (i) Environmental and health laws and regulations concerning water and air pollution, the disposal of solid waste, facilities to supply water, community or public sewage disposal and, where applicable, individual systems for sewage disposal.
 - (ii) The availability of water which meets applicable health standards and is sufficient for the reasonably foreseeable needs of the parcels of land being created.
 - (iii) The availability and accessibility of utilities.
 - (iv) The availability and accessibility of public services such as schools, police and fire protection, transportation, recreation and parks.
 - (v) Conformity with the zoning ordinances and master plan.
 - (vi) General conformity with the governing body's master plan of streets and highways.
 - (vii) The effect of the proposed division of land on existing public streets and the need for new streets or highways to serve the parcels of land being created.

- (viii) Physical characteristics of the land such as floodplain, slope and soil.
- (ix) The recommendations and comments of those entities reviewing the tentative parcel map pursuant to NRS 278.330 and 278.348, inclusive.
- (x) The availability and accessibility of fire protection including, but not limited to, the availability and accessibility of water and services for the prevention and containment of fires including fires in wild lands.
- (xi) Community antenna television (CATV) conduit and pull wire.
- (xii) Recreation and trail easements.

Appeal Process

Parcel Map Review Committee action will be effective 10 calendar days after the written decision is filed with the Secretary to the Parcel Map Review Committee, unless the action is appealed to the Washoe County Board of County Commissioners, in which case the outcome of the appeal shall be determined by the Board of County Commissioners. Any appeal must be filed in writing within 10 calendar days from the date the written decision is filed with and signed by the Secretary of the Parcel Map Review Committee and mailed to the applicant.

Applicant/Owner: Burdick Excavating Co., Inc., Attn: Linda Burdick

lburdick@burdickexc.com

Consultant: KLS Planning & Design Group, Attn: John Krmpotic

johnk@klsdesigngroup.com

Other: Lumos Engineering, Attn: Ed Thomas

Ethomas@lumosinc.com



Conditions of Approval

Tentative Parcel Map Case Number WTPM23-0006

The tentative parcel map approved under Parcel Map Case Number WTPM23-0006 shall be carried out in accordance with the conditions of approval granted by the Washoe County Parcel Map Review Committee on July 13, 2023. Conditions of approval are requirements placed on a permit or development by each reviewing agency. These conditions of approval may require submittal of documents, applications, fees, inspections, amendments to plans, and more. These conditions do not relieve the applicant of the obligation to obtain any other approvals and licenses from relevant authorities required under any other act or to abide by all other generally applicable codes, and neither these conditions nor the approval by the County of this project/use override or negate any other applicable restrictions on uses or development on the property.

<u>Unless otherwise specified</u>, all conditions related to the approval of this tentative parcel map shall be met or financial assurance must be provided to satisfy the conditions of approval prior to the recordation of a final parcel map. The agency responsible for determining compliance with a specific condition shall determine whether the condition must be fully completed or whether the applicant shall be offered the option of providing financial assurance. All agreements, easements, or other documentation required by these conditions shall have a copy filed with the County Engineer and the Planning and Building Division.

Compliance with the conditions of approval related to this tentative parcel map is the responsibility of the applicant, his/her successor in interest, and all owners, assignees, and occupants of the property and their successors in interest. Failure to comply with any of the conditions imposed in the approval of the tentative parcel map may result in the institution of revocation procedures.

Washoe County reserves the right to review and revise the conditions of approval related to this tentative parcel map should it be determined that a subsequent license or permit issued by Washoe County violates the intent of this approval.

For the purpose of conditions imposed by Washoe County, "may" is permissive and "shall" or "must" is mandatory.

Conditions of approval are usually complied with at different stages of the proposed project. Those stages are typically:

- Prior to recordation of a final map.
- Prior to obtaining a final inspection and/or a certificate of occupancy.
- Prior to the issuance of a business license or other permits/licenses.
- Some "conditions of approval" are referred to as "operational conditions." These conditions must be continually complied with for the life of the project.

The Washoe County Commission oversees many of the reviewing agencies/departments with the exception of the following agencies.

 The DISTRICT BOARD OF HEALTH, through the Washoe County Health District, has jurisdiction over all public health matters in the Health District. Any conditions set by the Health District must be appealed to the District Board of Health. FOLLOWING ARE CONDITIONS OF APPROVAL REQUIRED BY THE REVIEWING AGENCIES. EACH CONDITION MUST BE MET TO THE SATISFACTION OF THE ISSUING AGENCY.

Washoe County Planning and Building Division

1. The following conditions are requirements of the Planning and Building Division, which shall be responsible for determining compliance with these conditions.

Contact Name - Katy Stark, Planner, 775.328.3618, krstark@washoecounty.gov

- a. The applicant shall attach a copy of the action order approving this project to all permits and applications (including building permits) applied for as part of this tentative parcel map.
- b. The applicant shall include a condition response memorandum with the final map submittal. That memorandum shall list each condition of approval, shall provide a narrative describing how each condition has been complied with, and the location of the information showing compliance with each condition within the improvement plan set that has been submitted.
- c. The final map shall be in substantial compliance with all plans and documents submitted as part of this tentative parcel map application, and with any amendments imposed by the Parcel Map Review Committee. All documentation necessary to satisfy the conditions noted below shall accompany the final map when submitted to the County Engineer and the Planning and Building Division.
- d. The applicant shall comply with all the conditions of approval and shall submit a final map for signature by the Director of the Planning and Building Division within 22 months from the date of approval by the Parcel Map Review Committee. Each agency responsible for imposing conditions may determine whether its conditions must be fully completed or whether the applicant shall be offered the option of providing financial assurances as a means of assuring compliance.
- e. The final map shall contain the following jurat:

DIRECTOR OF PLANNING AND BUILDING CERTIFICATE

THE FINAL PARCEL MAP CASE NO. WTPM23-0006 MEETS ALL APPLICABLE STATUTES, ORDINANCES AND CODE PROVISIONS; IS IN SUBSTANTIAL CONFORMANCE WITH THE TENTATIVE MAP AND ITS CONDITIONS, WHICH ARE INCORPORATED HEREIN BY THIS REFERENCE, AND THOSE CONDITIONS HAVE BEEN SATISFIED FOR RECORDATION OF THIS MAP. THE OFFER(S) OF DEDICATION IS (ARE) REJECTED AT THIS TIME, BUT WILL REMAIN OPEN IN ACCORDANCE WITH NEVADA REVISED STATUTES CHAPTER 278.

DAY OF
ING AND
CE WITH

- f. The applicant shall provide verification to the Planning and Building Division that all conditions from the Truckee Meadows Fire Protection District have been satisfied.
- g. The approval for this tentative parcel map does not include improvements for driveways to building pads. Grading for access to building pads, if they exceed the criteria stated in the previous condition, shall require a special use permit.
- h. Prior to recordation of the final map, the metal building/accessory structure located on Parcel D must be legally converted (with issued certificate of occupancy) to a main residence or a new residence must be constructed (with issued certificate of occupancy) or the accessory structure must be removed. All other structures/residences must be removed prior to recordation of the final map.
- i. The distance between the edge of the access easement and the west side of the structure on Parcel D must be a minimum of 30 feet. Prior to recordation of the final map, evidence of this 30-foot minimum setback must be provided.

Washoe County Engineering and Capital Projects

2. The following conditions are requirements of the Engineering and Capital Projects, which shall be responsible for determining compliance with these conditions.

Contact Name – Matthew Philumalee, PLS, 775.328.2315, mphilumalee@washoecounty.gov

- a. Comply with the conditions of the Washoe County technical check for this map.
- b. An NDOT driveway permit is required.
- c. Add the FEMA floodplains to the map.
- d. Add the following note to the map: Any structures within a FEMA flood zone must comply with the Washoe County Development Code Article 416.
- e. Add the following note to the final map; "For each parcel created by this final map, access and drainage improvements meeting the requirements of Washoe County Development Code are required with said improvements to be included within an approved residential building permit."
- f. All boundary corners must be set.
- g. Add a Security Interest Holder's Certificate to the map if applicable.
- h. Add the following note to the map; "All properties, regardless if they are located within or outside of a FEMA designated flood zone, may be subject to flooding. The property owner is required to maintain all drainage easements and natural drainages and not perform or allow unpermitted and unapproved modifications to the property that may have detrimental impacts to surrounding properties."
- Any Final Parcel Map associated with this Tentative Parcel Map shall not be approved or recorded until substation completion of the work associated with WSUP22-0027 (Ophir Hill Grading) is complete to the satisfaction of the County Engineer.

Washoe County Health District, Environmental Health Division

3. The following conditions are requirements of the Washoe County Health District, Environmental Health Division, which shall be responsible for determining compliance with these conditions.

Contact Name – Wesley Rubio, MPH, REHS, EHS Supervisor, 775.328.2434, wrubio@washoecounty.gov

- a. Prior to approval, the septic system for the existing house (046-032-04) must be located and identified to ensure compliance with the DBOH Regulations Governing Sewage, Wastewater, and Sanitation.
 - i. Or the existing house must be removed, and the septic system abandoned under permit prior to any final approval.
- b. Identify all water wells on the proposed map, and the water source for the existing house. All wells and the type of usage must be identified on a map.
- c. Each proposed parcel will require a Test Trench to be completed and inspected by the Health District prior to any final approval.
- d. To obtain final approval and signature on the Final Map by the Health District the following must be provided:
 - i. Paper or electronic plot plan identifying the location of all wells, test trench locations, and the location of the existing septic system serving the House on current APN (046-032-04).
 - ii. Copies of the test trench inspection and any other documentation from the Health District must be included with the plan submittal for review and signature.

Truckee Meadows Fire Protection District

4. The following condition is a requirement of the Truckee Meadows Fire Protection District, which shall be responsible for determining compliance with this condition.

Contact Name - Dale Way, Deputy Fire Chief - Fire Prevention, 775.326.6000, dway@tmfpd.us

a. This project shall meet and comply with all requirements of currently adopted TMFPD fire codes, ordinances, and standards at the time of construction to include infrastructure for fire apparatus access roads and water supply. https://tmfpd.us/fire-code/

Washoe County Water Rights

5. The following conditions are a requirement of Washoe County Water Rights, which shall be responsible for determining compliance with these conditions.

Contact Name – Timber Weiss, Licensed Engineer, 775.954.4626, tweiss@washoecounty.gov

- a. The subject parcel is not near any municipal, quasi-municipal or private water delivery infrastructure; therefore, resulting parcels will rely on Individual Domestic wells as their source of domestic water supply.
- b. Washoe County code requires that the applicant for a parcel map with parcels served by an individual domestic well, to bring forth an approved and recorded "Affidavit of Relinquishment for Domestic Wells" by the Nevada State Engineer's office. The applicant shall complete the relinquishment process with the State Engineer's office and record the approved form with the County Recorder's office and submit a recorded copy to Washoe County as a pre-requisite to approval of their parcel map.
- c. The Relinquishment form is available at the following site: water.nv.gov/forms/forms20/Waiver_Drilling/4041F Affidavit-Relinquishment for Domestic Wells.pdf
- d. Washoe County retains the authority to impose its own review and reject water rights which do not comply with Washoe County code and area plans. *Therefore, a preview of*

- water rights intended to support the project (prior to relinquishment process) will be helpful for both the applicant and Washoe County staff.
- e. The ground water rights subject to relinquishment MAY NOT be supplemental ground water which supplement primary surface water rights.
- f. The amount of water rights necessary is 2.00 acre-feet of ground water rights per newly created parcel. The original parcel is deemed exempt from the relinquishment process. In the way of an example, if one parcel is subdivided into a total of 4, there are 3 newly created parcels and one existing or remains thereof. The parcel map under WTPM23-0006 will create only 1 newly created parcel which will require the relinquishment of 2.00 acre-feet of ground water rights.
- g. The water rights must be in good standing with the State of Nevada, with current title. The water rights must be from the same hydrographic basin as the lands subject to the parcel map and comply with the appropriate area plan.

Nevada Division of Water Resources

6. The following condition is a requirement of Nevada Division of Water Resources, which shall be responsible for determining compliance with this condition.

Contact Name – Steve Shell, Water Rights Specialist II, 775.684.2836, sshell@water.nv.gov

a. Any water used on the described lands should be provided by an established utility or under permit issued by the State Engineer's Office.

Washoe County Regional Parks and Open Space

7. The following condition is a requirement of Washoe County Regional Parks and Open Space, which shall be responsible for determining compliance with this condition.

Contact Name – Faye-Marie Pekar, Park Planner, 775.328.3623, fpekar@washoecounty.gov

a. In alignment with the Washoe County Open Space and Natural Resource Management Plan, Recreational Resources Goal 6: Minimize resource pressures posed by development near open space areas and Goal 6.3, fire breaks between developed areas and open space should be provided by the applicant to minimize wildland fire danger and minimize other potential urban interface conflicts.

*** End of Conditions ***



June 5, 2023

Washoe County Community Services Planning and Development Division

RE: Ophir Hill Tentative Parcel Map; 046-032-03 & 04

Tentative Parcel Map; WTPM23-0006

Dear Washoe County Staff:

The following conditions are requirements of the Washoe County Health District, Environmental Health Division, which shall be responsible for determining compliance with these conditions.

Contact Name - Wesley Rubio - wrubio@washoecounty.us

- a) Prior to approval, the septic system for the existing house (046-032-04) must be located and identified to ensure compliance with the DBOH Regulations Governing Sewage, Wastewater, and Sanitation.
 - a. Or the existing house must be removed, and the septic system abandoned under permit prior to any final approval.
- b) Identify all water wells on the proposed map, and the water source for the existing house. All wells and the type of usage must be identified on a map.
- c) Each proposed parcel will require a Test Trench to be completed and inspected by the Health District prior to any final approval.
- d) To obtain final approval and signature on the Final Map by the Health District the following must be provided:
 - Paper or electronic plot plan identifying the location of all wells, test trench locations, and the location of the existing septic system serving the House on current APN (046-032-04).
 - b. Copies of the test trench inspection and any other documentation from the Health District must be included with the plan submittal for review and signature.

If you have any questions or would like clarification regarding the foregoing, please contact Wes Rubio, EHS Supervisor at wrubio@washoecounty.us regarding all Health District comments.

Sincerely,

Wesley Rubjo, MPH, REHS

EHS Supervisor Environmental Health

Washoe County Health District



 From:
 Program, EMS

 To:
 Stark, Katherine

 Cc:
 Program, EMS

Subject: FW: May Agency Review Memo I - Tentative Parcel Map Case Number WTPM23-0006 (Ophir Hill)

Date: Friday, May 19, 2023 8:04:59 AM **Attachments:** May Agency Review Memo I.pdf

Hello,

The EMS Program has reviewed the May Agency Review Memo I - Tentative Parcel Map Case Number WTPM23-0006 (Ophir Hill) - and has no concerns or questions at this time based on the information provided.

Thank you,

Sabrina.

Sabrina Brasuell

Pronouns: she/her

EMS Coordinator | Epidemiology and Public Health Preparedness

Washoe County Health District

sbrasuell@washoecounty.gov | Cell: (775) 830-7118 | Office: (775) 326-6043

1001 E. Ninth St., Bldg. B. Reno, NV 89512



Please take our customer satisfaction survey by clicking here



INTEROFFICE MEMORANDUM

PARCEL MAP REVIEW

DATE: June 2, 2023

TO: Katy Stark, Planner - Department of Community Services

FROM: Matthew Philumalee, PLS, Engineering and Capital Projects Division

SUBJECT: Parcel Map for: Ophir Hill

Parcel Map Case No.: WTPM23-0006

APN: 046-032-02, 04 & 05 Review Date: 5/17/2023

The Engineering and Capital Projects Division has reviewed the subject parcel map and the following conditions must be successfully completed prior to final approval of this application by the Division.

- 1. Comply with the conditions of the Washoe County technical check for this map.
- 2. An NDOT driveway permit is required.
- 3. Add the FEMA floodplains to the map.
- 4. Add the following note to the map: Any structures within a FEMA flood zone must comply with the Washoe County Development Code Article 416.
- 5. Add the following note to the final map; "For each parcel created by this final map, access and drainage improvements meeting the requirements of Washoe County Development Code are required with said improvements to be included within an approved residential building permit."
- 6. All boundary corners must be set.
- 7. Add a Security Interest Holder's Certificate to the map if applicable.
- 8. Add the following note to the map; "All properties, regardless if they are located within or outside of a FEMA designated flood zone, may be subject to flooding. The property owner is required to maintain all drainage easements and natural drainages and not perform or allow unpermitted and unapproved modifications to the property that may have detrimental impacts to surrounding properties."
- 9. This map shall not be approved or recorded until substantial completion of the work associated with WSUP22-0027 (Ophir Hill Grading) is complete to the satisfaction of the County Engineer.







 From:
 Way, Dale

 To:
 Stark, Katherine

 Cc:
 Lemon, Brittany

Subject: WTPM23-0006 (Ophir Hill) - Conditions of Approval

Date: Monday, May 15, 2023 9:06:31 AM

Katy,

"This project shall meet and comply with all requirements of currently adopted TMFPD fire codes, ordinances, and standards at the time of construction to include infrastructure for fire apparatus access roads and water supply."

https://tmfpd.us/fire-code/.

All parcels are located in High Hazard WUI Zones.

Thank you.

Dale Way

Deputy Fire Chief – Fire Prevention | Truckee Meadows Fire & Rescue

<u>dway@tmfpd.us</u> | Office: 775.326.6000 3663 Barron Wy, Reno, NV 89511



"Committed to excellence, service, and the protection of life and property in our community"



WASHOE COUNTY

COMMUNITY SERVICES DEPARTMENT Regional Parks and Open Space

1001 EAST 9TH STREET RENO, NEVADA 89520-0027 PHONE (775) 328-3600 FAX (775) 328.3699

TO: Katy Stark, Planner

FROM: Faye-Marie Pekar, Park Planner

DATE: June 5, 2023

SUBJECT: Tentative Parcel Map Case Number WTPM23-0006 (Ophir Hill)

I have reviewed WTPM23-0006 on behalf of Washoe County Regional Parks and Open Space (Parks Program) and prepared the following comments:

If approved, this permit would allow the applicant to merge the existing three parcels (± 5.29 acres, ± 2.48 and ± 3.58 acres) and pursue subsequent re-division of the ± 11.35 -acre parcel into four parcels consisting of ± 2.53 acres, ± 2.53 acres, ± 2.97 acres and ± 3.26 acres. The subject site is located along Old US 395. The subject parcels are located adjacent to public parcel administered by the United States Forest Service. Given these considerations, the Parks Program offers the following conditions of approval:

 In alignment with the Washoe County Open Space and Natural Resource Management Plan, Recreational Resources Goal 6: Minimize resource pressures posed by development near open space areas and Goal 6.3, fire breaks between developed areas and open space should be provided by the applicant to minimize wildland fire danger and minimize other potential urban interface conflicts.







From: Thomsen, Richard
To: Stark, Katherine

Subject: Submitted May 2023 Application Review Memorandum I

Date: Wednesday, May 24, 2023 1:57:12 PM

Attachments: Outlook-bz2rkgun.png

Outlook-risc0tus.png Outlook-engz1f3c.png Outlook-dt4fn3in.png Outlook-f1mydwcb.png

Katherine,

Submitted May 2023 Application Review Memorandum I

Washoe County CSD/Operations/Roads has no comments and/or conditions for the Application Submitted

#8 - Parcel Map Review Committee - July 13, 2023

Thank you,



Rich Thomsen

Road Supervisor | Community Services Department rthomsen@washoecounty.gov | Office: 775.328.2180

625 Mt. Rose Highway Incline Village NV 89451



 From:
 Steve Shell

 To:
 Stark, Katherine

 Subject:
 WTPM23-0006

Date: Thursday, May 18, 2023 9:27:11 AM

Attachments: image001.png

image002.png image003.png image006.png image008.png

[NOTICE: This message originated outside of Washoe County -- DO NOT CLICK on links or open attachments unless you are sure the content is safe.]

There are no active water rights on the subject property.

The subject properties lie within the Truckee Meadows Water Authority service area.

Any water used on the described lands should be provided by an established utility or under permit issued by the State Engineer's Office.

As of June 1, 2021, the Office of the State Engineer is open to the public. Please call 684-2800 upon arrival and a representative will come down to escort you to our office.

Steve Shell
Water Rights Specialist II
Department of Conservation and Natural Resources
Nevada Division of Water Resources
901 S. Stewart St., Suite 2002
Carson City, NV 89701
sshell@water.nv.gov
(O) 775-684-2836 | (F) 775-684-2811



WASHOE COUNTY

COMMUNITY SERVICES INTEGRITY COMMUNICATION SERVICE

P.O. Box 11130 Reno, Nevada 89520-0027 Phone: (775) 328-3600 Fax: (775) 328-3699

May 24, 2023

TO: Katy Stark, Planner, CSD, Planning & Development Division

FROM: Timber Weiss, Engineer, CSD

SUBJECT: Tentative Parcel Map Case Number WTPM23-0006 (Ophir Hill)

Project description:

The applicant is proposing to approve a tentative parcel map to allow the merger and subsequent re-division of three existing parcels of land into four parcels of land. The existing parcels are 5.29 acres, 2.48 acres and 3.58 acres in size. The resulting parcels will be 2.53 acres, 2.53 acres, 2.97 acres, and 3.26 acres

The property is located at 632 Old US Highway 395, Assessor's Parcel Numbers: 046-032-02, 046-032-04, & 046-032-05.

The Community Services Department (CSD) recommends approval of this project with the following Water Rights conditions:

- 1) The subject parcel is not near any municipal, quasi-municipal or private water delivery infrastructure; therefore, resulting parcels will rely on Individual Domestic wells as their source of domestic water supply.
- 2) Washoe County code requires that the applicant for a parcel map with parcels served by an individual domestic well, to bring forth an approved and recorded "Affidavit of Relinquishment for Domestic Wells" by the Nevada State Engineer's office. The applicant shall complete the relinquishment process with the State Engineer's office and record the approved form with the County Recorder's office and submit a recorded copy to Washoe County as a pre-requisite to approval of their parcel map.
- 3) The Relinquishment form is available at the following site: water.nv.gov/forms/forms20/Waiver_Drilling/4041F Affidavit-Relinquishment for Domestic Wells.pdf
- 4) Washoe County retains the authority to impose its own review and reject water rights which do not comply with Washoe County code and area plans. *Therefore, a preview of*





WASHOE COUNTY

COMMUNITY SERVICES INTEGRITY COMMUNICATION SERVICE

P.O. Box 11130 Reno, Nevada 89520-0027 Phone: (775) 328-3600 Fax: (775) 328-3699

water rights intended to support the project (prior to relinquishment process) will be helpful for both the applicant and Washoe County staff.

- 5) The ground water rights subject to relinquishment MAY NOT be supplemental ground water which supplement primary surface water rights.
- 6) The amount of water rights necessary is 2.00 acre-feet of ground water rights per newly created parcel. The original parcel is deemed exempt from the relinquishment process. In the way of an example, if one parcel is subdivided into a total of 4, there are 3 newly created parcels and one existing or remains thereof. The parcel map under WTPM23-0006 will create only 1 newly created parcel which will require the relinquishment of 2.00 acre-feet of ground water rights.
- 7) The water rights must be in good standing with the State of Nevada, with current title. The water rights must be from the same hydrographic basin as the lands subject to the parcel map and comply with the appropriate area plan.



From: <u>Katie Andrle</u>
To: <u>Stark, Katherine</u>

Subject: RE: Project Review - Parcel Map WTPM23-0006 (Ophir Hill)

Date: Thursday, June 29, 2023 11:01:48 AM

Attachments: <u>image006.png</u>

[NOTICE: This message originated outside of Washoe County -- DO NOT CLICK on links or open attachments unless you are sure the content is safe.]

Hi Katy,

Because the subdivision is rather small, we would not request a wildlife mitigation plan and subsequent offsite compensatory mitigation. However for larger projects we definitely appreciate the inclusion and coordination to develop minimization and mitigation plans. Thanks for reaching out.

Katie



Katie Andrle, Western Region Supervising Habitat Biologist Nevada Department of Wildlife 1100 Valley Road Reno, Nevada 89512 (775) 688-1145 kmandrle@ndow.org

Support Nevada's Wildlife...Buy a Hunting and Fishing License

State of Nevada Confidentiality Disclaimer: This message is intended only for the named recipient. If you are not the intended recipient you are notified that disclosing, copying, distributing or taking any action in reliance on the contents of this information is strictly prohibited.

Ophir Hill

Application to Washoe County for a:

Tentative Parcel Map

Prepared by:



John F. Krmpotic, AICP KLS Planning & Design Group 201 W Liberty Street, Suite 300 Reno, Nevada 89501 (775) 852-7606



Edward Thomas, P.E., LEED AP Lumos & Associates 9222 Prototype Drive Reno, NV 89523 (775) 827-6111

Prepared for:

Linda Burdick Burdick Excavating Co., Inc. PO Box 22330 Carson City, NV 89721 (775) 297-4566

May 8, 2023

Table of Contents

Project Request	1
Project Location	1
Land Use and Zoning	3
<u>List of Figures</u>	
Figure 1 – Vicinity Map	1
Figure 2 – Existing Parcel Map	2
Figure 3 – Washoe County Master Plan Land Use	3
Figure 4 – Washoe County Zoning Map	4

Appendix A

Application Materials

Washoe County Development Application
Tentative Parcel Map Checklist
Tentative Parcel Map – Supplemental Information Washoe

Appendix B

<u>Civil & Landscape Plan Set (full size sheets – 24" x</u>

36") Preliminary Parcel Map

Ĵ

Project Request

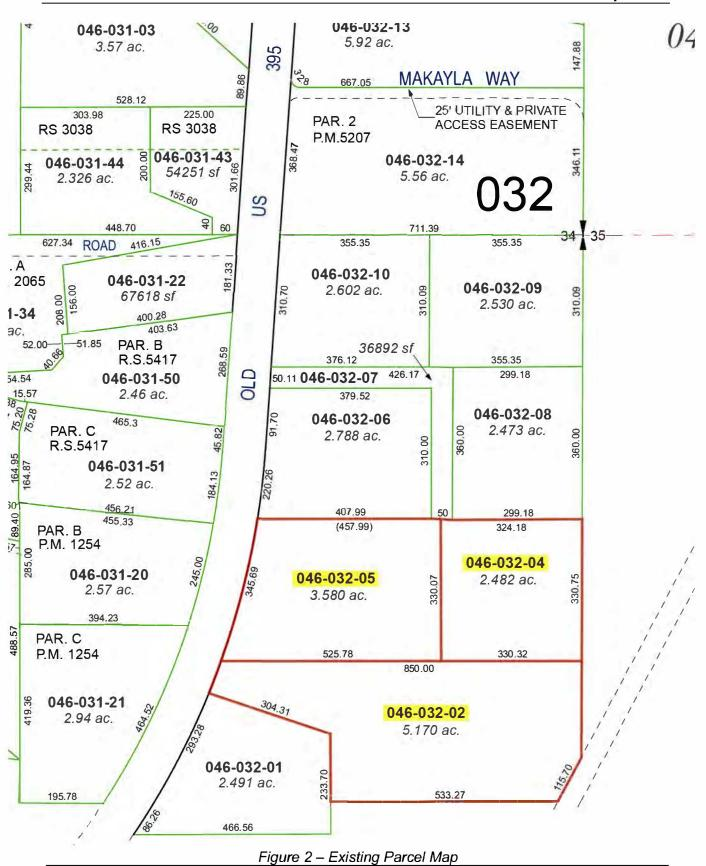
This application contains a request for a **Tentative Parcel Map** to create 4 lots.

Project Location

The site is composed of three parcels (APN: 046-032-02, -04, -05) totaling 11.29 acres and is located adjacent to Old US 395 near Ophir Hill Road in Washoe Valley, about .75 miles south of Davis Creek Park Road. The site currently contains a single-family residence and one building for storage. Current primary access to the site is via Ophir Hill Road.



Figure 1 - Vicinity Map



Land Use and Zoning

The site is adjacent to vacant land to the east and south, and residential to the west and north. Rural Residential (RR) was established for the site's land use in the Washoe County Master Plan, and regulatory zoning is High Density Rural (HDR) (See Figures 3 and 4 below). The site is adjacent to similar rural or rural residential land uses on all sides. The site is part of the South Valleys Area Plan within its West Washoe Valley Rural Character Management Area.



Figure 3 - Washoe County Master Plan

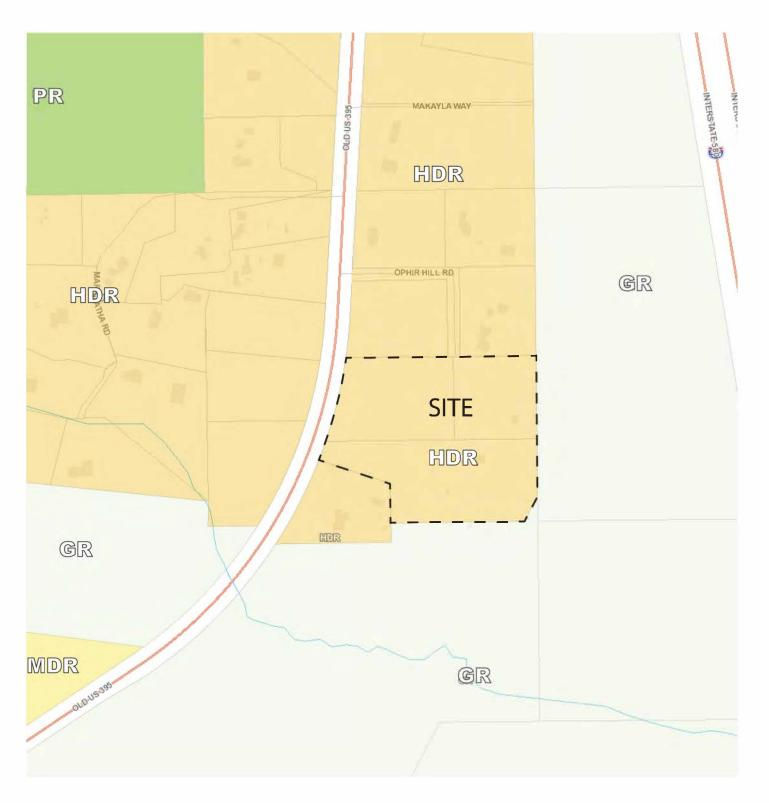


Figure 4 – Washoe County Zoning Map

Appendix A

Application Materials

Washoe County Development Application
Tentative Parcel Map Checklist
Tentative Parcel Map – Supplemental Information

Washoe County Development Application

Your entire application is a public record. If you have a concern about releasing personal information, please contact Planning and Building staff at 775.328.6100.

Project Information Staff Assigned Case No.:				
Project Name: Ophir Hill Tentative Parcel Map				
Droingt	Project This is a request for a Tentative Parcel Map to create four parcels			
Project Address: 632 Old US 3	95, Washoe Valley,	NV 89704		
Project Area (acres or square fe	et): 11.29 ac			
Project Location (with point of re	eference to major cross	s streets AND area locator):		
Old US 395. approx	imately 3/4 n	ni. south of Davis Cro	eek Park Rd.	
Assessor's Parcel No.(s):	Parcel Acreage:	Assessor's Parcel No.(s):	Parcel Acreage:	
046-032-03	5.29	046-032-05	3.58	
046-032-04	2.48			
Indicate any previous Washo Case No.(s). WTPM21-000		s associated with this applica	tion:	
Applicant Inf	ormation (attach	additional sheets if necess	sary)	
Property Owner:		Professional Consultant:		
Name: Burdick Excavating Co	o., Inc.	Name: KLS Planning & Design Group		
Address: P.O. Box 22330		Address: 201 W Liberty St, Suit	e 300	
Carson City, NV	Zip: 89721	Reno, NV	Zip: 89501	
Phone: 775-297-4566	Fax: N/A	Phone: 775-857-7710	Fax: N/A	
Email: lburdick@burdickexc.c	om	Email: johnk@klsdesigngroup	o.com	
Cell: 530-362-1095	Other: N/A	Cell: 775-857-7710	Other: N/A	
Contact Person: Linda Burdick	<	Contact Person: John Krmpotic		
Applicant/Developer:		Other Persons to be Contacted:		
Name: Same as Above	Name: Same as Above Name: Ed Thomas, Lumos Engineering		gineering	
Address:		Address: 9222 Prototype Drive		
	Zip:	Reno, NV	Zip: 89521	
Phone:	Fax:	Phone: 775-233-7134	Fax: N/A	
Email:		Email: Ethomas@lumosinc.co	m	
Cell:	Other:	Cell: 775-233-7134	Other: N/A	
Contact Person:		Contact Person: Ed Thomas		
	For Office	e Use Only		
Date Received:	Initial:	Planning Area:		
County Commission District:		Master Plan Designation(s):		
CAB(s):		Regulatory Zoning(s):		

f.	If any portion of the land within the boundary of the development is subject to inundation or storm water overflow, as shown on the adopted Federal Emergency Management Agency's Flood Boundary and Floodway Maps, that fact and the land so affected shall be clearly shown on the map by a prominent note on each sheet, as well as width and direction of flow of each water course within the boundaries of the development.
g.	The location and outline to scale of each existing building or structure that is not to be moved in the development.
h.	Existing roads, trails or rights-of-way within the development shall be designated on the map.
i.	Vicinity map showing the proposed development in relation to the surrounding area.
j.	Date, north arrow, scale, and number of each sheet in relation to the total number of sheets.
k.	Location of snow storage areas sufficient to handle snow removed from public and private streets, if applicable.
I.	All known areas of potential hazard including, but not limited to, earth slide areas, avalanche

- areas or otherwise hazardous slopes, shall be clearly designated on the map. Additionally, active fault lines (post-Holocene) shall be delineated on the map.
- 8. **Street Names:** A completed "Request to Reserve New Street Name(s)" form (included in application packet). Please print all street names on the Tentative Map. Note whether they are existing or proposed.
- 9. **Submission Packets:** One (1) packet and a flash drive. Any digital documents need to have a resolution of 300 dpi. If materials are unreadable, you will be asked to provide a higher quality copy. The packet shall include one (1) 8.5" x 11" reduction of any applicable site plan, development plan, and/or application map. Labeling on these reproductions should be no smaller than 8 point on the 8.5" x 11" display. Large format sheets should be included in a slide pocket(s). Any specialized reports identified above shall be included as attachments or appendices and be annotated as such.

Notes:

- (i) Application and map submittals must comply with all specific criteria as established in the Washoe County Development Code and/or the Nevada Revised Statutes.
- (ii) Appropriate map engineering and building architectural scales are subject to the approval of the Planning and Building and/or Engineering and Capital Projects.
- (iii) All oversized maps and plans must be folded to a 9" x 12" size.
- (iv) Based on the specific nature of the development request, Washoe County reserves the right to specify additional submittal packets, additional information and/or specialized studies that clarify the potential impacts and potential conditions of development in order to minimize or mitigate impacts resulting from the project. No application shall be processed until the information necessary to review and evaluate the proposed project is deemed complete by the Director of Planning and Building.
- (v) The Title Report should only be included in the one (1) original packet.

I hereby certify, to the best of my knowledge, all information contained in this application is correct and meets all Washoe County Development Code requirements.
Professional Land Surveyor

Tentative Parcel Map Application Supplemental Information (All required information may be separately attached)

1.	Wh	at is the location (addre	ess or dista	ance a	ınd direct	ion from n	earest i	ntersection)?	
	a.	Please list the followin	g:						
		APN of Parcel			Land U	se Designa	ation		Existing Acres
2.	Ple	ase describe the existir	ng conditio	ns, str	uctures,	and uses I	ocated	at the site:	
3.	Wh	at are the proposed lot	standards	?					
				Pa	arcel 1	Parc	el 2	Parcel 3	Parcel 4
		Proposed Minimum Lot							
		Proposed Minimum Lot	t Width						
4.	For	parcel with split zoning	g what is th	ne acre	eage/squ	are footag	e of ead	ch zoning in the	e new parcels?
				Pa	arcel 1	Parc	el 2	Parcel 3	Parcel 4
		Proposed Zoning Area							
		Proposed Zoning Area							
5.	pub	s the parcel or lot that blic review of the parc terials that are required	el map w	ill be	required.				
					·	□ No			
6.	Util	ities:							
	a.	Sewer Service							
	b.	Electrical Service/Gen	erator						
	C.	Water Service							
7.	Ple ma	ase describe the source	ce of the v	water	facilities	necessary	to serv	ve the propose	ed tentative parcel
	a.	Water System Type:							
		☐ Individual wells							
		☐ Private water	Provider	:					
		□ Public water	Provider						
			1						

	b.	Availa	able:							
			Now	☐ 1-3 year	rs			3-5 years		5+ years
	C.	Wash	noe County Cap	oital Improvements	s Progra	am p	orojeo	ot?		
			Yes			•	No			3
8.	Wh	at sew	er services are	necessary to acc	ommo	date	the p	proposed tentative	parce	el map?
	a.	Sewa	ge System Typ	oe:				·		·
			Individual sept	ic						
			Public system	Provider:						
	b.	Availa	able:	•						
			Now	☐ 1-3 year	rs			3-5 years		5+ years
	C.	Wash	noe County Car	oital Improvements	s Progr	am r	nroje	nt?		
	0.		Yes	mai improvomonia	71.10g/	<u>.</u>	No			1
			163]		110			8.
	Ple: req	ase in uired:	ndicate the typ	e and quantity o			ghts	you have availab		reating new parcels. nould dedication be
	_	Perm		N/A				e-feet per year	-	
	-		icate #	N/A				e-feet per year	<u> </u>	
	\vdash		ce Claim #	N/A N/A		-		e-feet per year		
	u.	Other	, #	IN/A			acre	e-feet per year		
	a.		_	(as filed with the ervation and Natu		_		in the Division of	Wate	er Resources of the
	N	ot a	applicabl	e at this ti	me.					22
10.										
		Yes	☑ No	If yes, include a	separa	ate s	et of	attachments and r	naps.	
11.	yes	, and t	this is the seco		iding tl					icant ridgelines? (If Development of the
	Ø	Yes	□ No	If yes, include a	separa	ate s	et of	attachments and r	naps	

12.	Does property contain geologic hazards such as active faults; hillside or mountainous areas; is it subject to avalanches, landslides, or flash floods; is it near a water body, stream, Significant Hydrologic Resource as defined in Article 418, or riparian area such as the Truckee River, and/or an area of groundwater recharge								
		Yes	▣	No	If yes, include a separate set of attachments and maps.				
13.	3. Does the tentative parcel map involve common open space as defined in Article 408 of the Washoe County Development Code? (If so, please identify all proposed non-residential uses and all the open space parcels.)?								
		Yes		No	If yes, include a separate set of attachments and maps.				
14.					osed, will the community be gated? If so, is a public trail system easement division?				
	There	is a shared p	rivate dr	iveway as a	ccess to the site. It is not intended to be gated. There is no public trial element in the area thus no easement provided or needed				
15.					policies of the adopted area plan in which the project is located that require policies and how does the project comply.				
	☑	Yes		No	If yes, include a separate set of attachments and maps.				
16.					area plan modifiers in the Development Code in which the project is located If so, which modifiers and how does the project comply?				
	N/A	- no r	nodi	ifiers i	n the area plan require compliance.				
17.									
		Yes		No	If yes, include a separate set of attachments and maps.				
	Grading								
(1) bui imp cut yar per pro	Please complete the following additional questions if the project anticipates grading that involves: (1) Disturbed area exceeding twenty-five thousand (25,000) square feet not covered by streets, buildings and landscaping; (2) More than one thousand (1,000) cubic yards of earth to be imported and placed as fill in a special flood hazard area; (3) More than five thousand (5,000) cubic yards of earth to be imported and placed as fill; (4) More than one thousand (1,000) cubic yards to be excavated, whether or not the earth will be exported from the property; or (5) If a permanent earthen structure will be established over four and one-half (4.5) feet high. If your project exceeds any of the above criteria, you shall either provide a preliminary grading and roadway design plan for review OR if these criteria are exceeded with the final construction								

18. How many cubic yards of material are you proposing to excavate on site?

There is a total of 22,050 cubic yards of earthwork being cut including the rock pile removal.

drawings and not disclosed at the Tentative Parcel Map Application, you shall be required to apply for a special use permit for grading and you will be delayed up to three months, if approved.

19. How many cubic yards of material are you exporting or importing? If exporting of material is anticipated, where will the material be sent? If the disposal site is within unincorporated Washoe County, what measures will be taken for erosion control and revegetation at the site? If none, how are you balancing the work on-site?

There is a net cut of 5,300 yds. There is net export needed per the grading plan.

20. Can the disturbed area be seen from off-site? If yes, from which directions, and which properties or roadways? What measures will be taken to mitigate their impacts?

Yes. The disturbed area can be seen from the west from Old US 395, from the south from 3280 Old US 395, and from the north from 3220 Old US 395 and 3210 Ophir Hill Road.

21. What is the slope (Horizontal/Vertical) of the cut and fill areas proposed to be? What methods will be used to prevent erosion until the revegetation is established?

Cut and fill slopes are typically 5:1 maximum. Fiber rolls will be primarily employed to prevent erosion until revegetation is established

22. Are you planning any berms and, if so, how tall is the berm at its highest? How will it be stabilized and/or revegetated?

Berms are not designed or needed for this project.

23. Are retaining walls going to be required? If so, how high will the walls be, will there be multiple walls with intervening terracing, and what is the wall construction (i.e. rockery, concrete, timber, manufactured block)? How will the visual impacts be mitigated?

Retaining walls are not designed or needed for this project.

24. Will the grading proposed require removal of any trees? If so, what species, how many, and of what size?

No, we are preserving trees as noted in the narrative.

25. What type of revegetation seed mix are you planning to use and how many pounds per acre do you intend to broadcast? Will you use mulch and, if so, what type?

Refer to attached revegetation seed mixture.

\sim	11		1		1 - 11	-11 - 4	0
2h	How are you	nrowana	temporary	irringtion	to the	dictilingd	area.
~ U.	I IOW alt vou		LCITIDOTAL V	IIIIualion	LO LITE	uistui buu	arca:

Ye	es through available water sources and irrigation technology.

27. Have you reviewed the revegetation plan with the Washoe Storey Conservation District? If yes, have you incorporated their suggestions?

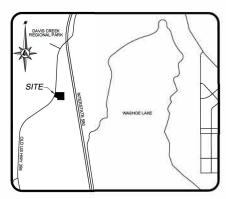
We have not but ex	cpect to in this p	rocess.	

28. Surveyor:

Name	Greg Phillips, P.LS.
Address	Lumos & Assoc. 308 N. Curry St., No. 200, Carson City, NV 84703
Phone	775-883-7079
Cell	775-434-3645
E-mail	gphillips@LumosInc.com
Fax	N/A
Nevada PLS #	17616

PRELIMINARY FOR SUP REVIEW

NEVADA CORPORATION THE TRACTS OF LAND OF THIS PLAT AND THE CHAPTER 278. THE PI	REPRESENTED ON THIS PLAT IN AT THE SAME IS EXECUTED IN C JBLIC UTILITY EASEMENTS, AND	BUNDICK, PRESIDENT OF BOULDER CREEK ENTERPRISES, A PROVIN, ICA, CALUFONNA COPPORTION ARE THE COWNERS KNO HAS CONSENTED TO THE PREPARATION AND RECORDATION WORLPLANCE WITH AND SUBJECT TO THE PROVISIONS OF IN A ACCESS EASEMENTS SHOWN AND DESCRIBED BY NOTE ARE WORESS THERE TO AND EDRESS THERE FROM FOREVER.
BY: LINDA BURDICK ITS: PRESIDENT		DATE
STATE OF		
COUNTY OF	} ss	
ON THIS NOTARY PUBLIC, PER: BE THE PERSONS WH ACKNOWLEDGED THA THAT BY THEIR SIGNA	CONALLY APPEARED LINDA BUR	INT HE YEAR 2023, BEFORE ME, A DICK, PERSONALLY KNOWN BY ME TO HE ABOVE INSTRUMENT WHO ITHER AUTHORIZEDCAPACITY AND PERSON, OR THE ENTITY ON BEHALF RUMENT.
WITNESS MY HAND AN	ID OFFICIAL SEAL	
		
DIDECTO	O OE DI ANNIN	IG & RI III DING CEPTIFICAT
THE FINAL PARCEL M. PROVISIONS, IS IN SU INCORPORATED HER!	AP CASE NO. WTPM21-0002 MEET BSTANTIAL CONFORMANCE WITH	IG & BUILDING CERTIFICAT TS ALL APPLICABLE STATUTES, ORDINANCES AND CODE 11THE TENTATIVE MAP AND ITS CONDITIONS WHICH ARE HOSE CONDITIONS HAVE BEEN SATISFED FOR RECORDATION
THE FINAL PARCEL M. PROVISIONS, IS IN SU INCORPORATED HER! THIS MAP. THE FINAL MAP IS API DIVISION DIRECTOR O	SP CASE NO. WTPM21-0002 MEET BSTANTIAL CONFORMANCE WITH CONBY THIS REFERENCE, AND T	TS ALL APPLICABLE STATUTES, ORDINANCES AND CODE HITHE TENTATIVE MAP AND ITS CONDITIONS WHICH ARE
THE FINAL PARCEL M PROVISIONS, IS IN SU INCORPORATED HERI THIS MAP THE FINAL MAP IS AP DIVISION DIRECTOR O REVISED STATUTES 2 BY: KELLY MULLIN	AP CASE NO. WTPM21-0002 MEET BSTANTIAL CONFORMANCE WIFF EON BY THIS REFERENCE, AND T PROVED AND ACCEPTED THIS F PLANNING AND BUILDING OF V	FS ALL APPLICABLE STATUTES, ORDINANCES AND CODE 1/THE TENTATIVE MAP AND ITS CONDITIONS WHICH ARE HOSE CONDITIONS HAVE BEEN SATISFED FOR RECORDATION
THE FINAL PARCEL M PROVISIONS, IS IN SU PROVISIONS, IS IN SU INCORPORATED HER THIS MAP. THE FIRAL MAP IS AP DIVISION DIRECTOR OF REVISED STATUTES 2 BY: KELLY MULLIN ITS: DIRECTOR OF PL	P CASE NO. WTPM21-0002 MEET STANTIAL CONFORMANCE WIT ON BY THIS REFERENCE, AND T PROVED AND ACCEPTED THIS IF PLANNING AND BUILDING OF V 78.471 THROUGH 278.4726.	TS ALL APPLICABLE STATUTES, ORDINANCES AND CODE HTHE TENTATIVE MAP AND ITS CONDITIONS WHICH ARE HOSE CONDITIONS WHICH ARE HOSE CONDITIONS HAVE SEEN SATISFIED FOR RECORDATION DAY OF



VICINITY MAP

UTILITY COMPANY CERTIFICATES

THE UTILITY EASEMENTS SHOWN ONTHIS PLATHAVE BEEN CHECKED, ACCEPTED, AND APPROVED BY THE UNDERSIGNED CABLE TV AND PUBIC UTILITY COMPANIES.

BY:			_	
та				
CHARTER COMMUNICATIONS	9		DATE	
BY:				
ITS:				
NEVADA BELL TELEPHONE CO	MADERNY DOGS 471	TARRAMA	DATE	
HE WHOM BELL ! ELEP HOME OU	MITMET DIONATE	HEYMUN.	CASIE	
BY:			-0	
rrs			_	
STATE OF	= 1			
COUNTY OF	}ss			
ON THIS DAY OF		, IN THE YEAR	R 2023, BEFORE ME, A	
KNOWN BY ME TO BE THE PER INSTRUMENT WHO ACKNOWLE AUTHORIZED CAPACITY AND T	RSONS WHOSE NA EDGED THAT THE THAT BY THEIR SIG	EXECUTED THE S	AME IN THEIR NSTRUMENT THE PERS	SON,
KNOWN BY ME TO BE THE PER INSTRUMENT WHO ACKNOWLE AUTHORIZEDCAPACITY AND T OR THE ENTITY ON BEHALF OF	RSONS WHOSE NA EDGED THAT THE THAT BY THEIR SIG F WHICH THE PER	EXECUTED THE S	TO THE ABOVE AME IN THEIR NSTRUMENT, THE PERS	SON,
KNOWN BY ME TO BE THE PER INSTRUMENT WHO ACKNOWLE AUTHORIZED CAPACITY AND TO DRITHE ENTITY ON BEHALF OF WITNESS MY HAND AND OFFIC	RSONS WHOSE NA EDGED THAT THE THAT BY THEIR SIG F WHICH THE PER	EXECUTED THE S	TO THE ABOVE AME IN THEIR NSTRUMENT, THE PERS	SON,
KNOWN BY ME TO BE THE PER INSTRUMENT WHO ACKNOWLS AUTHORIZEDCAPACITY AND TO OR THE ENTITY ON BEHALF OF WATNESS MY HAND AND OFFICE STATE OF	RSONS WHOSE NA EDGED THAT THE THAT BY THEIR SIG F WHICH THE PER	EXECUTED THE S	TO THE ABOVE AME IN THEIR NSTRUMENT, THE PERS	SON,
KNOWN BY ME TO BE THE PER INSTRUMENT WHO ACKNOWN AUTHORIZED CAPACITY AND TO OR THE ENTITY ON BEHALF OF WITNESS MY HAND AND OFFIC STATE OF COUNTY OF	RSONS WHOSE NA EDGED THAT THEI HAT BY THEIR SK F WHICH THE PER CIAL SEAL: SS SS	FEXECUTED THE S SMATURE ON THE I SOM ACTED, EXECU) TO THE ABOVE AME IN THEIR NSTRUMENT THE PER: JTED THE INSTRUMENT	SON,
KNOWNEY WE TO BE THE PER INSTRUMENT WHO ACRICIONAL RITHORIZEDORACITY AND IN RITHORIZEDORACITY AND IN STATE OF COUNTY	ISONS WHOSE IN BUT THE SKE WHICH THE PER CLAL JEAL; SS	EXECUTED THE S NATURE ON THE I SON ACTED, EXECUTE IN THE YEAR ME IS SUBSCRIBED EXECUTED THE S	O THE ABOVE AME IN THEE PER INSTRUMENT THE PER INTED THE INSTRUMENT R 2223. BEFORE ME. A PRESONAL TO THE ABOVE AME IN THER IN	SON,
CHOWNEY ME TO BE THE PER STRUMENT WHO A CHOICING. THE ENTITY ON BEHALF OF MATTER STRUMENT WHO AND OFFICE STATE OF COUNTY OF	ISONS WHOSE NA DIGED THAT THE HAT BY THER SIG WHICH THE PER CIAL SEAL: SS Y APPEARED SSONS WHOSE NA EDGED THAT THE HAT BY THER SIG WHICH THE PER WHICH THE	EXECUTED THE S NATURE ON THE I SON ACTED, EXECUTE IN THE YEAR ME IS SUBSCRIBED EXECUTED THE S	O THE ABOVE AME IN THEE PER INSTRUMENT THE PER INTED THE INSTRUMENT R 2223. BEFORE ME. A PRESONAL TO THE ABOVE AME IN THER IN	SON,
KNOWN BY ME TO BE THE PER METALEN THE CHIEF OF A PRICE OF THE CHIEF OF A PRICE OF THE CHIEF OF	ISONS WHOSE NA DIGED THAT THE HAT BY THER SIG WHICH THE PER CIAL SEAL: SS Y APPEARED SSONS WHOSE NA EDGED THAT THE HAT BY THER SIG WHICH THE PER WHICH THE	EXECUTED THE S NATURE ON THE I SON ACTED, EXECUTE IN THE YEAR ME IS SUBSCRIBED EXECUTED THE S	O THE ABOVE AME IN THEE PER INSTRUMENT THE PER INTED THE INSTRUMENT R 2223. BEFORE ME. A PRESONAL TO THE ABOVE AME IN THER IN	SON,
COLOMINEY ME TO BE THE PER STRUMENT WAS A ANGIOVAL. WAS THE ENTITY ON BEHALF OF DOWNLY OF DOWNL	ISONS WHOSE NA DIGED THAT THE HAT BY THER SIG WHICH THE PER CIAL SEAL: SS Y APPEARED SSONS WHOSE NA EDGED THAT THE HAT BY THER SIG WHICH THE PER WHICH THE	EXECUTED THE S NATURE ON THE I SON ACTED, EXECUTE IN THE YEAR ME IS SUBSCRIBED EXECUTED THE S	O THE ABOVE AME IN THEE PER INSTRUMENT THE PER INTED THE INSTRUMENT R 2223. BEFORE ME. A PRESONAL TO THE ABOVE AME IN THER IN	SON,
INDOMENTALE THE PER INTERNATION AND ANGIONAL INTERNATIONAL INTE	SONS WHOSE WAS EDUCED THAT THE SECOND THE PER CLARKER SEAL. SS	EXECUTED THE ISON ACTED, EXECUTED.	TO THE AGOVE MALE IN THEM PIERS JEED THE INSTRUMENT TO THE INSTRUMENT TO THE AGOVE AME IN THE AGOVE AME IN THE PIERS OF THE INSTRUMENT	SON,
NOTARY PUBLIC, PERSONALLY NOWNEY ME TO BE THE PER AUTHORIZED AND AUTHORIZED AND AUTHORIZED AND AUTHORIZED AND AUTHORIZED AND AUTHORIZED AND AUTHORIZED A	SONS WHOSE NA DEAL J SS S S S S S S S S S S S S S S S S S	IN THE YEAR IN TH	TO THE AGOVE MALE IN THEM PIECE JULY THE INSTRUMENT TO THE INSTRUMENT TO THE INSTRUMENT THE INSTRUMENT TO THE INSTRUMENT THE INSTRUMENT TO THE INSTRUMENT TH	SON,

SURVEYOR'S CERTIFICATE

I, JOHN A. GOMEZ, A PROFESSIONAL LAND SURVEYOR LICENSED IN THE STATE OF NEVADA, AS AGENT FOR LUMOS AND ASSOCIATES, INC., CERTIFY THAT:

1) THIS PLAT REPRESENTS THE RESULTS OF A SURVEY CONDUCTED UNDER MY DIRECT SUPERVISION AT THE INSTANCE OF LINDA BURDICK.

2) THE LANDS SURVEYED LIE WITHIN A PORTION OF THE SWI/4 OF THE NWI/4 OF SECTION 11, T.16N, R.19E, M.D.M., AND THE SURVEY WAS COMPLETED ON JANUARY 22, 2021

3) THIS PLAT COMPLIES WITH THE APPLICABLE STATE STATUTES AND ANY LOCAL ORDINANCES IN EFFECT ON THE DATE THAT THE GOVERNING BODY GAVE ITS FINAL APPROVAL,

4) THE MONUMENTS DEPICTED ON THE PLAT ARE OF THE CHARACTER SHOWN, OCCUPY THE POSITIONS INDICATED AND ARE OF SUFFICIENT NUMBER AND DURABILITY

GREGORY S. PHILLIPS, P.L.S. 17616



DISTRICT BOARD OF HEALTH CERTIFICATE

THIS MAP IS APPROVED BY THEWASHOE COUNTY DISTRICT BOARD OF HEALTH. THIS APPROVAL CONCERNS SEWICE DISPOSAL WATER POLLUTION, WATER QUALITY, AND WATER SUPPLY FACILITIES. THIS MAP HIS BEEN FOUND TO MEET, APPLICABLE FEQUINEMENTS AND PROVISIONS OF THE ENVIRONMENTAL HEALTH SERVICES DIVISION OF THE WASHOE COUNTY HEALTH DISTRICT.

AND RESERVED TO THE CONTRACT OF THE SECOND S		
	AND ESTABLISHED TO A STATE OF THE STATE OF T	Section 2

WATER & SEWER RESOURCES REQUIREMENTS

THE PROJECT/DEVELOPMENT DEPICTED ON THIS MAP IS IN CONFORMANCE WITH THE PROVISIONS OF ARTICLE 422 OF WASHOE COUNTY CHAPTER 110 DEVELOPMENT CODE

Canada de Caracina	
VAHID BEHMARAM	DATE
WASHOE COUNTY COMMUNITY SERVICES DEPARTMENT	

TAX CERTIFICATE

THE UNDERSIGNED HEREBY CERTIFIES THAT ALL PROPERTY TAXES ON THE LAND FOR THE FISCAL YEAR HAVE BEEN PAID, AND THAT THE FULL MANDUMT OF ANY DEFERRED PROPERTY TAXES FOR THE CONVERSION OF THE PROPERTY FROM AGRICULTURAL USE HAS BEEN PAID DUSIGNANT TO NICS 3814 235

A.P.N. NO. 046-032-02; 046-032-04 & 046-032-05

DA JACOBS	DATE
CLICE COLINEY TREACHER	

PARCEL MAP

BOULDER CREEK ENTERPRISES

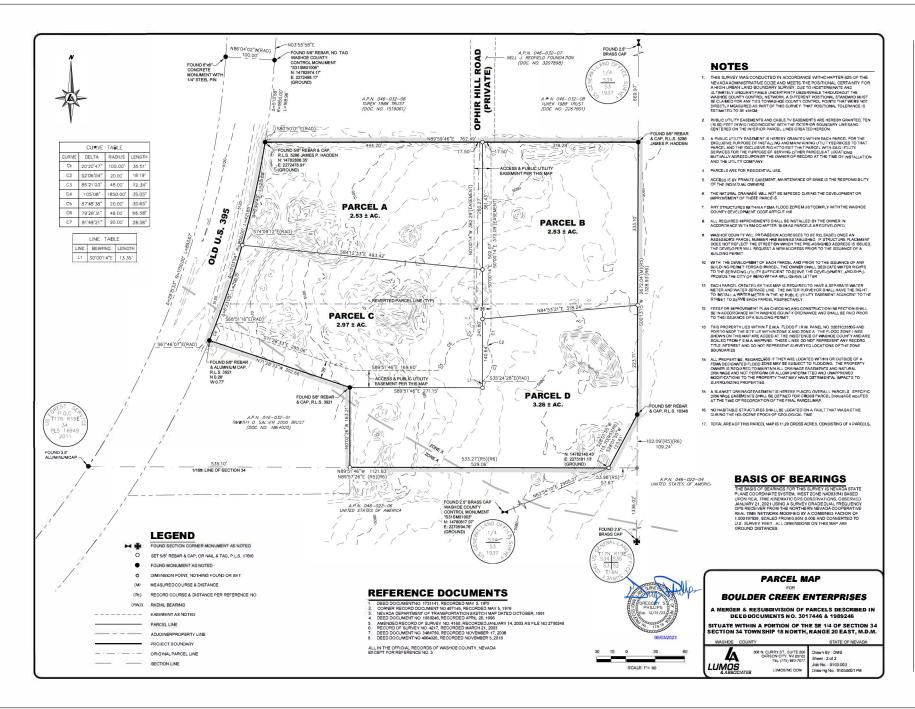
A MERGER & RESUBDIVISION OF PARCELS DESCRIBED IN DEED DOCUMENTS NO. 3017446 & 1989246 SITUATE WITHIN A PORTION OF THE SE 1/4 OF SECTION 34

SITUATE WITHIN A PORTION OF THE SE 1/4 OF SECTION 34 SECTION 34 TOWNSHIP 18 NORTH, RANGE 20 EAST, M.D.M.

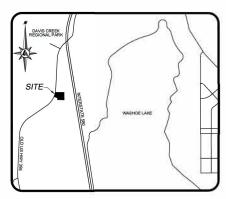


08 N. CURRY ST., SUITE 20 CARSON CITY, NV8970 TEL (775) 883-707 LUMOSING.COM Drawn By : DMS Sheet : 1 of 2 Job No. 9103.003 Drawing No. 9103003TPM

BY:



NEVADA CORPORATI THE TRACTS OF LAN OF THIS PLAT AND TH CHAPTER 278. THE F	ON & BURDICK EXCAVATING COMP, DREPRESENTED ON THIS PLAT, AN NAT THE SAME IS EXECUTED IN CO UBLIC UTILITY EASEMENTS, AND A	RIDICK, PRESIDENT OF BOULDER CREEK ENTERPRISES, A NN, MC. A CALIFORNIA CORPORATION ARE THE OWNERS O ID HAS CONSENTED TO THE PREPARATION AND RECORDATI PRIJANCE WITH AND SUBJECT TO THE PROVISIONS OF IN RS DOCESS EASEMENTS SHOWN AND DESCRIBED BY NOTE ARE RESS THERE TO AND EGRESS THERE FROM FOREVER.
BY: LINDA BURDICK ITS: PRESIDENT		DATE
STATE OF		
COUNTY OF	}ss	
ON THIS	SONALLY APPEARED LINDA BURDI	ITHE YEAR 2023, BEFORE ME, A CX, PERSONALLY KNOWN BY ME TO AROVE INSTRUMENT WHO HER AUTHORIZEDCAPACITY AND FERSON, OR THE ENTITY ON BEHALF MENT.
WITNESS MY HAND A	ID OFFICIAL SEAL	
DIRECTO	R OF PLANNING	3 & BUILDING CERTIFICAT
THE FINAL PARCEL N PROVISIONS, IS IN SU INCORPORATED HER	AP CASE NO. WTPM21-0002 MEETS BSTANTIAL CONFORMANCE WITH	BUILDING CERTIFICAT ALL APPLICABLE STRITUTES, ORDINANCES AND CODE THE TENTATIVE MAP AND ITS CONDITIONS WHICH ARE USE CONDITIONS HAVE BEEN SATISFED FOR RECORDATION
THE FINAL PARCEL IN PROVISIONS, IS IN SU INCORPORATED HER THIS MAP. THE FINAL MAP IS AF DIVISION DIRECTOR	AP CASE NO. WTPM21-0002 MEETS BSTANTIAL CONFORMANCE WITH THE SEN BY THIS REFERENCE, AND THE	ALL APPLICABLE STATUTES, ORDINANCES AND CODE THE TENTATIVE MAP AND ITS CONDITIONS WHICH ARE
THE FINAL PARCEL IN PROVISIONS, IS IN SUINCORPORATED HER THIS MAP. THE FINAL MAP IS APDIVISION DIRECTOR REVISED STATUTES:	AP CASE NO. WTPM21-0002 MEETS BSTANTIAL CONFORMANCE WITH T EON BY THIS REFERENCE, AND THI PROVED AND ACCEPTED THIS	ALL APPLICABLE STATUTES, ORDINANCES AND CODE THE TENTATIVE MAP AND ITS CONDITIONS WHICH ARE DISE CONDITIONS HAVE BEEN SATISFED FOR RECORDATION DAY OF
THE FINAL PARCEL IN PROVISIONS, IS IN SU PROVISIONS, IS IN SU PROVISIONS IS IN SU PROVISION OF THE FINAL MAP IS APPOINSION DIRECTOR. REVISED STATUTES: BY RELLY MULLIN ITS: DIRECTOR OF PL	AP CASE NO WTPM21-0002 MEETS B8TANTIAL CONFORMANCE WITH BEONBY THIS REFERENCE, AND TH- PROVED AND THE REPOWER PROVED AND ACCEPTED THIS DF PLANNING AND BUILDING OF WI 78-471 THROUGH 278-4729.	ALL APPLICABLE STATUTES, ORDINANCES AND CODE THE TENTATIVE MAP AND ITS CONDITIONS WHICH ARE USE CONDITIONS HAVE BEEN SATISFIED FOR RECORDITION USE CONDITIONS HAVE BEEN SATISFIED FOR RECORDITIONS USE CONDITIONS HAVE BEEN SATISFIED FOR RECORDITIONS HAVE



VICINITY MAP

UTILITY COMPANY CERTIFICATES

THE UTILITY EASEMENTS SHOWN ONTHIS PLATHAVE BEEN CHECKED, ACCEPTED, AND APPROVED BY THE UNDERSIGNED CABLETY AND PUBIC UTILITY COMPANIES.

BY	
та	_
CHARTER COMMUNICATIONS	DATE
BY	
пъ:	
NEVADA BELL TELEPHONE COMPANY	D.BJA ATST NEVADA DATE
NEWHON BELL TELEPHONE COMPANY	DOWNIAL REPAIR
BY:	
пв	
STATE OF	
COUNTY OF}	ss
INSTRUMENT WHO ACKNOWLEDGED T	RED
OR THE ENTITY ON BEHALF OF WHICH WITNESS MY HAND AND OFFICIAL SEA	THEIR SIGNATURE ON THE INSTRUMENT THE PERSON, THE PERSON ACTED, EXECUTED THE INSTRUMENT,
	ITHE PERSON ACTED, EXECUTED THE INSTRUMENT,
OR THE ENTITY ON BEHALF OF WHICH WITHESS MY HAND AND OFFICIAL SEA STATE OF COUNTY OF ON THIS ON TH	ITHE PERSONACTED, EXECUTED THE INSTRUMENT IN THE YEAR 2023, BEFORE ME, A RED
OR THE ENTITY ON BEHALF OF WHICH WITHESS MY HAND AND OFFICIAL SEA STATE OF COUNTY OF ON THIS ON TH	ITHE PERSONACTED, EXECUTED THE INSTRUMENT IN THE YEAR 2023, BEFORE ME, A RED
OR THE ENTITY ON BEHALF OF WHICH MITNESS MY HAND AND OFFICIAL SEA STATE OF COUNTY OF DAY OF ON THIS DAY OF NOTHING THE PERSONAL LY APPEA NOTHING THE THE PERSONA WIND THAT BY AND THE CHITTY ON ENTIRE PERSONAL WIND THAT BY ON THE CHITTY ON BEHALF OF WHICH WITHESS MY HAND AND OFFICIAL SEA	ITHE PERSONACTED, EXECUTED THE INSTRUMENT IN THE YEAR 2023, BEFORE ME, A RED
OR THE ENTITY ON BEHALF OF WHICH WITHESS MY HAND AND OFFICIAL SEA STATE OF STATE OF ONLY OF NOTHER DON'OF NOTHER PROBLE, PERSONALLY APPEAR NOTHER OFFICIAL SEA NOTHER OF	ITHE PERSONACTED, EXECUTED THE INSTRUMENT IN THE YEAR 2023, BEFORE ME, A RED

LIGHNA COMEZ, A PROFESSIONAL LAND SURVEYOR LICENSED IN THE STATE OF NEVADA AS AGENT FOR LUMOS AND ASSOCIATES, INC., CERTIFY THAT: 1) THAS PLAT REPRESENTS THE RESULTS OF A SURVEY CONDUCTED UNDER MY DIRECT SUPERVISION AT THE INSTANCE OF LINDA BURGHOW. 2) THE LANDS SURVEYED LIE WITHIN A PORTION OF THE SWILA OF THE MINIA OF SECTION 11, T.16N, R.19E, M.D.M., AND THE SURVEY WAS COMPLETED ON JANUARY 22, 2021. 3) THAS PLAT COMPLIES WITH THE APPLICABLE STATE STATUTES AND ANY LOCAL ORDINANCES IN EFFECT ON THE DATE THAT THE GOVERNME SOOY GAVE ITS FINAL APPROVAL. 4) THE MONUMENTS DEPICTED ON THE PLAT ARE OF THE CHARACTER SHOWN, OCCUPY THE POSITIONS INCOMED AND ARE OF SUFFICIENT NUMBER AND DURAPILLY. GRECORY S. PHILLIPS, P.L.S. 17896

DISTRICT BOARD OF HEALTH CERTIFICATE

THIS MAP IS APPROVED BY THEWASHOE COUNTY DISTRICT BOARD OF HEALTH. THIS APPROVAL CONCERNS SEWINGS DISPOSAL WATER POLLUTION, WATER QUALITY, AND WATER SUPPLY FACILITIES. THIS MAP HAS BEEN FOUND TO MEET ALL APPLICABLE REQUIREMENTS AND PROVISIONS OF THE ENVIRONMENTAL HEALTH SERVICES DIVISION OF THE WASHOE COUNTY HEALTH DISTRICT.

entral tariffer and an analysis and a state of the state	NOTE OF
FOR THE DISTRICT BOARD OF HEALTH	DATE

WATER & SEWER RESOURCES REQUIREMENTS

THE PROJECT/DEVELOPMENT DEPICTED ON THIS MAP IS IN CONFORMANCE WITH THE PROVISIONS OF ARTICLE 422 OF WASHOE COUNTY CHAPTER 110 DEVELOPMENT CODE

VAHID BEHMARAM	DATE
THE PART OF THE PARTY OF THE PA	

TAX CERTIFICATE

THE UNDERSIONED HEREBY CERTIFIES THAT ALL PROPERTY TAXES ON THE LAND FOR THE FISCAL YEAR HAVE BEEN PAID, AND THAT THE FULL AMOUNT OF ANY DEFERRED PROPERTY TAXES FOR THE CONVERSION OF THE PROPERTY FROM AGRICULTURAL USE HAS BEEN PAID PURSUANT TO NES 314, 254.

A.P.N. NO. 046-032-02; 046-032-04 & 046-032-05

LINDA JACOBS	DATE
WASHOE COLINTY TREASURER	

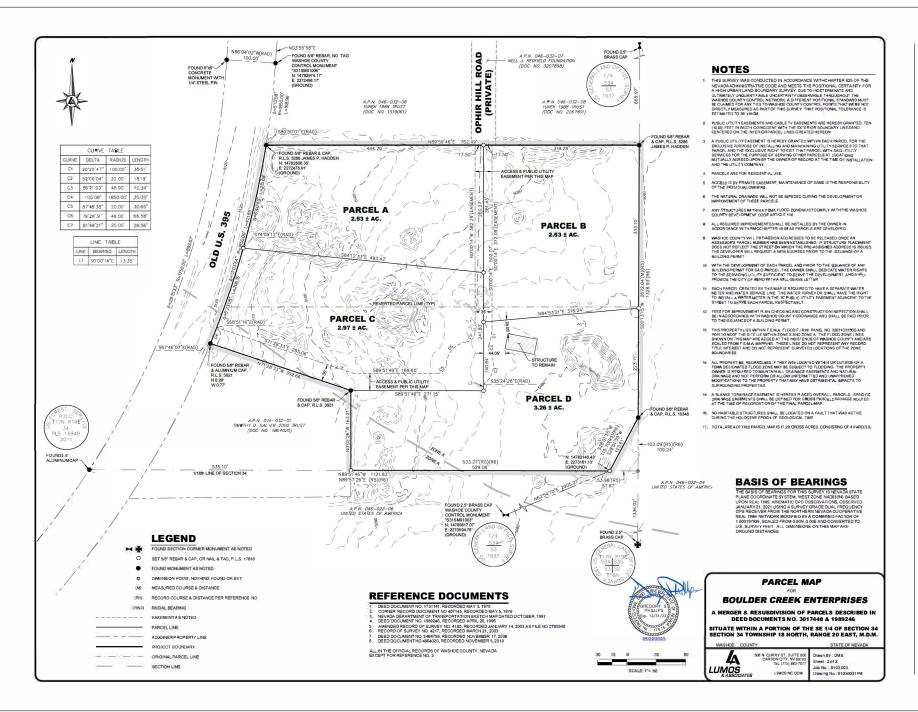
PARCEL MAP FOR BOULDER CREEK ENTERPRISES A MERGER & RESUBDIVISION OF PARCELS DESCRIBED IN DEED DOCUMENTS NO. 3017448 & 1989246 SITUATE WITHIN A PORTION OF THE SE 1/4 OF SECTION 34 SECTION 34 TOWNSHIP 16 NORTH, RANGE 20 EAST, M.D.M.

308 N. CURRY ST CARSON CIT LUMOS 6 ASSOCIATES

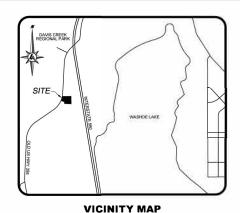
RRY ST., SUITE 200 SON CITY, NV89703 TEL (775) 883-7077 LUMOSING COM

Drawn By : DMS Street : 1 of 2 Job No. 9103.003 Drawing No. 910300STPM

BY:



CHAPTER 278. THE PUBLIC UTILIT	RERISIANE, UNAN BURDICK, PRESIDENT OF BULLDER CREEK ENTERPRISES, A KECKMATINICAGINAY, INC. A CALIFORNIA CORPORATION, ARE THE OWNERS ED ON THIS PLAT, AND HAS CONSENTED TO THE PREPARATION AND RECORDANT IS DESCENTED IN DOMINANCE WITH AND SUBJECT TO THE PROVISIONS OF IN. IN IF ASSEMBLYS, AND ACCESS EASEMBLYS SHOWN AND DESCRIBED BY NOTE ARE IN THE RIGHTS OF INGRESS THERE TO AND EGRESS THERE FROM FOREVER.
BY: LINDA BURDICK	DATE
STATE OF	
COUNTY OF	ss:
BE THE PERSONS WHOSE NAME IS ACKNOWLEDGEDTHAT THEY EXE	IN THE YEAR 2023, BEFORE ME, A FEARED LINDA BURDIOK, PERSONALLY KNOWN, BY ME TO SUBSCRIBED TO THE ABOVE INSTRUMENT WHO SUBSCRIBED TO THE ABOVE INSTRUMENT WHO INSTRUMENT, HE PERSONAL, OR THE ENTITY ON BEHALF COUNTY OF THE STRUMENT, HE PERSONAL, OR THE ENTITY ON BEHALF COUNTY THE INSTRUMENT,
WITNESS MY HAND AND OFFICIAL	EA.
DIRECTOR OF I	PI ANNING & RUII DING CERTIFICAT
	PLANNING & BUILDING CERTIFICAT
THE FINAL PARCEL MAP CASE NO PROVISIONS, IS IN SUBSTANTIAL (WTPM21-0002 MEETS ALL APPLICABLE STATUTES, ORDINANCES AND CODE ONFORMANCE WITH THE TENTATIVE MAP AND ITS CONDITIONS WHICH ARE
THE FINAL PARCEL MAP CASE NO PROVISIONS, IS IN SUBSTANTIAL (WTPM21-0002 MEETS ALL APPLICABLE STATUTES, ORDINANCES AND CODE
THE FINAL PARCEL MAP CASE NO PROVISIONS, IS IN SUBSTANTIAL (INCORPORATED HEREONBY THIS MAP.	WIPM21-0020 MEETS ALL APPLICABLE STATUTES, ORDINANCES AND CODE ONFORMANCE WITH THE TENTATIVE MAP AND ITS CONDITIONS WHICH ARE REFERENCE, AND THOSE CONDITIONS HAVE BEEN SATISFIED FOR RECORDATIO
THE FINAL PARCEL MAP CASE NO PROVISIONS, IS IN SUBSTANTIAL INCORPORATED HEREON BY THIS THIS MAP. THE FINAL MAPIS APPROVEDANG DIVISION DIRECTOR OF PLANNING	WIPMELOXX MEETS ALL APPLICABLE STATUTES, ORDINANCES AND CODE ONFORMANCE WITH THE TEXTIATIVE MAP AND ITS CONDITIONS WHICH ARE REFERENCE, AND THOSE CONDITIONS HAVE BEEN SATISFIED FOR RECORDATION AND THE SEEN SATISFIED FOR RECORDATION AND SEEN SATISFIED FOR RECORDATION AND THE SEEN SATISFIED FOR THE SEEN SATISFIED FOR THE SEEN SATI
THE FINAL PARCEL MAP CASE NO PROVISIONS, IS IN SUBSTANTIAL INCORPORATED HEREON BY THIS MAP. THE FINAL MAPIS APPROVEDANCE.	WIPMELOXX MEETS ALL APPLICABLE STATUTES, ORDINANCES AND CODE ONFORMANCE WITH THE TEXTIATIVE MAP AND ITS CONDITIONS WHICH ARE REFERENCE, AND THOSE CONDITIONS HAVE BEEN SATISFIED FOR RECORDATION AND THE SEEN SATISFIED FOR RECORDATION AND SEEN SATISFIED FOR RECORDATION AND THE SEEN SATISFIED FOR THE SEEN SATISFIED FOR THE SEEN SATI
THE FINAL PARCEL MAP CASE NO PROVISIONS, IS IN SUBSTANTIAL INCORPORATED HEREON BY THIS THIS MAP. THE FINAL MAPIS APPROVEDANG DIVISION DIRECTOR OF PLANNING	WIPMELOXX MEETS ALL APPLICABLE STATUTES, ORDINANCES AND CODE ONFORMANCE WITH THE TEXTIATIVE MAP AND ITS CONDITIONS WHICH ARE REFERENCE, AND THOSE CONDITIONS HAVE BEEN SATISFIED FOR RECORDATION AND THE SEEN SATISFIED FOR RECORDATION AND SEEN SATISFIED FOR RECORDATION AND THE SEEN SATISFIED FOR THE SEEN SATISFIED FOR THE SEEN SATI
THE FINAL PARCEL MAP CASE NO PROVISIONS, IS IN SUBSTANTIAL INCORPORATED HEREON BY THIS THIS MAP. THE FINAL MAPIS APPROVEDANT DIVISION DIRECTOR OF PLANNING REVISED STATU ES 278.471 THRC	WITPMZ1-0002 MEETS ALL APPLICABLE STATUTES, ORDINANCES AND CODE ONE-ORMANCE WITH THE TEXTATIVE MAP AND ITS CONDITIONS WHICH ARE REFERENCE, AND THOSE CONDITIONS HAVE BEEN SATISFIED FOR RECORDATIO ACCEPTED THIS
THE FINAL PARCEL MAP CASE NO PROVISIONS, IS IN SUBSTIANTIAL I INCORPORATED HEREONISY THIS THIS MAP. THE FINAL MAPIS APPROVEDANT ONLYSION DIRECTOR OF PILANNING REVISED STATU 'ES 278.471 THRC	WITHEL MOSS MEETS ALL APPLICABLE STATUTES, ORDINANCES AND CODE ONFORMANCE WITH THE TENTATIVE MAP AND ITS CONDITIONS WHICH ARE REFERENCE, AND THOSE CONDITIONS HAVE BEEN BATISHED POR RECORDATION ACCEPTED THIS
THE FINAL PARCEL MAP CASE NO PROVISIONS, IS IN SUBSTIANTIAL I INCORPORATED HEREONISY THIS THIS MAP. THE FINAL MAPIS APPROVEDANT ONLYSION DIRECTOR OF PILANNING REVISED STATU 'ES 278.471 THRC	WITHEL MOSS MEETS ALL APPLICABLE STATUTES, ORDINANCES AND CODE ONFORMANCE WITH THE TENTATIVE MAP AND ITS CONDITIONS WHICH ARE REFERENCE, AND THOSE CONDITIONS HAVE BEEN BATISHED POR RECORDATION ACCEPTED THIS
THE FINAL PARCEL MAP CASE NO PROVISIONS, IS IN SUBSTIANTIAL I INCORPORATED HEREONISY THIS THIS MAP. THE FINAL MAPIS APPROVEDANT ONLYSION DIRECTOR OF PILANNING REVISED STATU 'ES 278.471 THRC	WITHEL MOSS MEETS ALL APPLICABLE STATUTES, ORDINANCES AND CODE ONFORMANCE WITH THE TENTATIVE MAP AND ITS CONDITIONS WHICH ARE REFERENCE, AND THOSE CONDITIONS HAVE BEEN BATISHED POR RECORDATION ACCEPTED THIS
THE FINAL PARCEL MAP CASE NO PROVISIONS, IS IN SUBSTIANTIAL I INCORPORATED HEREONISY THIS THIS MAP. THE FINAL MAPIS APPROVEDANT ONLYSION DIRECTOR OF PILANNING REVISED STATU 'ES 278.471 THRC	WITHEL MOSS MEETS ALL APPLICABLE STATUTES, ORDINANCES AND CODE ONFORMANCE WITH THE TENTATIVE MAP AND ITS CONDITIONS WHICH ARE REFERENCE, AND THOSE CONDITIONS HAVE BEEN BATISHED POR RECORDATION ACCEPTED THIS
THE FINAL PARCEL MAP CASE NO PROVISIONS, IS IN SUBSTANTIAL INCORPORATED HE RECONST THIS THIS MAP. THIS MAP IN THE FINAL MAPIS APPROVEDANT DIVISION DRECTOR OF PLANNING REVISED STATU TES 278.471 THRC BY RELLY MULLIN. TIS OBJECTOR OF PLANNING & BR	WIPM21-0002 MEETS ALL APPLICABLE STATUTES, ORDINANCES AND CODE ONFORMACE WITH THE TEXTIATIVE MAP AND ITS CONDITIONS WHICH ARE REFERENCE, AND THOSE CONDITIONS HAVE BEEN SATISFIED FOR RECORDATION AND THE SEEN SATISFIED FOR RECORDATION ACCEPTED THE
THE FINAL PARCEL MAP CASE NO PROVISIONS, IS IN SUBSTANTIAL INCORPORATED HE RECONST THIS THIS MAP. THIS MAP IN THE FINAL MAPIS APPROVEDANT DIVISION DRECTOR OF PLANNING REVISED STATU TES 278.471 THRC BY RELLY MULLIN. TIS OBJECTOR OF PLANNING & BR	WITHEL MOSS MEETS ALL APPLICABLE STATUTES, ORDINANCES AND CODE ONFORMANCE WITH THE TENTATIVE MAP AND ITS CONDITIONS WHICH ARE REFERENCE, AND THOSE CONDITIONS HAVE BEEN BATISHED POR RECORDATION ACCEPTED THIS
THE FINAL PARCEL MAP CASE NO PROVISIONS, IS IN SUBSTANTIAL INCORPORATE OF PROVISIONS, IS IN SUBSTANTIAL INCORPORATE OF PROVISIONS, IS IN SUBSTANTIAL INCORPORATE OF PROVISION OF PROTOCOLOGY OF PLANNING REVISED STATU IS 278,471 THRC DIRECTOR OF PLANNING & BITTLE COMPANION OF PLANN	WIPML-MOZ MEETS ALL APPLICABLE STATUTES, ORDINANCES AND CODE ONFORMACE WITH THE TENTATIVE MAY AND ITS CONDITIONS WHICH ARE REFERENCE, AND THOSE CONDITIONS HAVE BEEN SATISFIED FOR RECORDATION ACCEPTED THIS
THE FINAL PARCEL MAP CASE NO PROVISIONS, IS IN SUBSTANTIAL INCORPORATE OF PROVISIONS, IS IN SUBSTANTIAL INCORPORATE OF PROVISIONS, IS IN SUBSTANTIAL INCORPORATE OF PROVISION OF PROTOCOLOGY OF PLANNING REVISED STATU IS 278,471 THRC DIRECTOR OF PLANNING & BITTLE COMPANION OF PLANN	WITHOUT MEETS ALL APPLICABLE STATUTES, ORDINANCES AND CODE ONFORMANCE WITH THE TENTATIVE MAP AND ITS CONDITIONS WHICH ARE REFERENCE, AND THISSE CONDITIONS HAVE BEEN SATISFIED FOR RECORDATIO REFERENCE, AND THISSE CONDITIONS HAVE BEEN SATISFIED FOR RECORDATIO ACCEPTED THIS



UTILITY COMPANY CERTIFICATES

THE UTILITY EASEMENTS SHOWN ON THIS PLAT HAVE BEEN CHECKED, ACCEPTED, AND APPROVED BY THE

BY:		
ITS:		-
CHARTER COMMUNIC	ATIONS	DATE
ву		
ms:		
NEWADA BELL TELEPI	HONE COMPANY DEIA ATRT NEVADA	DATE
BY:		
ITS.		
STATE OF		
COUNTYOF	} ss:	
NOTARY PUBLIC, PER KNOWN BY ME TO BE INSTRUMENT WHO AC AUTHORIZED CAPACT	THE PERSONS WHOSE NAME IS SUBSCRIFT KNOWLEDGED THAT THEY EXECUTED TH TY AND THAT BY THEIR SIGNATURE ON TH	E SAME IN THEIR IE INSTRUMENT THE PERSON.
NOTARY PUBLIC, PER KNOWN BY ME TO BE INSTRUMENT WHO AC AUTHORIZED CAPACT	SONALLY APPEARED THE PERSONS WHOSE NAME IS SUBSCRII KNOWLEDGED THAT THEY EXECUTED TH TY AND THAT BY THEIR SIGNATURE ON THE HALF OF WHICH THE PERSON ACTED, EX	BED TO THE ABOVE E SAME IN THEIR IE INSTRUMENT THE PERSON.
NOTARY PUBLIC, PER KNOWN BY ME TO BE INSTRUMENT WHO AC AUTHORIZED CAPACT OR THE ENTITY ON BE	SONALLY APPEARED THE PERSON WHOSE NAME IS SUBSCRII KNOWLEGGED THAT THEY EXECUTED TH TY AND THAT BY THEN SCANTIZE ON THE HALF OF WHICH THE PERSON ACTED, EX NO OFFICIAL SEAL:	BED TO THE ABOVE E SAME IN THEIR IE INSTRUMENT THE PERSON.
NOTARY PUBLIC, PER KNOWN BY ME TO BE INSTRUMENT WHO AC AUTHORIZED CAPACT OR THE ENTITY ON BE WITNESS MY HAND AI	SONALLY APPEARED THE PERSONS WHOSE NAME IS SUBSCRII KNOWLEDGED THAT THEY EXECUTED TH TY AND THAT BY THEIR SIGNATURE ON THE HALF OF WHICH THE PERSON ACTED, EX	BED TO THE ABOVE E SAME IN THEIR IE INSTRUMENT THE PERSON.
NOTARY PUBLIC, PER NOTARY PUBLIC, PER NOTARY BAND STATE OF COUNTY OF NOTARY PUBLIC, PER N	SONALTY APPEARSO HE PERSONS WHOSE NAME IS SUBSCRIPT HE PERSONS WHOSE NAME IS SUBSCRIPT HE PERSONS WHOSE NAME IS SUBSCRIPT HE PERSON HE PERSONAUTIES ONT- HALE OF WHICH SENAUTIES ONT- HALE ONT- HALE OF WHICH SENAUTIES ONT- HALE OF WHICH SENAUTIES ONT- HALE ONT- HALE OF WHICH SENAUTIES ONT- HALE ONT- HALE OF WHICH SENAUTIES ONT- HALE ON	BED TO THE ABOVE E BAME IN THEIR PERSON, ED'TED THE INSTRUMENT. EAR 2023, BEFOREME, A BED TO THE ABOUNDLY E BAME IN THEIR EBOON, ED TO THE ABOUNDLY E BAME IN THEIR E BAME IN THEIR E BAME IN THEIR E BESON, ET INSTRUMENT.
NOTARY PUBLIC, PER NOTARY PUBLIC, PER NOTARY BAND STATE OF COUNTY OF NOTARY PUBLIC, PER N	SONALLY APPEARSO HE PERSONS WHOSE NAME IS SUBSCRIPT HE PERSONS WHOSE NAME IS SUBSCRIPT HE PERSON SHOULD HE PERSON ACTED, EX NO OPPICIAL SEAL: SS.	BED TO THE ABOVE E BAME IN THEIR PERSON, ED'TED THE INSTRUMENT. EAR 2023, BEFOREME, A BED TO THE ABOUNDLY E BAME IN THEIR EBOON, ED TO THE ABOUNDLY E BAME IN THEIR E BAME IN THEIR E BAME IN THEIR E BESON, ET INSTRUMENT.
NOTARY PUBLIC, PER NOTHING TO BE NOTICED TO	SONALLY APPEARSO HE PERSONS WHOSE NAME IS SUBSCRIPT HE PERSONS WHOSE NAME IS SUBSCRIPT HE PERSON SHOULD HE PERSON ACTED, EX NO OPPICIAL SEAL: SS.	BED TO THE ABOVE E BAME IN THEIR PERSON, ED'TED THE INSTRUMENT. EAR 2023, BEFOREME, A BED TO THE ABOUNDLY E BAME IN THEIR EBOON, ED TO THE ABOUNDLY E BAME IN THEIR E BAME IN THEIR E BAME IN THEIR E BESON, ET INSTRUMENT.
NOTARY PUBLIC, PER NOWN BY ME TO BE NOSTRUMENT WHO APAC AUTHORIZED CAP OF THE ENTITY ON BE WETNESS MY HAND AI STATE OF COUNTY OF OUT THE NOTARY PUBLIC, PER NOTARY PUBLIC, PER NOTARY PUBLIC, PER NOTARY PUBLIC, PER NOSTRUMENT WHO APAC AUTHORIZED CAP OR THE ENTITY ON BE	SONALLY APPEARSO HE PERSONS WHOSE NAME IS SUBSCRIPT HE PERSONS WHOSE NAME IS SUBSCRIPT HE PERSON SHOULD HE PERSON ACTED, EX NO OPPICIAL SEAL: SS.	BED TO THE ABOVE E BAME IN THEIR PERSON, ED'TED THE INSTRUMENT. EAR 2023, BEFOREME, A BED TO THE ABOUNDLY E BAME IN THEIR EBOON, ED TO THE ABOUNDLY E BAME IN THEIR E BAME IN THEIR E BAME IN THEIR E BESON, ET INSTRUMENT.
NOTARY PUBLIC PER NOWN BY ME TO BE AUTHORIZED CAPACT OR THE ENTITY OF STATE OF COUNTY OF NOT HIS NOTARY PUBLIC PER NOTAR	SONALLY APPEARSO THE PERSONS WHOSE NAME IS SUSCENITE PERSONAUTER. BY AND THAT BY THEIR SCINATURE ONT-PHALE OF WHIGH SEALS. SS DAY OF	EED TO THE ABOVE SE SAME IN THESE SAME IN THE SEASON, CO. E. THE INSTRUMENT. EARL 2023, BEFOREME, A BEFOREME, A BEFOREME A BENGONALLY BE OF THE ABOVE SAME IN THE ABOVE SAME
NOTARY PUBLIC, PER NOWN IS WE TO BE AUTHORIZED CAPACT OR THE ENTITY OR STATE OF COUNTYOF ON THIS PUBLIC PER NOTAMINE THE OR AUTHORIZED CAPACT OR OTHER ON THIS PUBLIC PER NOTAMINE THE TO BE AUTHORIZED CAPACT OR OTHER OTHER STATE OF OUTHIS	SONALT APPEARED THE PERSONS WHOSE NAME IS SUBSCRIP MOVED THE PERSON SHOULD BE AND THE PERSON ACTED, EX MO OFFICIAL SEAL: SS DAY OF INTHE Y SONALT APPEARED INTHE Y INTHE Y NAME OF WHICH THE RISINATURE DITA INTHE Y NAME OF THE PERSON ACTED, EX DAY OF INTHE Y AND THE PERSON ACTED, EX AND OFFICIAL SEAL: SS SS SS SS SS SS SS SS SS	BET OT DIE ABOVE SE MISH THE ER STRUMENT E NISTRUMENT LE STRUMENT BET OT HE INSTRUMENT BEAR 2023, BEFOREME, A PERSONALLY BET OT DIE ABOVE SEMEN THERE SAMEN THERE LOUIS DIE HISTRUMENT BET OT DIE ABOVE BUT OT DIE ABOVE

SURVEYOR'S CERTIFICATE

I, JOHN A GOMEZ, A PROFESSIONAL LAND SURVEYOR LICENSED IN THE STATE OF NEVADA, AS AGENT FOR LUMOS AND ASSOCIATES, INC., CERTIFY THAT:

1) THIS PLAT REPRESENTS THE RESULTS OF A SURVEY CONDUCTED UNDER MY DIRECT SUPERVISION AT THE INSTANCE OF LINDA BURDICK.

2) THE LANDS SURVEYED LIE WITHIN A PORTION OF THE SWI/4 OF THE NWI/4 OF SECTION 11, T,16N, R.19E, M.D.M., AND THE SURVEY WAS COMPLETED ON JANUARY 22, 2021.

3) THIS PLAT COMPLIES WITH THE APPLICABLE STATE STATUTES AND ANY LOCAL ORDINANCES IN EFFECT ON THE DATE THAT THE GOVERNING BODY GAVE ITS FINAL APPROVAL.

4) THE MONUMENTS DEPICTED ON THE PLAT ARE OF THE CHARACTER SHOWN, OCCUPY THE POSITIONS INDICATED

GREGORY S. PHILLIPS, P.L.S. 17616



DISTRICT BOARD OF HEALTH CERTIFICATE

THIS MAP IS APPROVED BY THE WASHOE COUNTY DISTRICT BOARD OF HEALTH. THIS APPROVALCONCERNS SEWAGE DISPOSAL, WATER POLLUTION, WATER QUALITY, AND WATER SUPPLY FACILITIES. THIS MAP HAS BEEN FOUND TO MEET ALL APPLICABLE REQUIREMENTS AND PROVISIONS OF THE ENVIRONMENTAL HEALTH SERVICES DIVISION OF THE WASHOE COUNTY HEALTH DISTRICT.

CONTRACTOR OF USALTY	DATE
	15.50

WATER & SEWER RESOURCES REQUIREMENTS

THE PROJECT/DEVELOPMENT DEPICTED ON THIS MAP IS IN CONFORMANCE WITH THE PROVISIONS OF ARTICLE 4220F WASHOECOUNTY CHAPTER 110 DEVELOPMENT CODE

/AHID BEHMARAM	DATE

TAX CERTIFICATE

THE UNDERSIGNED HEREBY CERTIFIES THAT ALL PROPERTY TAXES ON THE LAND FOR THE FISCAL YEAR HAVE BEEN PAID, AND THAT THE FULL AMOUNT OF ANY DEFERRED PROPERTY TAXES FOR THE CONVERSION OF THE PROPERTY FROM AGRICULTURAL USE HAS BEEN PAID PURSUANT TO NRS 361 A 265

AP.N.NO. 046-032-02; 046-032-04 & 046-032-05

LINDA JACOBS DATE

FOR ILLUSTRATION ONLY

PARCEL MAP

BOULDER CREEK ENTERPRISES

A MERGER & RESUBDIVISION OF PARCELS DESCRIBED IN DEED DOCUMENTS NO. 3017448 & 1989248

SITUATE WITHIN A PORTION OF THE SE 1/4 OF SECTION 34 SECTION 34 TOWNSHIP 18 NORTH, RANGE 20 EAST, M.D.M.



Drawn By ; DMS Sheet : 1 of 2 Job No. . 9103.003 Drawing No.: 9103003TPM

