

Parcel Map Review Committee Staff

<u>Report</u>

Meeting Date: August 11, 2022 Agenda Item: 7A

TENTATIVE PARCEL MAP CASE NUMBER: WTPM22-0010 (Bocks PM)

BRIEF SUMMARY OF REQUEST: Tentative parcel map dividing a 2.2-acre

parcel into 2 parcels.

STAFF PLANNER: Courtney Weiche, Senior Planner

Phone Number: 775.328.3608

E-mail: cweiche@washoecounty.gov

CASE DESCRIPTION

For hearing, discussion, and possible action to approve a tentative parcel map dividing a 2.2-acre parcel into 2 parcels of 52,307sf and 45,593sf.

Applicant / Owner: Michael Bocks

Location: 4955 Mount Rose Hwy.

APN: 150-212-03 Parcel Size: 2.35 acres

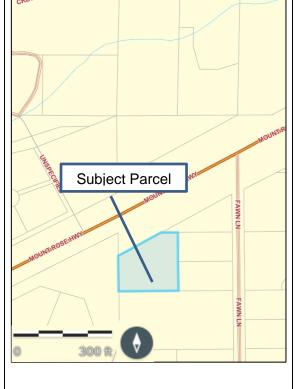
Master Plan: Suburban Residential Regulatory Zone: Low Density Suburban

Area Plan: Forest

Development Code: Authorized in Article 606,

Parcel Maps

Commission District: 2 – Commissioner Lucey



Vicinity Map

STAFF RECOMMENDATION

APPROVE APPROVE WITH CONDITIONS

DENY

POSSIBLE MOTION

I move that, after giving reasoned consideration to the information contained within the staff report and the information received during the public hearing, that the Washoe County Parcel Map Review Committee approve Parcel Map Case Number WTPM22-0010 for Michael P. & Kendall L. Bocks subject to the conditions of approval included as Exhibit A with the staff report, and make the determination that the following criteria is or will be adequately provided for pursuant to Washoe County Code, Section 110.606.30(e)(1).

(Motion with Findings on Page 8)

Staff Report Contents

Parcel Map	3
Vicinity Map	4
Tentative Parcel Map Evaluation	5
Development Information	5
Area Plan Evaluation	5
Reviewing Agencies	6
Recommendation	8
Motion	8
Appeal Process	9
Exhibits Contents	
Conditions of Approval	Exhibit A
Agency Comments	Exhibit B
Project Application	Exhibit C

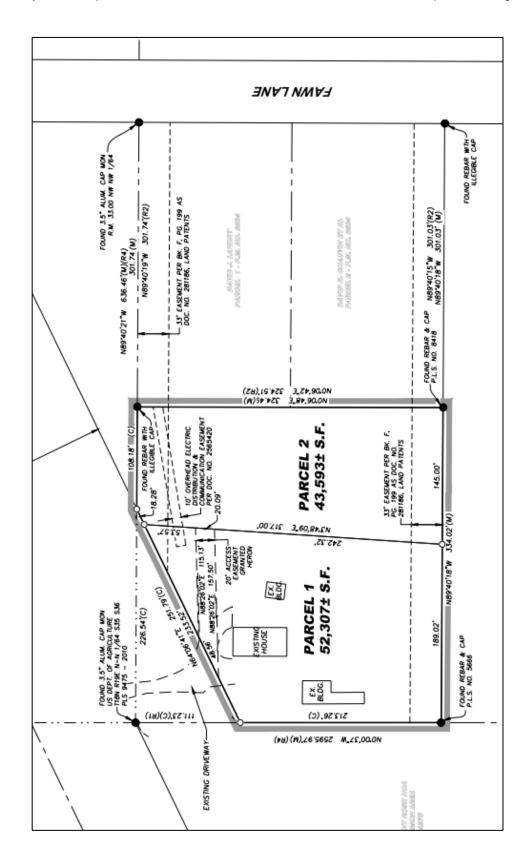
Parcel Map

The purpose of a parcel map is to allow for divisions of land into four lots or less, merger and redivision of existing lots, and common-interest communities consisting of four or fewer parcels pursuant to Washoe County Code Chapter 110, Article 606, Parcel Maps. A tentative parcel map must be submitted to the Planning and Building Division for the purpose of review prior to or concurrent with the final parcel map. Every tentative parcel map must be prepared by a professional land surveyor. The parcel map process exists to establish reasonable standards of design and procedures for dividing land in order to further the orderly layout and use of land and ensure proper legal descriptions and monumenting of divided land. Additionally, the process helps to safeguard the public health, safety and general welfare by establishing minimum standards of design and development for any land division platted in the unincorporated area of Washoe County. If the Washoe County Parcel Map Review Committee grants an approval of the tentative parcel map, that approval is subject to conditions of approval. Conditions of approval are requirements that may need to be completed during different stages of the proposed project. Those stages are typically:

- Prior to recordation of a final map.
- Prior to obtaining a final inspection and/or a certificate of occupancy on a structure.
- Prior to the issuance of a business license or other permits/licenses.
- Some conditions of approval are referred to as "operational conditions." These
 conditions must be continually complied with for the life of the project.

Within 22 months from the date of approval of the tentative parcel map, the applicant must file a final parcel map along with any required supporting materials with the Planning and Building Division and the County Engineer showing that all conditions imposed by the Washoe County Parcel Map Review Committee have been met. Approval or conditional approval of a tentative parcel map imposes no obligation on the part of the Director of the Planning and Building Division or the Washoe County Board of County Commissioners to approve the final parcel map or to accept any public dedication shown on the tentative or final parcel map. Failure to submit a complete final parcel map and pay the required fees within 22 months from the date of approval and record the map within the two year time period shall cease any further action on the map and shall render the tentative parcel map as expired.

The conditions of approval for Tentative Parcel Map Case Number WTPM22-0010 (Bocks) are attached to this staff report and will be included with the action order if approved by the Parcel Map Review Committee.



Site Plan

Tentative Parcel Map Evaluation

Requirement	Evaluation
Area Plan	Forest
TMSA	Inside TMSA
Regulatory Zone	Low Density Suburban (LDS)
Maximum Lot Potential	2
Number of Lots on Parcel Map	2
Minimum Lot Size Required	35,000sf
Minimum Lot Size on Parcel Map	43,953sf
Minimum Lot Width Required	120
Minimum Lot Width on Parcel Map	126
Development Suitability Map	Most suitable for development
Hydrographic Basin	Truckee Meadows Hydrographic Basin.

The tentative parcel map meets all minimum requirements for the Low Density Suburban (LDS) regulatory zone.

The proposed division of land is not a second or subsequent division of a parcel map approved within the last five years.

<u>Development Information</u> The subject parcel is developed with a single-family house and a detached accessory structure. The required setbacks for the Low Density Suburban (LDS) regulatory zone are 30 ft from the front and rear yard property lines and 12 ft from the side yard property lines. The single-family dwelling and all structures will meet the above-mentioned setbacks.

The subject parcel is not near any municipal, quasi-municipal or private water delivery infrastructure; therefore, resulting parcels will rely on individual domestic wells as their source of domestic water supply. Conditions of approval have been included to meet the Forest Area Plan requirements for new domestic wells.

Area Plan Evaluation

The subject parcel is located within the Forest Area Plan. The following is the pertinent Policies from the Area Plan:

Relevant Area Plan Policies Reviewed

Policy	Brief Policy Description	Complies	Condition of Approval
F.2.15	Densities must equal to or greater than one unit per acre for new parcels	Yes	No
F.17.3	Water rights shall be dedicated to Washoe County	Yes	Yes
F.18.2	New production wells for future development must not create water quality degradation	Yes	Yes

Reviewing Agencies

The following agencies/individuals received a copy of the project application for review and evaluation.

Agencies 🚚 1	Sent to Review	Responded	Provided Conditions	Contact
Environmental Protection	X			
NDF - Endangered Species	X			
NDOT (Transportation)	X			
NDOW (Wildlife)	X			
Washoe County Building & Safety	x			
Washoe County Engineering & Capital Projects	x	x	х	Matt Philumalee; mphilumalee@washoecounty.gov
Washoe County Planning & Building Director	x			
Washoe County Traffic	X			
Washoe County Water Resource Planning	x			
Washoe County Water Rights Manager	x	x	x	Timber Weiss; tweiss@washoecounty.gov
WCHD EMS	X			
WCHD Environmental Health	X			
TMFPD	X	X	X	Brittany Lemon; blemon@tmfd.us
Regional Transportation Commission (All Apps)	x			
Washoe-Storey Conservation District (All Apps)	x			
AT&T	Х			
NV Energy	Х			
Truckee Meadows Water Authority	x			

All conditions required by the contacted agencies can be found in Exhibit A, Conditions of Approval.

Staff Comment on Required Findings

WCC Section 110.606.30(e) requires that all of the following findings be made to the satisfaction of the Washoe County Parcel Map Review Committee before granting approval of the request. Staff has completed an analysis of the application and has determined that the proposal is in compliance with the required findings as follows:

- 1) General improvement considerations for all parcel maps including, but not limited to:
 - (i) Environmental and health laws and regulations concerning water and air pollution, the disposal of solid waste, facilities to supply water, community or public sewage disposal and, where applicable, individual systems for sewage disposal.

<u>Staff Comment</u>: Compliance with environmental and health laws and regulations concerning water and air pollution, the disposal of solid waste, facilities to supply water, community or public sewage disposal, and where applicable, individual systems for sewage disposal will be ensured, as appropriate, with the recordation of the map and/or upon development on each parcel of land. Conditions of approval include the

requirement for an approved and recorded "Affidavit of Relinquishment for Domestic Wells" by the Nevada State Engineer's office.

The application was reviewed by the appropriate agencies and no recommendation for denial was received.

- (ii) The availability of water which meets applicable health standards and is sufficient for the reasonably foreseeable needs of the parcels of land being created.
 - Staff Comment: Conditions of approval include the requirement for an approved and recorded "Affidavit of Relinquishment for Domestic Wells" by the Nevada State Engineer's office. Appropriate water rights must be acquired prior to final map approval per the conditions of approval.
- (iii) The availability and accessibility of utilities.
 - <u>Staff Comment</u>. Adequate utility infrastructure is available to the site as the subject property is surrounded by existing development.
- (iv) The availability and accessibility of public services such as schools, police and fire protection, transportation, recreation and parks.
 - <u>Staff Comment</u>. The proposed parcel map would create one additional lot, which is anticipated to have minimal impacts on local services. There are existing public services such as police and fire protection, transportation, recreation and parks available to the Forest Planning Area
- (v) Conformity with the zoning ordinances and master plan.
 - <u>Staff Comment</u>. The subject property has a regulatory zone of Low Density Suburban (LDS). The LDS zone allows one dwelling for every 35,000sf. The proposed map conforms to the relevant provisions of the Development Code and Master Plan.
- (vi) General conformity with the governing body's master plan of streets and highways.

 <u>Staff Comment</u>. The proposed division of land conforms with the applicable provisions of the Washoe County Development Code and Master Plan and with the regulatory zoning on the property. The subject site is located adjacent to existing paved accesses. No additional public street improvements are necessary to serve the proposed parcels.
- (vii) The effect of the proposed division of land on existing public streets and the need for new streets or highways to serve the parcels of land being created.
 - <u>Staff Comment</u>. The proposed division of land conforms with the applicable provisions of the Washoe County Development Code and Master Plan and with the regulatory zoning on the property. No new streets are proposed as part of this parcel map.
- (viii) Physical characteristics of the land such as floodplain, slope and soil.
 <u>Staff Comment</u>: The project area for division is identified as "most suitable for development.
- (ix) The recommendations and comments of those entities reviewing the tentative parcel map pursuant to NRS 278.330 and 278.348, inclusive.

- <u>Staff Comment</u>: These provisions of statute refer to the preparation of tentative maps. All recommended conditions of approval from the reviewing agencies have been included with the staff report.
- (x) The availability and accessibility of fire protection including, but not limited to, the availability and accessibility of water and services for the prevention and containment of fires including fires in wild lands.
 - <u>Staff Comment</u>: The application was reviewed by the Truckee Meadows Fire Protection District, and no recommendation for denial was received.
- (xi) Community antenna television (CATV) conduit and pull wire.
 - <u>Staff Comment</u>: The application was reviewed by the appropriate agencies, and no recommendation for denial was received. All appropriate easements shall be provided prior to approval of the final map.
- (xii) Recreation and trail easements.
 - Staff Comment: The application was reviewed by Washoe County Regional Parks and Open Space (Parks) staff, and no conditions or recommendation for denial were received.

Recommendation

After a thorough analysis and review, Parcel Map Case Number WTPM22-0010 is being recommended for approval with conditions. Staff offers the following motion for the Parcel Map Review Committee's consideration.

Motion

I move that, after giving reasoned consideration to the information contained within the staff report and the information received during the public meeting, that the Washoe County Parcel Map Review Committee approve Parcel Map Case Number WTPM22-0010 for Bocks, subject to the conditions of approval included as Exhibit A with the staff report, and make the determination that the following criteria is or will be adequately provided for pursuant to Washoe County Code, Section 110.606.30(e):

- 1) General improvement considerations for all parcel maps including, but not limited to:
 - (i) Environmental and health laws and regulations concerning water and air pollution, the disposal of solid waste, facilities to supply water, community or public sewage disposal and, where applicable, individual systems for sewage disposal.
 - (ii) The availability of water which meets applicable health standards and is sufficient for the reasonably foreseeable needs of the parcels of land being created.
 - (iii) The availability and accessibility of utilities.
 - (iv) The availability and accessibility of public services such as schools, police and fire protection, transportation, recreation and parks.
 - (v) Conformity with the zoning ordinances and master plan.
 - (vi) General conformity with the governing body's master plan of streets and highways.
 - (vii) The effect of the proposed division of land on existing public streets and the need for new streets or highways to serve the parcels of land being created.
 - (viii) Physical characteristics of the land such as floodplain, slope and soil.

- (ix) The recommendations and comments of those entities reviewing the tentative parcel map pursuant to NRS 278.330 and 278.348, inclusive.
- (x) The availability and accessibility of fire protection including, but not limited to, the availability and accessibility of water and services for the prevention and containment of fires including fires in wild lands.
- (xi) Community antenna television (CATV) conduit and pull wire.
- (xii) Recreation and trail easements.

Appeal Process

Parcel Map Review Committee action will be effective 10 calendar days after the written decision is filed with the Secretary to the Parcel Map Review Committee, unless the action is appealed to the Washoe County Board of County Commissioners, in which case the outcome of the appeal shall be determined by the Board of County Commissioners. Any appeal must be filed in writing within 10 calendar days from the date the written decision is filed with and signed by the Secretary of the Parcel Map Review Committee and mailed to the applicant.

Applicant/Property Owner: Michael P. Bocks

4955 Mount Rose Highway

Reno, NV 89511

Professional Consultant: Lumos & Associates, Inc.

John Gomez

jgomez@lumosinc.com

Other Persons: Dina Schnurbusch

dschnurbusch@lumosinc.com



Conditions of Approval

Tentative Parcel Map Case Number WTPM22-0010

The tentative parcel map approved under Parcel Map Case Number WTPM22-0010 shall be carried out in accordance with the conditions of approval granted by the Washoe County Parcel Map Review Committee on August 11, 2022. Conditions of approval are requirements placed on a permit or development by each reviewing agency. These conditions of approval may require submittal of documents, applications, fees, inspections, amendments to plans, and more. These conditions do not relieve the applicant of the obligation to obtain any other approvals and licenses from relevant authorities required under any other act or to abide by all other generally applicable codes, and neither these conditions nor the approval by the County of this project/use override or negate any other applicable restrictions on uses or development on the property.

<u>Unless otherwise specified</u>, all conditions related to the approval of this tentative parcel map shall be met or financial assurance must be provided to satisfy the conditions of approval prior to the recordation of a final parcel map. The agency responsible for determining compliance with a specific condition shall determine whether the condition must be fully completed or whether the applicant shall be offered the option of providing financial assurance. All agreements, easements, or other documentation required by these conditions shall have a copy filed with the County Engineer and the Planning and Building Division.

Compliance with the conditions of approval related to this tentative parcel map is the responsibility of the applicant, his/her successor in interest, and all owners, assignees, and occupants of the property and their successors in interest. Failure to comply with any of the conditions imposed in the approval of the tentative parcel map may result in the institution of revocation procedures.

Washoe County reserves the right to review and revise the conditions of approval related to this tentative parcel map should it be determined that a subsequent license or permit issued by Washoe County violates the intent of this approval.

For the purpose of conditions imposed by Washoe County, "may" is permissive and "shall" or "must" is mandatory.

Conditions of approval are usually complied with at different stages of the proposed project. Those stages are typically:

- Prior to recordation of a final map.
- Prior to obtaining a final inspection and/or a certificate of occupancy.
- Prior to the issuance of a business license or other permits/licenses.
- Some "conditions of approval" are referred to as "operational conditions." These conditions must be continually complied with for the life of the project.

The Washoe County Commission oversees many of the reviewing agencies/departments with the exception of the following agencies.

 The DISTRICT BOARD OF HEALTH, through the Washoe County Health District, has jurisdiction over all public health matters in the Health District. Any conditions set by the Health District must be appealed to the District Board of Health. FOLLOWING ARE CONDITIONS OF APPROVAL REQUIRED BY THE REVIEWING AGENCIES. EACH CONDITION MUST BE MET TO THE SATISFACTION OF THE ISSUING AGENCY.

Washoe County Planning and Building Division

1. The following conditions are requirements of the Planning and Building Division, which shall be responsible for determining compliance with these conditions.

Contact Name – Courtney Weiche, Senior Planner, 775.325.3608, cweiche@washoecounty.gov

- a. The applicant shall attach a copy of the action order approving this project to all permits and applications (including building permits) applied for as part of this tentative parcel map.
- b. The final map shall be in substantial compliance with all plans and documents submitted as part of this tentative parcel map application, and with any amendments imposed by the Parcel Map Review Committee. All documentation necessary to satisfy the conditions noted below shall accompany the final map when submitted to the County Engineer and the Planning and Building Division.
- c. The applicant shall comply with all the conditions of approval and shall submit a final map for signature by the Director of the Planning and Building Division within 22 months from the date of approval by the Parcel Map Review Committee. Each agency responsible for imposing conditions may determine whether its conditions must be fully completed or whether the applicant shall be offered the option of providing financial assurances as a means of assuring compliance.
- d. The final map shall contain the following jurat:

DIRECTOR OF PLANNING AND BUILDING CERTIFICATE

THE FINAL PARCEL MAP CASE NO. WTPM22-0010 MEETS ALL APPLICABLE STATUTES, ORDINANCES AND CODE PROVISIONS; IS IN SUBSTANTIAL CONFORMANCE WITH THE TENTATIVE MAP AND ITS CONDITIONS, WHICH ARE INCORPORATED HEREIN BY THIS REFERENCE, AND THOSE CONDITIONS HAVE BEEN SATISFIED FOR RECORDATION OF THIS MAP. THE OFFER(S) OF DEDICATION IS (ARE) REJECTED AT THIS TIME BUT WILL REMAIN OPEN IN ACCORDANCE WITH NEVADA REVISED STATUTES CHAPTER 278.

THIS FINAL MAP IS APPROVED AND ACCEPTED THIS DA	Y OF
, 20, BY THE DIRECTOR OF PLANNING	AND
BUILDINIG OF WASHOE COUNTY, NEVADA, IN ACCORDANCE	WITH
NEVADA REVISED STATUTES 278.471 THROUGH 278.4725.	

KELLY MULLIN, DIRECTOR, PLANNING AND BUILDING DIVISION

- e. The applicant shall provide verification to the Planning and Building Division that all conditions from the Truckee Meadows Fire Protection District have been satisfied.
- f. The applicant has indicated that the proposed improvements will not exceed the major grading thresholds that require a special use permit. If the final construction drawings for the map include grading that exceeds the *Major Grading Permit Thresholds* listed in

Article 438 Grading Standards, the applicant shall apply for a special use permit for grading; this approval may take up to three months to process. In addition, all related standards within the Washoe County Development Code shall be met on the construction drawings.

g. The approval for this tentative parcel map does not include improvements for driveways to building pads. Grading for access to building pads, if they exceed the criteria stated in the previous condition, shall require a special use permit.

Washoe County Engineering and Capital Projects

2. The following conditions are requirements of the Engineering and Capital Projects, which shall be responsible for determining compliance with these conditions.

Contact Name – Matthew Philumalee, PLS, 775.328.2315 mphilumalee@washoecounty.gov

- a. Comply with the conditions of the Washoe County technical check for this map.
- b. Dash all lines that are not a part of the division.
- c. Remove structures, trees, poles and hydrants from the map.
- d. Add the granting of the 20-foot access easement to the Owner's Certificate.
- e. All boundary corners must be set.
- f. Place a note on the map stating that the natural drainage will not be impeded.
- g. Add a note to the map stating: No habitable structures shall be located on a fault that was active during the Holocene Epoch of geological time.
- h. Add the following note to the map; "All properties, regardless if they are located within or outside of a FEMA designated flood zone, may be subject to flooding. The property owner is required to maintain all drainage easements and natural drainages and not perform or allow unpermitted and unapproved modifications to the property that may have detrimental impacts to surrounding properties to the property that may have detrimental impacts to surrounding properties.

Washoe County Water Rights Manager

3. The following conditions are requirements of the Engineering and Capital Projects, which shall be responsible for determining compliance with these conditions.

Contact Name – Timber Weiss, Licensed Engineer, 775.954.4626, tweiss@washoecounty.gov

- a. Washoe County code requires that the applicant for a parcel map with parcels served by an individual domestic well, to bring forth an approved and recorded "Affidavit of Relinquishment for Domestic Wells" by the Nevada State Engineer's office. The applicant shall complete the relinquishment process with the State Engineer's office and record the approved form with the County Recorder's office and submit a recorded copy to Washoe County as a pre-requisite to approval of their parcel map.
- b. The Relinquishment form is available at the following site: http://water.nv.gov/forms/forms09/Relinquishment09.pdf.
- c. Washoe County retains the authority to impose its own review and reject water rights which do not comply with Washoe County code and area plans. Therefore, a preview of

- water rights intended to support the project (prior to relinquishment process) will be helpful for both the applicant and Washoe County staff.
- d. The ground water rights subject to relinquishment may not be supplemental ground water which supplement primary surface water rights.
- e. The amount of water rights necessary is 2.00 acre-feet of ground water rights per newly created parcel. The original parcel is deemed exempt from the relinquishment process. In the way of an example, if one parcel is subdivided into a total of 4, there are 3 newly created parcels and one existing or remains thereof. This parcel map will create 1 newly created parcel which will require the relinquishment of 2.00 acre-feet of ground water rights.
- f. The water rights must be in good standing with the State of Nevada, with current title. The water rights must be from the same hydrographic basin as the lands subject to the parcel map and comply with the appropriate area plan.
- g. A copy of the approved Affidavit of Relinquishment for Domestic Wells must be submitted to tweiss@washoecounty.gov prior to approval of the parcel map.

Truckee Meadows Fire Protection District

4. The following condition is a requirement of the Truckee Meadows Fire Protection District, which shall be responsible for determining compliance with this condition.

Contact Name – Brittany Lemon, Fire Captain, 775.326.6079, blemon@tmfpd.us

a. This project shall meet and comply with all requirements of currently adopted TMFPD fire codes, ordinances, and standards at the time of construction to include infrastructure for fire apparatus access roads and water supply. https://tmfpd.us/fire-code/

*** End of Conditions ***





INTEROFFICE MEMORANDUM

PARCEL MAP REVIEW

DATE: June 17, 2022

TO: Courtney Weiche, Planner - Department of Community Services

FROM: Matthew Philumalee, PLS, Engineering and Capital Projects Division

SUBJECT: Parcel Map for: MICHAEL AND KENDALL BOCKS

Parcel Map Case No.: WTPM22-0010

APN: 150-212-03

Review Date: 6/15/2022

The Engineering and Capital Projects Division has reviewed the subject parcel map and the following conditions must be successfully completed prior to final approval of this application by the Division.

- 1. Comply with the conditions of the Washoe County technical check for this map.
- 2. Dash all lines that are not a part of the division.
- 3. Remove structures, trees, poles and hydrants from the map.
- 4. Add the granting of the 20-foot access easement to the Owner's Certificate.
- 5. All boundary corners must be set.
- 6. Place a note on the map stating that the natural drainage will not be impeded.
- 7. Add a note to the map stating: No habitable structures shall be located on a fault that was active during the Holocene Epoch of geological time.
- 8. Add the following note to the map; "All properties, regardless if they are located within or outside of a FEMA designated flood zone, may be subject to flooding. The property owner is required to maintain all drainage easements and natural drainages and not perform or allow unpermitted and unapproved modifications to the property that may have detrimental impacts to surrounding properties."







WASHOE COUNTY

COMMUNITY SERVICES INTEGRITY COMMUNICATION SERVICE

1001 E. 9th Street Reno, Nevada 89512 Phone: (775) 328-3600

Fax: (775) 328-3699

June 14, 2022

TO: Courtney Weiche, Senior Planner, CSD, Planning & Development Division

FROM: Timber Weiss, Licensed Engineer, CSD

SUBJECT: Tentative Parcel Map Case Number WTPM22-0010 (Bocks)

Project description:

The applicant is proposing to approve a tentative parcel map dividing a 2.2-acre parcel into 2 parcels of 52,307 sf and 45,593 sf.

The property is located at 4955 Mount Rose Highway, Assessor's Parcel Number: 150-212-03.

The Community Services Department (CSD) recommends approval of this project with the following Water Rights conditions:

- 1) The subject parcel is not near any municipal, quasi-municipal or private water delivery infrastructure; therefore, resulting parcels will rely on Individual Domestic wells as their source of domestic water supply.
- 2) Washoe County code requires that the applicant for a parcel map with parcels served by an individual domestic well, to bring forth an approved and recorded "<u>Affidavit of Relinquishment for Domestic Wells</u>" by the Nevada State Engineer's office. The applicant shall complete the relinquishment process with the State Engineer's office and record the approved form with the County Recorder's office and submit a recorded copy to Washoe County as a pre-requisite to approval of their parcel map.
- 3) The Relinquishment form is available at the following site: http://water.nv.gov/forms/forms09/Relinquishment09.pdf
- 4) Washoe County retains the authority to impose its own review and reject water rights which do not comply with Washoe County code and area plans. *Therefore, a preview of water rights intended to support the project (prior to relinquishment process) will be helpful for both the applicant and Washoe County staff.*
- 5) The ground water rights subject to relinquishment MAY NOT be supplemental ground water which supplement primary surface water rights.





WASHOE COUNTY

COMMUNITY SERVICES INTEGRITY COMMUNICATION SERVICE

1001 E. 9th Street Reno, Nevada 89512 Phone: (775) 328-3600 Fax: (775) 328-3699

- 6) The amount of water rights necessary is 2.00 acre-feet of ground water rights per newly created parcel. The original parcel is deemed exempt from the relinquishment process. In the way of an example, if one parcel is subdivided into a total of 4, there are 3 newly created parcels and one existing or remains thereof. This parcel map will create 1 newly created parcel which will require the relinquishment of 2.00 acre-feet of ground water rights
- 7) The water rights must be in good standing with the State of Nevada, with current title. The water rights must be from the same hydrographic basin as the lands subject to the parcel map and comply with the appropriate area plan.

A copy of the approved Affidavit of Relinquishment for Domestic Wells must be submitted to tweiss@washoecounty.gov prior to approval of the parcel map.



From: Lemon, Brittany
To: Weiche, Courtney
Cc: Way, Dale

Subject: WTPM22-0010 (Bocks) Conditions of Approval **Date:** Monday, June 27, 2022 12:39:31 PM

Attachments: <u>image001.png</u>

Hi Courtney,

"This project shall meet and comply with all requirements of currently adopted TMFPD fire codes, ordinances, and standards at the time of construction to include infrastructure for fire apparatus access roads and water supply."

https://tmfpd.us/fire-code/.

Thank you.

Brittany Lemon

Fire Captain - Fire Prevention | Truckee Meadows Fire & Rescue

blemon@tmfpd.us | Office: 775.326.6079 | Cell: 775.379.0584

3663 Barron Way, Reno, NV 89511



[&]quot;Committed to excellence, service, and the protection of life and property in our community"

Tentative Parcel Map

Washoe County Code (WCC) Chapter 110, Article 606, Tentative Parcel Map, prescribes the requirements for and waiver of, parcel maps. A parcel map shall be required for all subdivisions, merger, and re-subdivision of existing lots, and common-interest communities consisting of four (4) or fewer units. The Parcel Map Review Committee shall approve, conditionally approve, or deny the tentative parcel map within sixty (60) days of the date that the application is determined to be complete. See WCC 110.606, for further information.

Development Application Submittal Requirements

This sheet must accompany the original application and be signed by the Professional Land Surveyor.

- 1. Fees: See Master Fee Schedule. Bring payment with your application to Community Services Department (CSD). Make check payable to Washoe County. There may also be a fee due to the Engineering Department for Technical Plan Check.
- 2. Development Application: A completed Washoe County Development Application form.
- 3. **Owner Affidavit:** The Owner Affidavit must be signed and notarized by all owners of the property subject to the application request.
- 4. **Proof of Property Tax Payment:** The applicant must provide a written statement from the Washoe County Treasurer's Office indicating all property taxes for the current quarter of the fiscal year on the land have been paid.
- 5. Application Materials: The completed Tentative Parcel Map Application materials.
- 6. **Title Report:** A preliminary title report, with an effective date of no more than one hundred twenty (120) days of the submittal date, by a title company which provides the following information:
 - Name and address of property owners.
 - Legal description of property.
 - Description of all easements and/or deed restrictions.
 - Description of all liens against property.
 - Any covenants, conditions and restrictions (CC&Rs) that apply.

Submit Title Report with "Original Packet" only. You may be requested to provide additional copies, but do not include Title Report in other copies of the packet.

		pment Plan Specifications: (If the requirement is "Not Applicable," please check the boxing the requirement.)
Ø	a.	Map to be drawn using engineering scales (e.g. scale 1" = 100', 1" = 200', or 1" = 500' unless a prior approval is granted by the County Surveyor) showing all streets and ingress/egress to the property and must meet NRS standards as specified in NRS 278.466.
Ø	b.	Property boundary lines, distances and bearings.
	c.	Contours at five (5) foot intervals or two (2) foot intervals where, in the opinion of the County Engineer, topography is a major factor in the development.
	d.	The cross sections of all right-of-ways, streets, alleys or private access ways within the proposed development, proposed name and approximate grade of each, and approximate radius of all curves and diameter of each cul-de-sac.
Ø	e.	The width and approximate location of all existing or proposed easements, whether public or private, for roads, drainage, sewers, irrigation, or public utility purposes.
	f.	If any portion of the land within the boundary of the development is subject to inundation or storm water overflow, as shown on the adopted Federal Emergency Management Agency's Flood Boundary and Floodway Maps, that fact and the land so affected shall be clearly

7.

shown on the map by a prominent note on each sheet, as well as width and direction of flow of each water course within the boundaries of the development.

- g. The location and outline to scale of each existing building or structure that is not to be moved in the development.
- 🗹 h. Existing roads, trails or rights-of-way within the development shall be designated on the map.
- i. Vicinity map showing the proposed development in relation to the surrounding area.
- j. Date, north arrow, scale, and number of each sheet in relation to the total number of sheets.
- k. Location of snow storage areas sufficient to handle snow removed from public and private streets, if applicable.
- ☐ I. All known areas of potential hazard including, but not limited to, earth slide areas, avalanche areas or otherwise hazardous slopes, shall be clearly designated on the map. Additionally, active fault lines (post-Holocene) shall be delineated on the map.
- 8. **Street Names:** A completed "Request to Reserve New Street Name(s)" form (included in application packet). Please print all street names on the Tentative Map. Note whether they are existing or proposed.
- 9. Packets: Four (4) packets and a flash drive any digital documents need to have a resolution of 300 dpi. One (1) packet must be labeled "Original" and contain a signed and notarized Owner Affidavit. Each packet shall include an 8.5" x 11" reduction of any large format sheets included in the application. These materials must be readable. Labeling on these reproductions should be no smaller than 8 point on the 8½ x 11" display. Each packet shall include: one (1) 8.5" x 11" reduction of any applicable site plan, development plan, and/or application map. Large format sheets should be included in a slide pocket(s). Any specialized reports identified above shall be included as attachments or appendices and be annotated as such.

Notes:

- Application and map submittals must comply with all specific criteria as established in the Washoe County Development Code and/or the Nevada Revised Statutes.
- (ii) Based on the specific nature of the development request, Washoe County reserves the right to specify additional submittal packets, additional information and/or specialized studies to clarify the potential impacts and potential conditions of development to minimize or mitigate impacts resulting from the project. No application shall be processed until the information necessary to review and evaluate the proposed project is deemed complete by the Director of Planning and Building.
- (iii) All oversized maps and plans must be folded to a 9" x 12" size.

I hereby certify, to the best of my knowledge,, all information contained in this application is correct and meets all Washoe County Development Code requirements.

Professional Land Surveyor

Washoe County Development Application

Your entire application is a public record. If you have a concern about releasing personal information, please contact Planning and Building staff at 775.328.6100.

Project Information		Staff Assigned Case No.:		
Project Name: Parcel Map Michael & Kendall Bocks				
Project A tentative parcel map for Washoe County A.P.N. 150-2 Description: 2.20 acre parcel into two parcels, the smallest being 43			2-003 to split one 3 sf.	
Project Address: 4955 Mount Rose	e Highway			
Project Area (acres or square fe	et); 2.20 acres			
Project Location (with point of re	eference to major cross	streets AND area locator):		
Mount Rose High	nway & 440	'+/- west of Fawn	Lane	
Assessor's Parcel No.(s):	Parcel Acreage:	Assessor's Parcel No.(s):	Parcel Acreage:	
150-212-03	2.20 Ac.			
Indicate any previous Washo Case No.(s). Unknown	oe County approval	s associated with this applica	tion:	
	ormation (attach	additional sheets if neces	sary)	
Property Owner:		Professional Consultant:		
Name: Michael P. Bocks		Name: Lumos & Associates, Inc.		
Address: 4955 Mount Rose Highwa	у	Address: 9222 Prototype Drive		
Reno, NV	Zip: 89511	Reno, NV	Zip: 89521	
Phone:	Fax:	Phone: 775.827.6111	Fax:	
Email:		Email: jgomez@lumosinc.com		
Cell:	Other:	Cell:	Other:	
Contact Person:		Contact Person: John Gomez		
Applicant/Developer:		Other Persons to be Contacted:		
Name: Michael Bocks		Name: Dina Schnurbusch		
Address: 4955 Mount Rose Highwa	у	Address: 9222 Prototype Drive		
Reno, NV	Zip: 89511	Reno, NV	Zip: 89521	
Phone:	Fax:	Phone: 775.827.6111	Fax:	
Email:		Email: Dschnurbusch@lumosInc.com		
Cell: Other:		Cell: Other:		
Contact Person:		Contact Person:		
	For Office	use Only		
Date Received:	Initial:	Planning Area:		
County Commission District:		Master Plan Designation(s):		
CAB(s):		Regulatory Zoning(s):		

Tentative Parcel Map Application Supplemental Information

(All required information may be separately attached)

1.	What is the location (address or distance and direction from nearest intersection)?
	Mount Rose Highway & 440'+/- west of Fawn Lane

a. Please list the following:

APN of Parcel	Land Use Designation	Existing Acres
150-212-03	Single Family Residence	2.20 Ac.

2. Please describe the existing conditions, structures, and uses located at the site:

Single Family Residence with two accessory buildings

3. What are the proposed lot standards?

	Parcel 1	Parcel 2	Parcel 3	Parcel 4
Proposed Minimum Lot Area	52,307 sf	45, 593 sf		
Proposed Minimum Lot Width	189	145		

4. For parcel with split zoning what is the acreage/square footage of each zoning in the new parcels?

	Parcel 1	Parcel 2	Parcel 3	Parcel 4
Proposed Zoning Area				
Proposed Zoning Area				

5. Was the parcel or lot that is proposed for division created (recorded) within the last 5 years? (If yes, public review of the parcel map will be required. See Planning and Building staff for additional materials that are required to be submitted.)

☐ Yes	■ No

6. Utilities:

a. Sewer Service	
b. Electrical Service/Generator	
c. Water Service	Well

- 7. Please describe the source of the water facilities necessary to serve the proposed tentative parcel map:
 - a. Water System Type:

Individual wells		
Private water	Provider:	
Public water	Provider:	

I	b.	Availabl	e:								
		■ No	OW		1-3 yea	rs			3-5 years		5+ years
(c.	c. Washoe County Capital Improvements Program project?									
		☐ Ye	es					No			
8. \	Wh	at sewer	services a	re necess	ary to acc	commo	date t	he p	proposed tentative	parc	el map?
á	a.	Sewage	System T	уре:							
		■ Ind	dividual se	otic	,						
		☐ Pu	ıblic systen	n Prov	vider:						
k	Э.	Available	e:								
		No.	DW .		1-3 yeaı	rs			3-5 years		5+ years
C	3.	Washoe	County Ca	apital Impi	rovements	s Progra	am pr	ojed	et?		
		☐ Ye	es					No			
r	equ	ase indic uired: Permit#		pe and	quantity o	of wate				le sr	nould dedication be
		Certifica							e-feet per year e-feet per year		
		Surface							e-feet per year		
-		Other, #							e-feet per year		
a			those rights ent of Con						in the Division of	Wate	er Resources of the
d	les	cribe the		e proposa	I will have	e on the	e wet	land			elineation map and lands may require a
		Yes	☑ No	If yes,	include a	separa	ite set	t of	attachments and m	naps.	
У	es,	and this		ond parce	el map div	iding th					icant ridgelines?(I Development of the
		Yes	☑ No	If ves.	include a	separa	ite set	of:	attachments and m	naps.	
L			1			•				1	

12.	Does property contain geologic hazards such as active faults; hillside or mountainous areas; is it subject to avalanches, landslides, or flash floods; is it near a water body, stream, Significant Hydrologic Resource as defined in Article 418, or riparian area such as the Truckee River, and/or an area of groundwater recharge					
		Yes		No	If yes, include a separate set of attachments and maps.	
13.	Cour		elopm		I map involve common open space as defined in Article 408 of the Washoe de? (If so, please identify all proposed non-residential uses and all the open	
		Yes	Ø	No	If yes, include a separate set of attachments and maps.	
14.					osed, will the community be gated? If so, is a public trail system easement division?	
	Ther	e is an ex	xisting	gate		
15.					policies of the adopted area plan in which the project is located that require policies and how does the project comply.	
		Yes	Ø	No	If yes, include a separate set of attachments and maps.	
16.					area plan modifiers in the Development Code in which the project is located If so, which modifiers and how does the project comply?	
	n/a			······································		
17.					rticle 418, Significant Hydrologic Resources? If yes, please address Special ithin Section 110.418.30 in a separate attachment.	
		Yes		No	If yes, include a separate set of attachments and maps.	
Plas	350 C	omnlete	a tha	followi	Grading ng additional questions if the project anticipates grading that involves:	
(1) buil imp cub yard peri pro road drav for	Distudings orted oic ya ds to mane ject edway wings a spe	rbed and I and p rds of e exceeds design s and no cial use	rea e lands laced earth cavate hen s any n pla ot dis	xceedii caping l as fill to be i ed, whe structur of the n for r closed nit for	ng twenty-five thousand (25,000) square feet not covered by streets, in a special flood hazard area; (3) More than five thousand (5,000) imported and placed as fill; (4) More than one thousand (1,000) cubic either or not the earth will be exported from the property; or (5) If a re will be established over four and one-half (4.5) feet high. If your enabove criteria, you shall either provide a preliminary grading and eview OR if these criteria are exceeded with the final construction at the Tentative Parcel Map Application, you shall be required to apply grading and you will be delayed up to three months, if approved. material are you proposing to excavate on site?	

8

Property Owner Affidavit

Applicant Name: Michael P. Bocks
The receipt of this application at the time of submittal does not guarantee the application complies with all requirements of the Washoe County Development Code, the Washoe County Master Plan or the applicable area plan, the applicable regulatory zoning, or that the application is deemed complete and will be processed.
STATE OF NEVADA) COUNTY OF WASHOE)
Kendall L. Bocks
(please print name)
being duly sworn, depose and say that I am the owner* of the property or properties involved in this application as listed below and that the foregoing statements and answers herein contained and the information herewith submitted are in all respects complete, true, and correct to the best of my knowledge and belief. I understand that no assurance or guarantee can be given by members of Planning and Building.
(A separate Affidavit must be provided by each property owner named in the title report.)
Assessor Parcel Number(s): 150-212-03
Printed Name Kendall L. Becils
Signed_Kendale Bocks
Address 4955 MA-Rose Huy Rano, NV
Subscribed and sworn to before me this
day of April , Zozz (Notary Stamp)
Notary Public in and for said county and state My commission expires: My 10, 2025 ALLAN PADUA Notary Public State of Nevada Appt. No. 17-3708-2
My Appt. Expires July 10, 2025
*Owner refers to the following: (Please mark appropriate box.) Owner
□ Corporate Officer/Partner (Provide copy of record document indicating authority to sign.)
Power of Attorney (Provide copy of Power of Attorney.)
Owner Agent (Provide notarized letter from property owner giving legal authority to agent.)
Property Agent (Provide copy of record document indicating authority to sign.)
□ Letter from Government Agency with Stewardship

Property Owner Affidavit

Applicant Name: Michael P. Bocks

The receipt of this application at the time of submittal does not guarantee the application complies with all requirements of the Washoe County Development Code, the Washoe County Master Plan or the applicable area plan, the applicable regulatory zoning, or that the application is deemed complete and will be processed. STATE OF NEVADA COUNTY OF WASHOE (please print name)	
being duly sworn, depose and say that I am the owner* of the property or properties involved in this application as listed below and that the foregoing statements and answers herein contained and the information herewith submitted are in all respects complete, true, and correct to the best of my knowledge and belief. I understand that no assurance or guarantee can be given by members of Planning and Building. (A separate Affidavit must be provided by each property owner named in the title report.)	
Assessor Parcel Number(s): 150-212-03	
Printed Name Mchae (P. Bocks Signed	
Address 4957 MA. Rose Hwy Pen	10/1
Subscribed and sworn to before me this Z9 day of April (Notary Stamp)	13 6
Notary Public in and for said county and state My commission expires: My Commission expires:	
*Owner refers to the following: (Please mark appropriate box.)	
□ Owner	
Corporate Officer/Partner (Provide copy of record document indicating authority to sign.)	
Power of Attorney (Provide copy of Power of Attorney.)	
 Owner Agent (Provide notarized letter from property owner giving legal authority to agent.) Property Agent (Provide copy of record document indicating authority to sign.) 	
Property Agent (Provide copy of record document indicating authority to sign.)Letter from Government Agency with Stewardship	
a Lotter from Government Agency with otewardship	

Property Owner Affidavit

Applicant Name: Michael P. Bocks
The receipt of this application at the time of submittal does not guarantee the application complies with all requirements of the Washoe County Development Code, the Washoe County Master Plan or the applicable area plan, the applicable regulatory zoning, or that the application is deemed complete and will be processed.
STATE OF NEVADA)
COUNTY OF WASHOE)
MCHAECP. BOCKS Spencer W. Bocks &
(please print name)
being duly sworn, depose and say that I am the owner* of the property or properties involved in this application as listed below and that the foregoing statements and answers herein contained and the information herewith submitted are in all respects complete, true, and correct to the best of my knowledge and belief. I understand that no assurance or guarantee can be given by members of Planning and Building.
(A separate Affidavit must be provided by each property owner named in the title report.)
Assessor Parcel Number(s): 150-212-03
Printed Name Spencer W. Bocks
Signed Dime W. John
The Maria De Lana Para Aud
Address 2355 Warn or Lane. Peno, NV 8952
a dec
Subscribed and sworn to before me this
Washoe County, Nevada
Notary Public in and for said county and state Notary Public State of Nevada
My commission expires: July 10, 2025 Appt. No. 17-3708-2 My Appt. Expires July 10, 2025
*Owner refers to the following: (Please mark appropriate box.)
☐ Owner
☐ Corporate Officer/Partner (Provide copy of record document indicating authority to sign.)
□ Power of Attorney (Provide copy of Power of Attorney.)
 Owner Agent (Provide notarized letter from property owner giving legal authority to agent.)
☐ Property Agent (Provide copy of record document indicating authority to sign.)
□ Letter from Government Agency with Stewardship

OWNER'S CERTIFICATE

THIS IS TO CERTIFY THAT THE UNDERSIGNED, MICHAEL BOCKS & KENDALL BOCKS AND SPENSER W. BOCKS, ARE THE OWNERS OF THE TRACT OF LAND REPRESENTED ON THIS PLAT AND HAS CONSENTED TO THE PREPARATION AND RECORDATION OF THIS PLAT AND THAT THE SAME IS EXECUTED IN COMPLIANCE WITH AND SUBJECT TO THE PROVISIONS OF N.R.S. CHAPTER 278 AND 116, AND THAT HEREBY GRANTS TO ALL PUBLIC UTILITIES PERMANENT EASEMENTS SHOWN, TOGETHER WITH THE RIGHT OF ACCESS THERETO

MICHAEL P. BOCKS
OWNER

KENDALL L. BOCKS
OWNER

SPENSER W. BOCKS
TRUSTEE, SPENSER W. BOCKS LIVING TRUST

STATE OF
COUNTY OF
DAY OF
BEFORE ME, A NOTARY PUBLIC, PERSONALLY APPEARED MICHAEL

STATE OF _______ }s.

WITNESS MY HAND AND OFFICIAL SEAL:

WITNESS MY HAND AND OFFICIAL SEAL:

STATE OF _______ } ss.

ON THIS ______ DAY OF ______, IN THE YEAR 2022, BEFORE ME, A NOTARY PUBLIC, PERSONALLY APPEARED SPENCER W. BOCKS, PERSONALLY KNOWN BY ME TO BE THE PERSON WHOSE NAME IS SUBSCRIBED TO THE ABOVE INSTRUMENT WHO ACKNOWLEDGED THAT HE EXECUTED THE SAME IN HIS AUTHORIZED CAPACITY AND THAT BY HIS SIGNATURE ON THE INSTRUMENT, THE PERSON, OR THE ENTITY ON BEHALF OF WHICH THE PERSON ACTED, EXECUTED THE INSTRUMENT.

WITNESS MY HAND AND OFFICIAL SEAL:

TITLE COMPANY CERTIFICATE

SIGNATURE TITLE

BY:

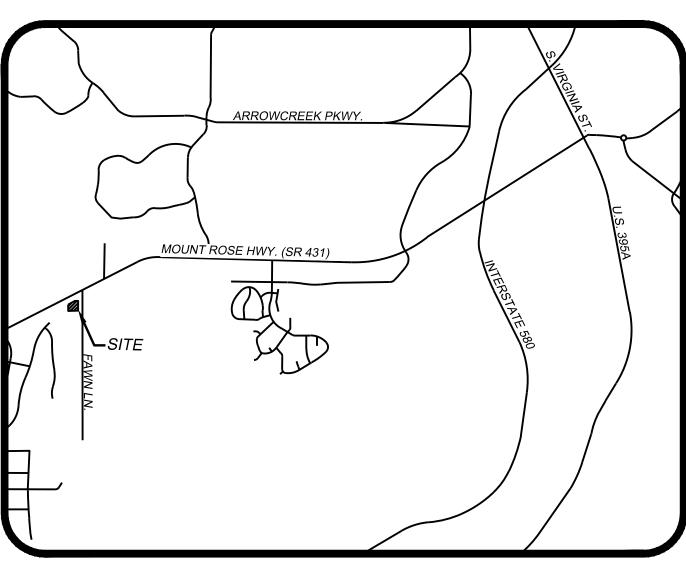
NAME / TITLE (PRINT)

SECURITY INTEREST HOLDERS CERTIFICATE

THIS IS TO CERTIFY THAT THE UNDERSIGNED, ______, AS TRUSTEE OF THE SPENCER W. BOCKS LIVING TRUST, RECORDED AS FILE NO. 4787035 ON FEBRUARY 12, 2018 IN THE OFFICIAL RECORDS OF WASHOE COUNTY, NEVADA CONSENTS TO THE PREPARATION AND RECORDATION OF THIS PLAT.

BY:

NAME/TITLE(PRINT):



VICINITY MAP

NOT TO SCALE

UTILITY COMPANY CERTIFICATES

THE UTILITY EASEMENTS SHOWN ON THIS PLAT HAVE BEEN CHECKED, ACCEPTED, APPROVED, REMISED, RELEASED, FOREVER RELINQUISHED OR RELOCATED BY THE UNDERSIGNED CABLE TV, PUBIC UTILITY COMPANIES AND TRUCKEE MEADOWS WATER AUTHORITY.

SIERRA PACIFIC POWER COMPANY DBA NV ENERGY	DATE
BY:	
ITS:	
TRUCKEE MEADOWS WATER AUTHORITY	DATE
BY:	
ITS:	
CHARTER COMMUNICATIONS	DATE
BY:	
ITS:	
NEVADA BELL TELEPHONE COMPANY DBA AT&T NEVADA	DATE
BY:	
ITS:	

SURVEYOR'S CERTIFICATE

I, JOHN A. GOMEZ, A PROFESSIONAL LAND SURVEYOR LICENSED IN THE STATE OF NEVADA, AS AGENT FOR LUMOS AND ASSOCIATES, INC., CERTIFY THAT:

1) THIS PLAT REPRESENTS THE RESULTS OF A SURVEY CONDUCTED UNDER MY DIRECT SUPERVISION AT THE INSTANCE OF MICHAEL BOCKS & KENDALL BOCKS.

2) THE LANDS SURVEYED LIE WITHIN THE NW 1/4 OF SECTION 36, T.18 N., R.19 E., M.D.M., AND THE SURVEY WAS COMPLETED ON OCTOBER 5, 2021.

3) THIS PLAT COMPLIES WITH THE APPLICABLE STATE STATUTES AND ANY LOCAL ORDINANCES IN EFFECT ON THE DATE THAT THE GOVERNING BODY GAVE ITS FINAL APPROVAL.

4) THE MONUMENTS DEPICTED ON THE PLAT ARE OF THE CHARTER SHOWN, OCCUPY THE POSITIONS INDICATED AND ARE OF SUFFICIENT NUMBER AND DURABILITY.

JOHN A. GOMEZ, P.L.S. NEVADA CERTIFICATE No. 20123

DISTRICT BOARD HEALTH CERTIFICATE

THIS MAP IS APPROVED BY THE WASHOE COUNTY DISTRICT BOARD OF HEALTH. THIS APPROVAL CONCERNS SEWAGE DISPOSAL, WATER POLLUTION, WATER QUALITY AND WATER SUPPLY FACILITIES. THIS MAP HAS BEEN FOUND TO MEET ALL APPLICABLE REQUIREMENTS AND PROVISIONS OF THE ENVIRONMENTAL HEALTH SERVICES DIVISION OF THE WASHOE COUNTY HEALTH DISTRICT.

BY: _____ DATE: ____ FOR THE DISTRICT BOARD OF HEALTH

WATER AND SEWER RESOURCE REQUIREMENTS

THIS PROJECT/DEVELOPMENT DEPICTED ON THIS MAP IS IN CONFORMANCE WITH THE PROVISIONS OF ARTICLE 422 OF WASHOE COUNTY CHAPTER 110 (DEVELOPMENT CODE)

WASHOE COUNTY COMMUNITY SERVICES DEPARTMENT

DATE:___

WASHOE COUNTY PLANNING AND BUILDING DIRECTOR'S CERTIFICATE

THE FINAL PARCEL MAP, CASE NO. ______, MEETS ALL APPLICABLE STATUTES, ORDINANCE AND CODE PROVISIONS; IS IN SUBSTANTIAL CONFORMANCE WITH THE TENTATIVE MAP AND ITS CONDITIONS, WHICH ARE INCORPORATED HEREIN BY THIS REFERENCE, AND THOSE CONDITIONS HAVE BEEN SATISFIED FOR RECORDATION OF THIS MAP.

THIS FINAL PARCEL MAP IS ACCEPTED FOR RECORDATION THIS ______ DAY OF _____,

20____ BY THE DIRECTOR OF PLANNING AND BUILDING OF WASHOE COUNTY, NEVADA IN ACCORDANCE
WITH N.R.S. 278.471 THROUGH 278.4725

BY: MOJRA HAUENSTEIN
TITLE: DIRECTOR, PLANNING AND BUILDING

TAX CERTIFICATE

THE UNDERSIGNED HEREBY CERTIFIES THAT ALL PROPERTY TAXES ON THE LAND SHOWN HEREON FOR THE FISCAL YEAR HAVE BEEN PAID AND THAT THE FULL AMOUNT OF ANY DEFERRED PROPERTY TAXES FOR THE CONVERSATION OF THE PROPERTY FROM AGRICULTURAL USE HAS BEEN PAID PURSUANT TO N.R.S. 361A.265.

WASHOE COUNTY TREASURER

BY: _____ DATE: _____

FILED No	
FEE:	
FILE FOR RECORD AT THE REQUEST OF LUMOS & ASSOCIATES, INC.	
ON THIS DAY OF	
2022, AT MINUTES PAST	
O'CLOCK <u>.M.</u> , OFFICIAL RECORDS OF WASHOE COUNTY, NEVADA.	WAS

KALIE M. WORK

DEPUTY

COUNTY RECORDER

A.P.N. 150-212-03

DEPUTY TREASURER

PARCEL MAP

FUR

MICHAEL & KENDALL BOCKS

A SUBDIVISION OF THAT CERTAIN PARCEL OF LAND DESCRIBED IN DOCUMENT NO. 4786791 SITUATE WITHIN A PORTION OF THE NW 1/4 OF SECTION 36 TOWNSHIP 18 NORTH, RANGE 19 EAST, M.D.M.

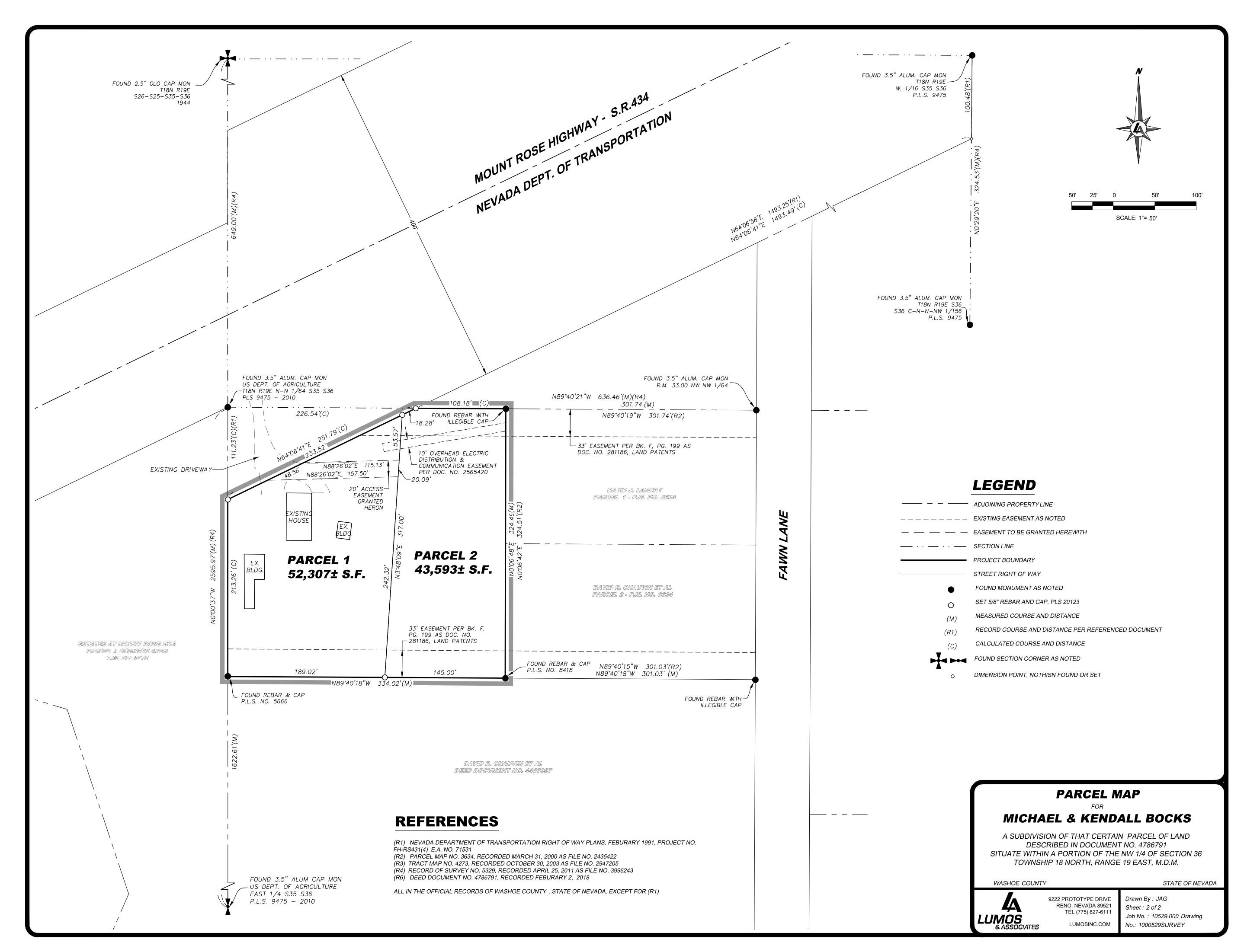
WASHOE COUNTY

STATE OF NEVADA

L LUMOS & ASSOCIATES

9222 PROTOTYPE DRIVE RENO, NEVADA 89521 TEL (775) 827-6111 LUMOSINC.COM

Drawn By: JAG
Sheet: 1 of 2
Job No.: 10529.000 Drawing
No.: 1000529SURVEY





Signature Title Company 5365 Reno Corporate Drive Suite 100 Reno, NV 89511 Phone:(775) 236-7200

Signature Title Company 5365 Reno Corporate Drive Suite 100 Reno, NV 89511

Date Prepared: September 17, 2021

PRELIMINARY REPORT

WFG Order Number: 1979203NV-A-STC

Agent File Number:

Seller(s): Michael Bocks and Kendall L. Bocks

Buyer(s): TBD TBD

Property: 4955 Mount Rose Highway, Reno, NV 89511

WFG National Title Insurance Company, is prepared to issue a title insurance policy, as of the effective date and in the form and amount shown on Schedule A, subject to the conditions, stipulations and exclusions from coverage appearing in the policy form and subject to the exceptions shown on Schedule B. This report is preliminary to the issuance of a policy of title insurance issued by **WFG National Title Insurance Company**, and shall become null and void unless a policy is issued and the full premium paid.

The printed Exceptions and Exclusions from the coverage of said Policy or Policies are set forth in Exhibit One attached. Copies of the Policy forms should be read. They are available from the office which issued this report. Please read the exceptions shown or referred to below and the exceptions and exclusions set forth in Exhibit One of this report carefully. The exceptions and exclusions are meant to provide you with notice of matters which are not covered under the terms of the title insurance policy and should be carefully considered.

This report is for the exclusive use of the person to whom it is addressed. Title insurance is conditioned on recordation of satisfactory instruments that establish the interests of the parties to be insured; until such recordation, the Company may cancel or revise this report for any reason.

Signature Title Company

Authorized Signature

SCHEDULE A

1. The effective date of this preliminary title report is 8:00 A.M. on August 6, 2021.

2. The policies and endorsements to be insured and the related charges are:

ALTA® HomeOwner's Policy (12-02-13)

Amount: TBD

Proposed Insured: Lender to Follow

ALTA® Ext Loan Policy (06-17-06) Amount: TBD

Proposed Insured: Lender to Follow

3. The estate or interest in the land hereinafter described or referred to covered by this report is:

Fee Simple

4. Title to said estate or interest at the date hereof is vested in:

Michael P. Bocks and Kendall L. Bocks, husband and wife and Spencer W. Bocks, as Trustee of the Spencer W. Bocks Living Trust, UTD January 15, 2018 all as joint tenants with the right of survivorship

view image

5. The land referred to in this report is situated in the County of Washoe, State of Nevada and is described as follows:

SEE EXHIBIT "A" ATTACHED HERETO AND MADE A PART HEREOF

EXHIBIT "A"

THE LAND REFERRED TO HEREIN BELOW IS SITUATED IN THE COUNTY OF WASHOE, STATE OF NEVADA, AND IS DESCRIBED AS FOLLOWS:

THE NORTHWEST QUARTER (NW 1/4) OF THE SOUTHWEST QUARTER (SW1/4) OF THE NORTHWEST QUARTER (NW 1/4) OF SECTION 36, TOWNSHIP 18 NORTH, RANGE 19 EAST, M.D.B.&M.

EXCEPTING ANY PORTION LYING WITHIN THE RIGHT OF WAY OF STATE HWY 431 (MT. ROSE HWY)

SITUATE IN THE COUNTY OF WASHOE, STATE OF NEVADA.

THIS BEING THE SAME PROPERTY CONVEYED TO MICHAEL P. BOCKS AND KENDALL L. BOCKS, HUSBAND AND WIFE AND SPENCER W. BOCKS AS TRUSTEE OF THE SPENCER W. BOCKS LIVING TRUST, UTD JANUARY 15, 2018 ALL AS JOINT TENANTS WITH THE RIGHT OF SURVIVORSHIP BY DEED FROM RAYMOND K. RUGG AND ILANA K. RUGG, HUSBAND AND WIFE AS JOINT TENANTS WITH RIGHT OF SURVIVORSHIP DATED FEBRUARY 7, 2018 AND RECORDED FEBRUARY 9, 2018 UNDER 4786791 OF THE WASHOE COUNTY, NV RECORDER'S OFFICE.

Assessor's Parcel No.: 150-212-03

SCHEDULE B

GENERAL EXCEPTIONS

- Taxes or assessments which are not shown as existing liens by the records of any taxing authority that levies
 taxes or assessments on real property or by the public records; proceedings by a public agency which may
 result in taxes or assessments, or notices of such proceedings, whether or not shown by the records of such
 agency or by the public records.
- 2. Any facts, rights, interests or claims which are not shown by the public records but which could be ascertained by an inspection of the land or by making inquiry of persons in possession thereof.
- 3. Easements, liens or encumbrances, or claims thereof, which are not shown by the public records.
- 4. Discrepancies, conflicts in boundary lines, shortage in area, encroachments, or any other facts which a correct survey would disclose, and which are not shown by the public records.
- 5. Unpatented mining claims; (b) reservations or exceptions in patents or in Acts authorizing the issuance thereof; (c) water rights, claims or title to water; whether or not the aforementioned matters excepted are shown by the public records.
- 6. Any lien, or right to a lien, for services, labor, material or equipment heretofore or hereafter furnished, imposed by law and not shown by the public records.

NOTE: If the ALTA Homeowners Policy and/or an ALTA Extended Loan Policy is requested by the insured, the Exceptions listed above as 1 through 6 will not be shown.

7. General and Special State, County and/or City Property Taxes for the fiscal year 2021, as follows:

Assessor's Parcel No.: 150-212-03
District Number: 4000
Total: \$2,127.39

First Installment: \$533.35, due August 16, 2021, Paid Second Installment: \$531.35, due October 4, 2021, Due Third Installment: \$531.35, due January 3, 2022, Due Fourth Installment: \$531.34, due March 7, 2022, Due

Land Value: \$52,888.00 Improvement Value: \$23,075.00

- 8. The lien of supplemental taxes, if any, assessed pursuant to the provisions of Chapter 361.260 of the Nevada Revised Statutes.
- Any possible delinquent or outstanding municipal city liens or assessments for contract service provided to said land by reason of being located within the incorporated boundaries of Reno, Nevada, which is subjects the same to its city charter and mandatory rules and regulations.
- 10. Any unpaid charges due the Washoe County Sewer & Water District. Specific amounts may be obtained by calling the Washoe County Water Resources, Utility Services Division, (775) 954-4601.

11. Deed of Trust and the terms and conditions thereof:

Grantor: Michael P. Bocks and Kendall L. Bocks
Trustee: ACME Title and Escrow Services

Lender/Beneficiary: The Spencer W. Bocks, as Trustee of the Spencer W. Bocks Living

Trust, UTD January 15, 2018

Original Amount: \$100,000.00
Dated: February 6, 2018
Recorded: February 12, 2018

Recording No.: 4787035, of Official Records

12. Furnish a copy of Trust Agreement, Indenture or Declaration of Trust of the Spencer W. Bocks Living Trust, UTD January 15, 2018, together with any amendments, modifications or revocations. In the event there have been no amendments, modifications, or revocations, the Company will require satisfactory evidence to that effect. At the time the Company is furnished these items, the Company may make additional requirements or exceptions.

- 13. Declaration of Homestead, recorded February 21, 2018, as Document No. 4789749, of Official Records.
- 14. A search of the names against the below parties has been made and the search disclosed no other matters than the items shown herein.

Michael Bocks and Kendall L. Bocks

Michael P. Bocks and Kendall L. Bocks, husband and wife and Spencer W. Bocks as Trustee of the Spencer W. Bocks Living Trust, UTD january 15, 2018 all as joint tenants with the right of survivorship

- 15. Rights of way for any existing roads and alleys, ditches, pipes and pipe lines, transmission lines, poles, trails and fences which would be disclosed by an accurate survey.
- 16. The rights and provisions of the General Highway Act for improvements, repairs and landscaping to the public highway located along the boundary of subject property
- 17. Reservations and provisions as contained in Patent from United States of America, recorded November 21, 1957, in Book F, Page 199, as Document No. 21186, of Official Records.
- 18. An easement for public utilities and incidental purposes, recorded June 20, 2001, as Document No. 2565420, of Official Records.

END OF SCHEDULE B

NOTES AND REQUIREMENTS

NOTE: There is located on said land a Single Family Residence purportedly known as

4955 Mount Rose Highway, Reno, NV 89511

NOTE: The following instrument(s), affecting said property, is (are) the last instrument(s) conveying subject property filed for record within 24 months of the effective date of this commitment:

None of Record

END OF NOTES AND REQUIREMENTS

Exhibit One (Rev. 06-15-14) CLTA STANDARD COVERAGE POLICY—1990 (4-8-14) EXCLUSIONS FROM COVERAGE

The following matters are expressly excluded from the coverage of this policy and the Company will not pay loss or damage, costs, attorneys' fees or expenses which arise by reason of:

1)

- a) Any law, ordinance or governmental regulation (including but not limited to building or zoning laws, ordinances, or regulations) restricting, regulating, prohibiting or relating (i) the occupancy, use, or enjoyment of the land; (ii) the character, dimensions or location of any improvement now or hereafter erected on the land; (iii) a separation in ownership or a change in the dimensions or area of the land or any parcel of which the land is or was a part; or (iv) environmental protection, or the effect of any violation of these laws, ordinances or governmental regulations, except to the extent that a notice of the enforcement thereof or a notice of a defect, lien, or encumbrance resulting from a violation or alleged violation affecting the land has been recorded in the public records at Date of Policy.
- b) Any governmental police power not excluded by (a) above, except to the extent that a notice of the exercise thereof or notice of a defect, lien or encumbrance resulting from a violation or alleged violation affecting the land has been recorded in the public records at Date of Policy.
- 2) Rights of eminent domain unless notice of the exercise thereof has been recorded in the public records at Date of Policy, but not excluding from coverage any taking which has occurred prior to Date of Policy which would be binding on the rights of a purchaser for value without knowledge.
- 3) Defects, liens, encumbrances, adverse claims or other matters:
 - a) whether or not recorded in the public records at Date of Policy, but created, suffered, assumed or agreed to by the insured claimant;
 - b) not known to the Company, not recorded in the public records at Date of Policy, but known to the insured claimant and not disclosed in writing to the Company by the insured claimant prior to the date the insured claimant became an insured under this policy;
 - c) resulting in no loss or damage to the insured claimant;
 - d) attaching or created subsequent to Date of Policy; or
 - e) resulting in loss or damage which would not have been sustained if the insured claimant had paid value for the insured mortgage or for the estate or interest insured by this policy.
- 4) Unenforceability of the lien of the insured mortgage because of the inability or failure of the insured at Date of Policy, or the inability or failure of any subsequent owner of the indebtedness, to comply with the applicable doing business laws of the state in which the land is situated.
- 5) Invalidity or unenforceability of the lien of the insured mortgage, or claim thereof, which arises out of the transaction evidenced by the insured mortgage and is based upon usury or any consumer credit protection or truth in lending law.
- 6) Any claim, which arises out of the transaction vesting in the insured the estate of interest insured by this policy or the transaction creating the interest of the insured lender, by reason of the operation of federal bankruptcy, state insolvency or similar creditors' rights laws.

EXCEPTIONS FROM COVERAGE—SCHEDULE B, PART I

This policy does not insure against loss or damage (and the Company will not pay costs, attorneys' fees or expenses) which arise by reason of:

- 1) Taxes or assessments which are not shown as existing liens by the records of any taxing authority that levies taxes or assessments on real property or by the public records.
 - Proceedings by a public agency which may result in taxes or assessments, or notices of such proceedings, whether or not shown by the records of such agency or by the public records.
- 2) Any facts, rights, interests, or claims which are not shown by the public records but which could be ascertained by an inspection of the land which may be asserted by persons in possession thereof.
- 3) Easements, liens or encumbrances, or claims thereof, which are not shown by the public records.
- 4) Discrepancies, conflicts in boundary lines, shortage in area, encroachments, or any other facts which a correct survey would disclose, and which are not shown by the public records.
- 5) a) Unpatented mining claims; (b) reservations or exceptions in patents or in Acts authorizing the issuance thereof; (c) water rights, claims or title to water, whether or not the matters excepted under (a), (b) or (c) are shown by the public records.
- 6) Any lien or right to a lien for services, labor or material not shown by the public records.

CLTA/ALTA HOMEOWNER'S POLICY OF TITLE INSURANCE (12-02-13) EXCLUSIONS

In addition to the Exceptions in Schedule B, You are not insured against loss, costs, attorneys' fees, and expenses resulting from:

- Governmental police power, and the existence or violation of those portions of any law or government regulation concerning:
 - a) building;
 - b) zoning;
 - c) land use;
 - d) improvements on the Land;

- e) land division; and
- f) environmental protection

This Exclusion does not limit the coverage described in Covered Risk 8.a., 14, 15, 16, 18, 19, 20, 23 or 27.

- 2) The failure of your existing structures, or any part of them, to be constructed in accordance with applicable building codes. This Exclusion does not limit the coverage described in Covered Risk 14 or 15.
- 3) The right to take the Land by condemning it. This Exclusion does not limit the coverage described in Covered Risk 17.
- 4) Risks:
 - a) that are created, allowed, or agreed to by You, whether or not they are recorded in the Public Records;
 - b) that are Known to You at the Policy Date, but not to Us, unless they appear in the Public Records at the Policy Date;
 - c) that result in no loss to You; or
 - d) that first occur after the Policy Date this does not limit the coverage described in Covered Risk 7, 8.e, 25, 26, 27 or 28.
- 5) Failure to pay value for Your Title.
- 6) Lack of a right:
 - a) to any Land outside the area specifically described and referred to in paragraph 3 of Schedule A; and
 - b) in streets, alleys, or waterways that touch the Land.

This Exclusion does not limit the coverage described in Covered Risk 11 or 21.

- 7) The transfer of the Title to You is invalid as a preferential transfer or as a fraudulent transfer or conveyance under federal bankruptcy, state insolvency, or similar creditors' rights laws.
- 8) Contamination, explosion, fire, flooding, vibration, fracturing, earthquake, or subsidence.
- 9) Negligence by a person or an Entity exercising a right to extract or develop minerals, water, or any other substances.

LIMITATIONS ON COVERED RISKS

Your insurance for the following Covered Risks is limited on the Owner's Coverage Statement as follows:

 For Covered Risk 16, 18, 19, and 21 Your Deductible Amount and Our Maximum Dollar Limit of Liability shown in Schedule A.

The deductible amounts and maximum dollar limits shown on Schedule A are as follows:

Covered Risk 16:	Your Deductible Amount 1% of Policy Amount Shown in Schedule A or \$2,500 (whichever is less)	Our Maximum Dollar Limit of Liability \$10,000.00
Covered Risk 18:	1% of Policy Amount Shown in Schedule A or \$5,000 (whichever is less)	\$25,000.00
Covered Risk 19:	1% of Policy Amount Shown in Schedule A or \$5,000 (whichever is less)	\$25,000.00
Covered Risk 21:	1% of Policy Amount Shown in Schedule A of \$2,500 (whichever is less)	\$ 5,000.00

2006 ALTA LOAN POLICY (06/17/06)) EXCLUSIONS FROM COVERAGE

The following matters are expressly excluded from the coverage of this policy and the Company will not pay loss or damage, costs, attorneys' fees or expenses which arise by reason of:

- a) Any law, ordinance or governmental regulation (including those relating to building and zoning) restricting, regulating, prohibiting or relating to
 - (i) the occupancy, use, or enjoyment of the Land;
 - (ii) the character, dimensions or location of any improvement erected on the Land;
 - (iii) the subdivision of land; or
 - (iv) environmental protection,
 - or the effect of any violation of these laws, ordinances or governmental regulations. This Exclusion 1(a) does not modify or limit the coverage provided under Covered Risk 5.
 - b) Any governmental police power. This Exclusion 1(b) does not modify or limit the coverage provided under Covered Risk 6.
- 2) Rights of eminent domain. This Exclusion does not modify or limit the coverage provided under Covered Risk 7 or 8.
- 3) Defects, liens, encumbrances, adverse claims or other matters:
 - a) created, suffered, assumed or agreed to by the Insured Claimant;

- b) not Known to the Company, not recorded in the public records at Date of Policy, but Known to the Insured Claimant and not disclosed in writing to the Company by the Insured Claimant prior to the date the Insured Claimant became an insured under this policy;
- c) resulting in no loss or damage to the Insured Claimant;
- d) attaching or created subsequent to Date of Policy (however, this does not modify or limit the coverage provided under Covered Risk 11,13, or 14); or
- e) resulting in loss or damage that would not have been sustained if the Insured Claimant had paid value for the Insured Mortgage.
- 4) Unenforceability of the lien of the Insured Mortgage because of the inability or failure of the Insured to comply with applicable doing-business laws of the state in which the land is situated.
- 5) Invalidity or unenforceability in whole or in part of the lien of the Insured Mortgage that arises out of the transaction evidenced by the Insured Mortgage and is based upon usury or any consumer credit protection or truth in lending law.
- 6) Any claim, by reason of the operation of federal bankruptcy, state insolvency, or similar creditors' rights laws, that the transaction creating the lien of the Insured Mortgage, is
 - a) a fraudulent conveyance or fraudulent transfer, or
 - b) a preferential transfer for any reason not stated in covered Risk 13(b) of this policy...
- 7) Any lien on the Title for real estate taxes or assessments imposed by governmental authority and created or attaching between Date of Policy and the date of recording of the Insured Mortgage in the Public Records. This Exclusion does not modify or limit the coverage provided under covered Risk 11(b).

The above policy form may be issued to afford either Standard Coverage or Extended Coverage. In addition to the above Exclusions from Coverage, the Exceptions from Coverage in a Standard Coverage policy will also include the following Exceptions from Coverage:

EXCEPTIONS FROM COVERAGE

Except as provided in Schedule B - Part II, this policy does not insure against loss or damage (and the Company will not pay costs, attorneys' fees or expenses) which arise by reason of:

PART 1

- 1) a) Taxes or assessments that are not shown as existing liens by the records of any taxing authority that levies taxes or assessments on real property or by the Public Records;
 - b) Proceedings by a public agency that may result in taxes or assessments, or notices of such proceedings, whether or not shown by the records of such agency or by the Public Records.
- 2) Any facts, rights, interests or claims that are not shown by the Public Records but that could be ascertained by an inspection of the Land or that may be asserted by persons in possession of the Land.
- 3) Easements, liens or encumbrances, or claims thereof, not shown by the Public Records.
- 4) Any encroachment, encumbrance, violation, variation, or adverse circumstance affecting the Title that would be disclosed by an accurate and complete land survey of the Land and not shown by the Public Records.
- 5) (a) Unpatented mining claims; (b) reservations or exceptions in patents or in Acts authorizing the issuance thereof; (c) water rights, claims or title to water, whether or not the matters excepted under (a), (b) or (c) are shown by the Public Records
- 6) Any lien or right to a lien for services, labor or material not shown by the Public Records.

PART II

In addition to the matters set forth in Part I of this Schedule, the Title is subject to the following matters, and the Company insures against loss or damage sustained in the event that they are not subordinate to the lien of the Insured Mortgage:

2006 ALTA OWNER'S POLICY (06/17/06) EXCLUSIONS FROM COVERAGE

The following matters are expressly excluded from the coverage of this policy and the Company will not pay loss or damage, costs, attorneys' fees or expenses which arise by reason of:

- a) Any law, ordinance or governmental regulation (including those relating to building and zoning) restricting, regulating, prohibiting or relating to
 - (i) the occupancy, use, or enjoyment of the Land;
 - (ii) the character, dimensions or location of any improvement erected on the Land;
 - (iii) the subdivision of land; or
 - (iv) environmental protection;
 - or the effect of any violation of these laws, ordinances or governmental regulations. This Exclusion 1(a) does not modify or limit the coverage provided under Covered Risk 5.
 - b) Any governmental police power. This Exclusion 1(b) does not modify or limit the coverage provided under Covered Risk 6.

- 2) Rights of eminent domain. This Exclusion does not modify or limit the coverage provided under Covered Risk 7 or 8.
- 3) Defects, liens, encumbrances, adverse claims or other matters:
 - a) created, suffered, assumed or agreed to by the Insured Claimant;
 - b) not Known to the Company, not recorded in the public records at Date of Policy, but Known to the Insured Claimant and not disclosed in writing to the Company by the Insured Claimant prior to the date the Insured Claimant became an insured under this policy;
 - c) resulting in no loss or damage to the Insured Claimant;
 - d) attaching or created subsequent to Date of Policy (however, this does not modify or limit the coverage provided under Covered Risk 9 and 10); or
 - e) resulting in loss or damage that would not have been sustained if the Insured Claimant had paid value for the Title.
- 4) Any claim, by reason of the operation of federal bankruptcy, state insolvency, or similar creditors' rights laws, that the transaction vesting the Title as shown in Schedule A, is
 - a) a fraudulent conveyance or fraudulent transfer, or
 - b) a preferential transfer for any reason not stated in covered Risk 9 of this policy...
- 5) Any lien on the Title for real estate taxes or assessments imposed by governmental authority and created or attaching between Date of Policy and the date of recording of the deed or other instrument of transfer in the Public Records that vests Title as shown in Schedule A.

The above policy form may be issued to afford either Standard Coverage or Extended Coverage. In addition to the above Exclusions from Coverage, the Exceptions from Coverage in a Standard Coverage policy will also include the following Exceptions from Coverage:

EXCEPTIONS FROM COVERAGE

This policy does not insure against loss or damage and the Company will not pay costs, attorneys' fees or expenses which arise by reason of:

- 1) a) Taxes or assessments that are not shown as existing liens by the records of any taxing authority that levies taxes or assessments on real property or by the Public Records;
 - b) Proceedings by a public agency that may result in taxes or assessments, or notices of such proceedings, whether or not shown by the records of such agency or by the Public Records.
- 2) Any facts, rights, interests or claims that are not shown by the Public Records but that could be ascertained by an inspection of the Land or that may be asserted by persons in possession of the Land.
- 3) Easements, liens or encumbrances, or claims thereof, not shown by the Public Records.
- 4) Any encroachment, encumbrance, violation, variation, or adverse circumstance affecting the Title that would be disclosed by an accurate and complete land survey of the Land and not shown by the Public Records.
- 5) (a) Unpatented mining claims; (b) reservations or exceptions in patents or in Acts authorizing the issuance thereof; (c) water rights, claims or title to water, whether or not the matters excepted under (a), (b) or (c) are shown by the Public Records.
- 6) Any lien or right to a lien for services, labor or material not shown by the Public Records.
- 7) Variable exceptions such as taxes, easements, CC&R's, etc. shown here.

ALTA EXPANDED COVERAGE RESIDENTIAL LOAN POLICY (12-02-13) EXCLUSIONS FROM COVERAGE

The following matters are expressly excluded from the coverage of this policy and the Company will not pay loss or damage, costs, attorneys' fees or expenses which arise by reason of:

- 1) a) Any law, ordinance, permit, or governmental regulation (including those relating to building and zoning) restricting, regulating, prohibiting, or relating to
 - (i) the occupancy, use, or enjoyment of the Land;
 - (ii) the character, dimensions, or location of any improvement erected on the Land;
 - (iii) the subdivision of land; or
 - (iv) environmental protection;
 - or the effect of any violation of these laws, ordinances, or governmental regulations. This Exclusion 1(a) does not modify or limit the coverage provided under Covered Risk 5, 6, 13(c), 13(d), 14 or 16.
 - b) Any governmental police power. This Exclusion 1(b) does not modify or limit the coverage provided under Covered Risk 5, 6, 13(c), 13(d), 14 or 16.
- 2) Rights of eminent domain. This Exclusion does not modify or limit the coverage provided under Covered Risk 7 or 8.
- 3) Defects, liens, encumbrances, adverse claims, or other matters
 - a) created, suffered, assumed, or agreed to by the Insured Claimant;

- b) not Known to the Company, not recorded in the Public Records at Date of Policy, but Known to the Insured Claimant and not disclosed in writing to the Company by the Insured Claimant prior to the date the Insured Claimant became an Insured under this policy;
- c) resulting in no loss or damage to the Insured Claimant;
- d) attaching or created subsequent to Date of Policy (however, this does not modify or limit the coverage provided under Covered Risk 11, 16, 17, 18, 19, 20, 21, 22, 23, 24, 27 or 28); or
- e) resulting in loss or damage that would not have been sustained if the Insured Claimant had paid value for the Insured Mortgage.
- 4) Unenforceability of the lien of the Insured Mortgage because of the inability or failure of an Insured to comply with applicable doing-business laws of the state where the Land is situated.
- 5) Invalidity or unenforceability in whole or in part of the lien of the Insured Mortgage that arises out of the transaction evidenced by the Insured Mortgage and is based upon usury, or any consumer credit protection or truth-in-lending law. This Exclusion does not modify or limit the coverage provided in Covered Risk 26.
- 6) Any claim of invalidity, unenforceability or lack of priority of the lien of the Insured Mortgage as to Advances or modifications made after the Insured has Knowledge that the vestee shown in Schedule A is no longer the owner of the estate or interest covered by this policy. This Exclusion does not modify or limit the coverage provided in Covered Risk 11.
- 7) Any lien on the Title for real estate taxes or assessments imposed by governmental authority and created or attaching subsequent to Date of Policy. This Exclusion does not modify or limit the coverage provided in Covered Risk 11(b) or 25.
- 8) The failure of the residential structure, or any portion of it, to have been constructed before, on or after Date of Policy in accordance with applicable building codes. This Exclusion does not modify or limit the coverage provided in Covered Risk 5 or 6.
- 9) Any claim, by reason of the operation of federal bankruptcy, state insolvency, or similar creditors' rights laws, that the transaction creating the lien of the Insured Mortgage, is
 - a) a fraudulent conveyance or fraudulent transfer, or
 - a preferential transfer for any reason not stated in Covered Risk 27(b) of this policy.
- 10) Contamination, explosion, fire, flooding, vibration, fracturing, earthquake, or subsidence.
- 11) Negligence by a person or an Entity exercising a right to extract or develop minerals, water, or any other substances.