

### **Board of Adjustment Staff Report**

Meeting Date: November 2, 2023 Agenda Item: 8C

ADMINISTRATIVE PERMIT CASE NUMBER: WADMIN23-0015 (Johnson Garage)

BRIEF SUMMARY OF REQUEST:

To allow a detached accessory

structure larger than the main residence

STAFF PLANNER: Courtney Weiche, Senior Planner

Phone Number: 775.328.3608

E-mail: cweiche@washoecounty.gov

### **CASE DESCRIPTION**

For hearing, discussion, and possible action to approve an administrative permit for a  $\pm$  8,100 sf detached accessory structure that is larger than the existing  $\pm$  2,644 sf main residence.

Applicant/Owner: Kevin & Brittni Johnson Location: 5955 Rock Farm Rd

APN: 150-260-19 Parcel Size: 5 acres

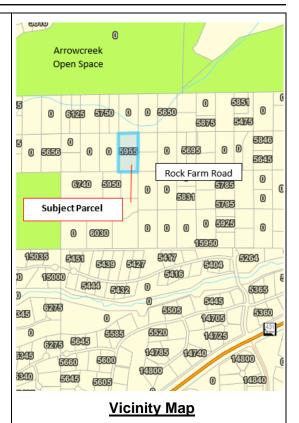
Master Plan: Rural Residential
Regulatory Zone: High Density Rural
Area Plan: Southwest Truckee

Meadows

Development Code: Authorized in Article 808,

Administrative Permits

Commission District: 2 - Commissioner Clark



### STAFF RECOMMENDATION

APPROVE APPROVE WITH CONDITIONS DENY

### POSSIBLE MOTION

I move that, after giving reasoned consideration to the information contained in the staff report and information received during the public hearing, the Washoe County Board of Adjustment approve Administrative Permit Case Number WADMIN23-0015 for Kevin & Brittni Johnson, with the conditions included as Exhibit A to this matter, having made all five findings in accordance with Washoe County Development Code Section 110.808.25:

(Motion with Findings on Page 8)

### **Staff Report Contents**

| Administrative Permit Definition   | 3 |
|------------------------------------|---|
| Site Plan                          | 4 |
| Project Evaluation                 | 5 |
| Southwest Area Plan                | 6 |
| Reviewing Agencies                 | 7 |
| Staff Comment on Required Findings | 7 |
| Recommendation                     | 8 |
| Motion                             | 8 |
| Appeal Process                     | 8 |

### **Exhibits Contents**

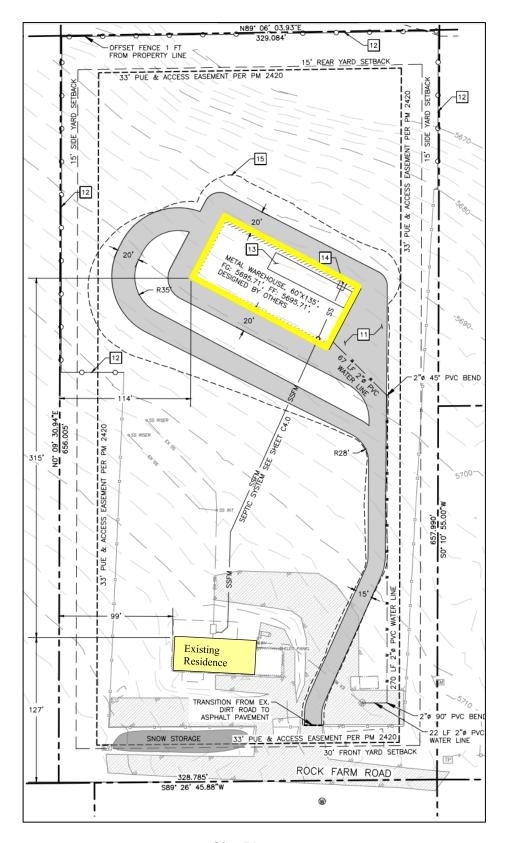
| Conditions of Approval | Exhibit A |
|------------------------|-----------|
| Agency Comments        | Exhibit B |
| Public Notice          | Exhibit C |
| Project Application    | Exhibit D |

### **Administrative Permit Definition**

The purpose of an administrative permit is to provide a method of review for a proposed use which possess characteristics that requires a thorough appraisal in order to determine if the use has the potential to adversely affect other land uses, transportation or facilities in the vicinity. The Board of Adjustment or the Hearing Examiner may require conditions of approval necessary to eliminate, mitigate, or minimize to an acceptable level any potentially adverse effects of a use, or to specify the terms under which commencement and operation of the use must comply. Prior to approving an application for an administrative permit, the Board of Adjustment must find that all of the required findings, if applicable, are true.

The conditions of approval for Administrative Permit Case Number WADMIN23-0015 is attached to this staff report and will be included with the action order.

The subject property is designated as High Density Rural (HDR) and is located in the Southwest Area Plan; detached accessory structures that are larger than the main dwelling are permissible in that area, subject to approval of an Administrative Permit.



Site Plan

### **Project Evaluation**

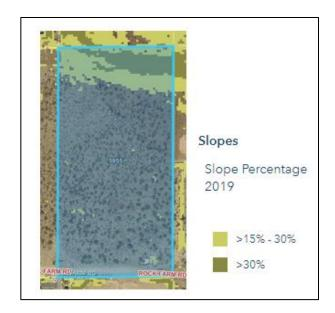
The applicant is requesting an administrative permit for an 8,100-sf accessory structure, larger than the existing 2,644 sf main residence on a 5-acre parcel. An administrative permit is required, per Washoe County Code 110.306.10(d), for accessory structures that are larger than the main residence.

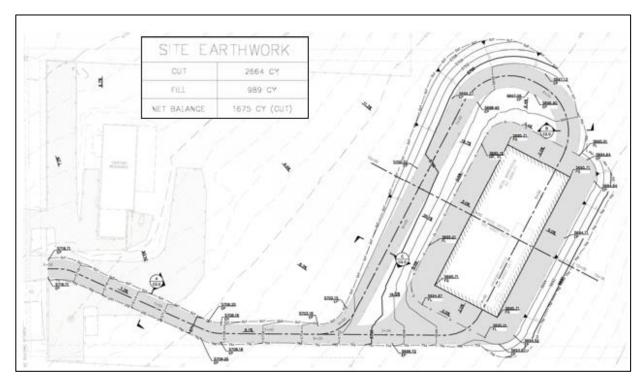
The parcel has a regulatory zone of High Density Rural (HDR), as do a majority of the surrounding parcels, with the exception of a publicly owned parcel to the north with a regulatory zone of General Rural. Parcels to the east and south are developed with similar residential uses, to the north and west is vacant, undeveloped land. The setbacks for HDR are 30 feet in the front and rear and 15 feet on the sides, with a 35-foot height requirement. The parcel is bordered on all sides by a 33' public utility and access easement. Per Section 110.406.05, "...yard setbacks are measured from the property line with the following exceptions: (1) when an access easement traverses a portion of a property and has a total width of more than twenty (20) feet, the required yard setback is measured from the edge of the easement closest to the proposed structure." The proposed garage is 30' from the closest edge of easement on the east, 114' on the west, 100' plus in both the front and rear; therefore, the garage placement meets all required yard setbacks. The proposed building height is approximately 30 feet at its peak. The applicant has indicated the garage will be painted similar to the primary residence and will be non-reflective. Conditions of approval have been added to require as such.

The property gains access from Rock Farm Road. The existing single-family residence and attached garage were constructed in 2022. The proposed garage/accessory structure would be located near the rear of the property. Access to the structure would be via a 22,457-sf asphalt driveway and would run parallel to the eastern parcel line. The metal garage is intended to house various property owner owned recreational vehicles, such as jet skis, a "5<sup>th</sup> Wheel", side-by-sides, etc. An "RV dump" connection to existing septic and a water connection (for an RV wash station) to the existing well is proposed on the floor plans. There are no domestic wells located within 100' of the proposed septic system.

Washoe County Environmental Health reviewed the application for the purpose of allowing a detached accessory structure larger than the primary residence and indicated no issue with the approval. If the administrative permit is granted, future building plans and permits must be reviewed and approved by EHS at which time the plans must meet all applicable sections of the current Washoe County District Board of Health Regulations Governing Well Construction and the Washoe County District Board of Health Regulations Governing Sewage, Wastewater and Sanitation. In addition, Planning has added a condition of approval requiring a deed restriction to connect to water or wastewater facilities, stipulating that the structure will not be converted to an accessory dwelling unit as defined in Section 110.304.15

The parcel is relatively flat, with the exception of the northernmost portion of the parcel, however grading will still need to occur for construction of the driveway and building pad, see below grading plan. The proposed grading is consistent with Article 438, Grading Standards and does not exceed the thresholds for major grading.





**Grading Plan** 

### **Southwest Area Plan**

The subject parcel is located within the Southwest Truckee Meadows Area Plan. The following are the pertinent policies from the Area Plan:

Relevant Area Plan Policies Reviewed

| Policy | Brief Policy Description  | Complies | Condition of Approval |
|--------|---|----------|-----------------------|
| SW.2.1 | Grading for residential purposes must minimize disruption to natural topography         | Yes      | NA                    |
| SW.2.5 | Lighting must show how it is consistent with current best practice "dark-sky" standards | Yes      | Yes                   |

### **Reviewing Agencies**

The following agencies/individuals received a copy of the project application for review and evaluation.

| Agencies   | Sent to<br>Review | Responded | Provided<br>Conditions | Contact                                |
|--|-------------------|-----------|------------------------|--|
| Washoe County Sewer  | Х                 |           |                        |  |
| Washoe County Water Rights<br>Manager (All Apps)                       | Х                 | х         |                        |  |
| Washoe County Engineering<br>(Land Development) (All Apps)             | х                 | Х         |                        |  |
| Washoe County Engineering &<br>Capital Projects Director (All<br>Apps) | Х                 |           |                        |  |
| WCHD Environmental Health  | Х                 | Х         | X                      | Jim English, jenglish@washoecounty.gov |
| TMFPD  | X                 |           | X                      | Brittany Lemon, blemon@tmfpd.us        |

All conditions required by the contacted agencies can be found in Exhibit A, Conditions of Approval.

### **Staff Comment on Required Findings**

WCC 110.808.25 requires that all of the following findings be made to the satisfaction of the Washoe County Board of Adjustment before granting approval of the administrative permit request. Staff has completed an analysis of the application and has determined that the proposal is in compliance with the required findings as follows.

- (a) <u>Consistency.</u> That the proposed use is consistent with the action programs, policies, standards and maps of the Master Plan and the Southwest Truckee Meadows Area Plan.
  - <u>Staff Comment</u>: The requested detached accessory structure does not conflict with the action programs, policies, standards, and maps of the Master Plan and the Southwest Truckee Meadows Area Plan. The parcel is located within the High Density Rural (HDR) zone which allows for detached accessory structures larger than the primary dwelling on the same parcel pursuant to the issuance of an administrative permit granted by the Board of Adjustment.
- (b) <u>Improvements.</u> That adequate utilities, roadway improvements, sanitation, water supply, drainage, and other necessary facilities have been provided, the proposed improvements are properly related to existing and proposed roadways, and an adequate public facilities determination has been made in accordance with Division Seven.
  - <u>Staff Comment:</u> A detached accessory structure will not create a significant demand on the existing utilities, roadway improvements, sanitation, or water supply. The project application was reviewed by Washoe County Engineering, which did not express any issues with regards to utilities, public facilities, and adjacent roads.
- (c) <u>Site Suitability.</u> That the site is physically suitable for the detached accessory structure, and for the intensity of such a development.
  - <u>Staff Comment</u>: The subject parcel is 5-acres with adequate space for a detached garage, providing the ability to meet all setback requirements.
- (d) <u>Issuance Not Detrimental.</u> That issuance of the permit will not be significantly detrimental to the public health, safety or welfare; injurious to the property or improvements of adjacent properties; or detrimental to the character of the surrounding area.
  - <u>Staff Comment</u>: The proposed structure is similar to existing structures in the area and will have no significant impact. It is located towards the rear of the subject property, away from

the majority of nearby residential parcels. The proposed structure will not be detrimental to the public health, safety, or welfare; injurious to the property or improvements of adjacent properties; or detrimental to the character of the surrounding area.

### **Recommendation**

After a thorough analysis and review, Administrative Permit Case Number WADMIN23-0015 is being recommended for approval with conditions. Staff offers the following motion for the Board's consideration.

### **Motion**

I move that, after giving reasoned consideration to the information contained in the staff report and information received during the public hearing, the Washoe County Board of Adjustment approve Administrative Permit Case Number WADMIN23-0015 for Kevin & Brittni Johnson, with the conditions included as Exhibit A to this matter, having made all five findings in accordance with Washoe County Development Code Section 110.808.25:

- (a) <u>Consistency.</u> That the proposed use is consistent with the action programs, policies, standards and maps of the Master Plan and the Southwest Truckee Meadows Area Plan;
- (b) <u>Improvements.</u> That adequate utilities, roadway improvements, sanitation, water supply, drainage, and other necessary facilities have been provided, the proposed improvements are properly related to existing and proposed roadways, and an adequate public facilities determination has been made in accordance with Division Seven;
- (c) <u>Site Suitability.</u> That the site is physically suitable for detached accessory structure, etc., and for the intensity of such a development;
- (d) <u>Issuance Not Detrimental.</u> That issuance of the permit will not be significantly detrimental to the public health, safety or welfare; injurious to the property or improvements of adjacent properties; or detrimental to the character of the surrounding area.

### **Appeal Process**

Board of Adjustment action will be effective 10 calendar days after the written decision is filed with the Secretary to the Board of Adjustment and mailed to the original applicant, unless the action is appealed to the Washoe County Board of County Commissioners, in which case the outcome of the appeal shall be determined by the Washoe County Board of County Commissioners. Any appeal must be filed in writing with the Planning and Building Division within 10 calendar days from the date the written decision is filed with the Secretary to the Board of Adjustment and mailed to the original applicant.

Property Owner: Kevin and Brittni Johnson, <u>Brittni.jean@gmail.com</u>



The project approved under Administrative Permit Case Number WADMIN23-0015 shall be carried out in accordance with the conditions of approval granted by the Board of Adjustment on November 2, 2023. Conditions of approval are requirements placed on a permit or development by each reviewing agency. These conditions of approval may require submittal of documents, applications, fees, inspections, amendments to plans, and more. These conditions do not relieve the applicant of the obligation to obtain any other approvals and licenses from relevant authorities required under any other act or to abide by all other generally applicable codes, and neither these conditions nor the approval by the County of this project/use override or negate any other applicable restrictions on uses or development on the property.

<u>Unless otherwise specified</u>, all conditions related to the approval of this administrative permit shall be met or financial assurance must be provided to satisfy the conditions of approval prior to issuance of a grading or building permit. The agency responsible for determining compliance with a specific condition shall determine whether the condition must be fully completed or whether the applicant shall be offered the option of providing financial assurance. All agreements, easements, or other documentation required by these conditions shall have a copy filed with the County Engineer and the Planning and Building Division.

Compliance with the conditions of approval related to this administrative permit is the responsibility of the applicant, his/her successor in interest, and all owners, assignees, and occupants of the property and their successors in interest. Failure to comply with any of the conditions imposed in the approval of the administrative permit may result in the initiation of revocation procedures.

Operational conditions are subject to review by the Planning and Building Division prior to the renewal of a business license each year. Failure to adhere to the operational conditions may result in the Planning and Building Division recommending that the business license not be renewed until conditions are complied with to the satisfaction of Washoe County.

Washoe County reserves the right to review and revise the conditions of approval related to this Administrative Permit should it be determined that a subsequent license or permit issued by Washoe County violates the intent of this approval.

For the purpose of conditions imposed by Washoe County, "may" is permissive and "shall" or "must" is mandatory.

Conditions of approval are usually complied with at different stages of the proposed project. Those stages are typically:

- Prior to permit issuance (i.e., grading permits, building permits, etc.).
- Prior to obtaining a final inspection and/or a certificate of occupancy.
- Prior to the issuance of a business license or other permits/licenses.
- Some "conditions of approval" are referred to as "operational conditions." These conditions must be continually complied with for the life of the project or business.

The Washoe County Commission oversees many of the reviewing agencies/departments with the exception of the following agencies:

• The DISTRICT BOARD OF HEALTH, through the Washoe County Health District, has jurisdiction over all public health matters in the Health District.

Any conditions set by the Health District must be appealed to the District Board of Health.

FOLLOWING ARE CONDITIONS OF APPROVAL REQUIRED BY THE REVIEWING AGENCIES. EACH CONDITION MUST BE MET TO THE SATISFACTION OF THE ISSUING AGENCY.

### **Washoe County Planning and Building Division**

1. The following conditions are requirements of the Planning and Building Division, which shall be responsible for determining compliance with these conditions.

Contact Name – Courtney Weiche, Senior Planner, 775.328.3608, <a href="mailto:cweiche@washoecounty.gov">cweiche@washoecounty.gov</a>

- a. The applicant shall attach a copy of the action order approving this project to all permits and applications (including building permits) applied for as part of this administrative permit.
- b. The applicant shall demonstrate substantial conformance to the plans approved as part of this administrative permit. Planning and Building shall determine compliance with this condition.
- c. The applicant shall submit construction plans, with all information necessary for comprehensive review by Washoe County, and initial building permits shall be issued within two years from the date of approval by Washoe County. The applicant shall complete construction within the time specified by the building permits. Compliance with this condition shall be determined by the Planning and Building Division.
- d. A note shall be placed on all construction drawings and grading plans stating:

### NOTE

Should any cairn or grave of a Native American be discovered during site development, work shall temporarily be halted at the specific site and the Sheriff's Office as well as the State Historic Preservation Office of the Department of Conservation and Natural Resources shall be immediately notified per NRS 383.170.

- e. Construction activities shall be limited to the hours between 7am to 7pm, Monday through Saturday only. Any construction machinery activity or any noise associated with the construction activity are also limited to these hours.
- f. The metal siding and/or roof of the accessory structure shall be non-reflective and colors used shall be compatible with the primary residence.
- g. Prior to building permit approval, a deed restriction to connect to water and wastewater facilities shall be recorded per the requirements of Washoe County Development Code Section 110.304.15.

### **Truckee Meadows Fire Protection District**

2. The following condition is a requirement of the Truckee Meadows Fire Protection District, which shall be responsible for determining compliance with this condition.

Contact Name - Brittany Lemon, Fire Captain, 775.326.6079, blemon@tmfpd.us

a. This project shall meet and comply with all requirements of currently adopted TMFPD fire codes, ordinances, and standards at the time of construction to include infrastructure for fire apparatus access roads and water supply. <a href="https://tmfpd.us/fire-code/">https://tmfpd.us/fire-code/</a>

### **Washoe County Health District**

3. The following condition is a requirement of the Health District, which shall be responsible for determining compliance with this condition. The District Board of Health has jurisdiction over all public health matters in the Health District. Any conditions set by the Health District must be appealed to the District Board of Health.

Contact Name – James English, EHS Supervisor, 775.328.2434, jenglish@washoecounty.gov

a. If the application is approved, future building plans and permits must be reviewed and approved by EHS at which time the plans must meet all applicable sections of the current Washoe County District Board of Health Regulations Governing Well Construction and the Washoe County District Board of Health Regulations Governing Sewage, Wastewater and Sanitation.

\*\*\* End of Conditions \*\*\*



### **Engineering and Capital Projects**

Date: September 25, 2023

To: Courtney Weiche, Senior Planner

From: Janelle K. Thomas, P.E., Senior Licensed Engineer

Robert Wimer, P.E., Licensed Engineer

Re: WADMIN23-0015 Johnson Garage

APN: 150-260-19 5955 Rock Farm Road

### **GENERAL COMMENTS**

Washoe County Engineering staff has reviewed the above referenced application. The Administrative Permit application is to request approval of an 8,100 sq-ft detached garage. The Engineering and Capital Projects Division recommends approval with no comments and conditions.



September 25, 2023

Washoe County Community Services Planning and Development Division

RE: Johnson Garage; 150-260-19

Administrative Permit; WADMIN23-0015

Dear Washoe County Staff:

The following conditions are requirements of Northern Nevada Public Health (NNPH), Environmental Health Division, (EHS) which shall be responsible for determining compliance with these conditions.

### Contact Name - James English - jenglish@washoecounty.us

- a) Condition #1: EHS has reviewed the referenced application and notes the parcel is serviced by a residential well and onsite sewage disposal system.
- b) Condition #2: EHS only reviewed the application for the purpose of allowing a detached accessory structure larger than the primary residence. EHS has no issue with the approval.
- c) Condition #3: If the application is approved, the future building plans and permits must be reviewed and approved by EHS at which time the plans must meet all applicable sections of the current Washoe County District Board of Health Regulations Govering Well Construction and the Washoe County District Board of Health Regulations Governing Sewage, Wastewater and Sanitation.

If you have any questions or would like clarification regarding the foregoing, please contact James English, EHS Supervisor at jenglish@washoecounty.us regarding all NNPH comments.

Sincerely,

James English, RE ÉHS Supervisor

**Environmental Health Services** 

Northern Nevada Public Health



From: Lemon, Brittany
To: Weiche, Courtney
Cc: Way, Dale

**Subject:** WADMIN23-0015 (Johnson Garage) Conditions of Approval

**Date:** Tuesday, September 19, 2023 8:50:00 AM

Attachments: <u>image007.pnq</u>

### Hi Courtney,

"This project shall meet and comply with all requirements of currently adopted TMFPD fire codes, ordinances, and standards at the time of construction to include infrastructure for fire apparatus access roads and water supply."

https://tmfpd.us/fire-code/.

This garage will require sprinklers as the building is over 5,000 square feet.

Please also note this parcel is located in a high WUI fire hazard severity zone and has non-conforming water. This will have an impact on the Ignition Resistant Rating of the building.

Thank you!

### **Brittany Lemon**

Fire Captain - Fire Prevention | Truckee Meadows Fire & Rescue blemon@tmfpd.us | Office: 775.326.6079 | Cell: 775.379.0584

3663 Barron Way, Reno, NV 89511



"Committed to excellence, service, and the protection of life and property in our community"



### **Engineering and Capital Projects**

Date: September 26, 2023

To: Courtney Weiche, Senior Planner

From: Timber Weiss, P.E., Licensed Engineer

Re: Administrative Permit Case Number WADMIN23-0015 (Johnson Garage)

APN 150-260-19

### **GENERAL PROJECT DISCUSSION**

For hearing, discussion, and possible action to approve an administrative permit for an 8,100 square foot detached accessory structure that is larger than the residence on the same parcel of land. The residence on the parcel is 2,088 square feet.

The Community Services Department (CSD) recommends approval of this project with the following Water Rights conditions:

No water right comments for this permit.

### **Public Notice**

Washoe County Code requires that public notification for a special use permit must be mailed to a minimum of 30 separate property owners within a minimum 500-foot radius of the subject property a minimum of 10 days prior to the public hearing date. A notice setting forth the time, place, purpose of hearing, a description of the request and the land involved was sent within a 1,5000-foot radius of the subject property. A total of 42 separate property owners were noticed a minimum of 10 days prior to the public hearing date.



Public Notice Map

Case Number WADMIN23-0015 Johnson Garage

## Community Services Department Planning and Building ADMINISTRATIVE PERMIT APPLICATION



Community Services Department Planning and Building 1001 E. Ninth St., Bldg. A Reno, NV 89512-2845

Telephone: 775.328.6100

### **Washoe County Development Application**

Your entire application is a public record. If you have a concern about releasing personal information, please contact Planning and Building staff at 775.328.6100.

| Project Information                        | S                                    | taff Assigned Case No.:         |                 |  |  |
|--|--------------------------------------|---------------------------------|-----------------|--|--|
|  |                                      | Residential Ga                  | 0               |  |  |
| Project Description:                       | Garage Fo                            | our personal                    | ise pizit       |  |  |
| Project Address: 5955                      | - 1 -                                | n RD Reno, NV                   | 89511           |  |  |
| Project Area (acres or square fe           | et): 5 Ad                            | res                             |                 |  |  |
| Project Location (with point of re         | eference to major cross<br>IFR652 HW | streets AND area locator):      | Q               |  |  |
| Assessor's Parcel No.(s):                  | Parcel Acreage:                      | Assessor's Parcel No.(s):       | Parcel Acreage: |  |  |
| APN 150-240-19                             | 5                                    |                                 | _               |  |  |
|  |                                      |                                 | _               |  |  |
| Indicate any previous Wash<br>Case No.(s). | oe County approval                   | s associated with this applicat | ion:            |  |  |
| Applicant Inf                              | <b>formation</b> (attach             | additional sheets if necess     | sary)           |  |  |
| Property Owner: Keyir                      | Tohnson                              | Professional Consultant:        |                 |  |  |
| Name: Keyin Id                             | unson                                | Name: Runo Tah                  | ce Ges Assa     |  |  |
| Address: 5955 Ro                           | OCKFarmil                            | DAddress: 12000 012 17          | vaince RD       |  |  |
| Reno, NV                                   | Zip: 8951\                           | Reno, NV                        | Zip. 8811       |  |  |
| Phone: (775) 240 011                       | Fax: —                               | Phone: (TK) 853-9100            | Fax:            |  |  |
| Email: Brithni.                            | jean agmail                          | Email: Brenano                  | RTGEO.COM       |  |  |
| Cell: (775)338-356                         |                                      | Cell: Other:                    |                 |  |  |
|  |                                      | Montact Person: Wristma Brunan  |                 |  |  |
| Applicant/Developer:                       |                                      | Other Persons to be Contacted:  |                 |  |  |
| Name: Kevin T                              | durson                               | Name.                           |                 |  |  |
| Address: 5955 Rx                           | KFarm RD                             | Address:                        |                 |  |  |
| Reno, NV                                   | Zip: 39511                           |                                 | Zip:            |  |  |
| Phone: 7-6) 240.017                        | Fax:                                 | Phone: Fax:                     |                 |  |  |
| Email: Britting ile                        | ance grand co                        | gremail:                        |                 |  |  |
| Cell:(175) 338-3511                        | Other:                               | Cell: Other:                    |                 |  |  |
| Contact Person: Driffini                   | Johnson                              | Contact Person:                 |                 |  |  |
|  | For Office                           | Use Only                        |                 |  |  |
| Date Received:                             | Initial:                             | Planning Area:                  |                 |  |  |
| County Commission District:                |                                      | Master Plan Designation(s):     |                 |  |  |
| CAB(s):                                    |                                      | Regulatory Zoning(s):           |                 |  |  |

### **Administrative Permit Application** Supplemental Information (All required information may be separately attached)

| 1.         | What is the type of project or use being requested?   |
|------------|---|
|            | Residential Acceptory Structure   |
| 2.         | What section of the Washoe County code requires the Administrative permit required?   |
|            | 110.30ce.10(D) Detached Accessory Structure   |
| 3.         | What currently developed portions of the property or existing structures are going to be used with the permit?  |
|            | Small residence   |
| 4.         | What improvements (e.g. new structures, roadway improvements, utilities, sanitation, water supply drainage, parking, signs, etc.) will have to be constructed or installed and what is the projected time frame for the completion of each? |
|            | New Structure, Sewer, driveway  |
| 5.         | Is there a phasing schedule for the construction and completion of the project?   |
|            | Fall 2023 - Fall 2024   |
| 6.         | What physical characteristics of your location and/or premises are especially suited to deal with the impacts and the intensity of your proposed use?   |
| e.         | Residential Property For our Residential Garage   |
| <b>7</b> . | What are the anticipated beneficial aspects or effect your project will have on adjacent properties and the community?  |
|            | Completes the asthetics and property value  |
| 8.         | What will you do to minimize the anticipated negative impacts or effect your project will have of adjacent properties?  |
|            | There are no regative impacts   |
| 9.         | Please describe any operational parameters and/or voluntary conditions of approval to be imposed of the administrative permit to address community impacts.   |
|            | NIA   |

| Ma  |                          |  |                         |
|---|--------------------------|--|-------------------------|
| What types of landscapin<br>indicate location on site p |                          | fencing, painting scheme, et   | c.) are proposed? (Ple  |
| WIC   | <u> </u>                 |  |                         |
| width, construction mater                               | ials, colors, illuminati | ed? On a separate sheet, on methods, lighting intension. (Please indicate location | ty, base landscaping, e |
| M   | a                        |  |                         |
|   |                          | conditions, or deed restriction  |                         |
| ☐ Yes   |                          | ₩ No   |                         |
| Utilities:  |                          |  |                         |
| a. Sewer Service  | on                       | Site septic  |                         |
| b. Water Service  | OV                       | site privo   | It will                 |
| Requirements, requires t                                | he dedication of water   | hapter 110, Article 422, Wer rights to Washoe County should dedication be require  | . Please indicate the t |
| c. Permit #   | Na                       | acre-feet per year   | mla                     |
| d. Certificate #  | nla                      | acre-feet per year   | inda                    |
| e. Surface Claim #                                      | nia                      | acre-feet per year   | nla                     |
| f. Other, #   | Nla                      | acre-feet per year   | nla                     |
| Title of those rights (as<br>Department of Conservat    |                          | Engineer in the Division ources):  | f Water Resources of    |
|   | 1010                     |  |                         |



## METAL WAREHOUSE

# 5955 ROCK FARM ROAL

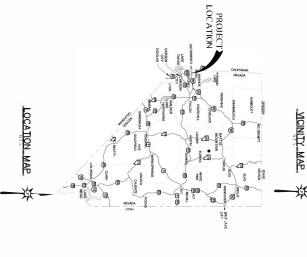
WASHOE COUNTY, NEVADA PROJECT NUMBER: 23055.001



KEVIN & BRITTNI JOHNSON 5925 LAKE GENEVA COURT RENO, NV 89511

OWNER:





| .0   | SHEET | SHEET TITLE            |
|------|-------|------------------------|
|      | G1.0  | COVER SHEET            |
|      | G1.1  | NOTES                  |
| -    | G1 2  | LEGENDS                |
| Til. | 0.0   | SITE PLAN              |
| 90   | 626   | GRADING PLAN           |
| 30   | CZJ   | GR ADING SECTION VIEWS |
| 35   | C3.0  | BMPPLAN                |
| 350  | 0.00  | SEWAGE DISPOSAL SYSTEM |
| 8    | Dig   | SITE DETAILS           |
| ಿ    | D2.6  | BMP DETAILS            |
| 7    | D3.0  | SEPTIC DETAILS         |

| VEN 120 | LOT    |
|---------|--------|
| 260-19  | INFORN |
|         | MATION |

RENO TAHOE GEO ASSOCIATES, INC POBOX 1849 RENO, NEVADA 89511 PHONE: (775) 853-9100 WEBSTTE: www.RTGeo.com

ENGINEER

LOT SIZE: 217,800 SQUARE FEET (5 A CRES)
ZONE: HDR (HIGH-DENSITY RURAL)
FLOOD ZONE: ZONE X (PER COMMUNITY PANEL)

### NTERNATIONAL WILDLAND-URBANINTERFACE CODE (IW UIC): IWUIC NOTES:

DEFENSIBLE SPACE: CONFORMING TO 50 REET, MUST MAINTAIN 50' FIRE BREAN WATER SUPPLY: NON-CONFORMING: NITION RESISTANTCONSTRUCTION QLASSIFICATION: IR1 WITHCONFORMING EFENSIBLE SPACE, IR2 WITH 1.5x DEFENSIBLE SPACE (75 FEET) PER TABLE 593.1 7 THE 2018 WILDLAND URBAN INTERFACE CODE

IFC NOTES:
INFERNATIONALFIRE CODE (IFC):

SCOPE OF WORK:

FIRE APPARATI'S ACCESS ROAD REQUIREMENTS.
ALL EXTREMOR WALLSOF THE FIRST STORY OF THE BUILDING ARE WITHIN 159 RET RIFF THE THE COCESSION AD PER SECTION 993-1 OF THE 2018
INT ERNATIONALFIRE CODE.

CODE ANALYSIS:

DATE: SEPT. 2023
JOB NUMBER:
23055.001
DESIGNED BY:
CAB
DRAMN BY:
MEM
O-ECKED BY.

| SONED: | ROM OM | ES 12/31/24 | SIC CHRISINA A. | Anten Constitution of the | CHOINEER |  |
|--------|--------|-------------|-----------------|---------------------------|----------|--|

COVER SHEET

METAL WAREHOUSE
5955 ROCK FARM ROAD
APN: 150-260-19

Reno Tahoe Geo Associates, Inc.

### WADMIN23-0015 EXHIBIT D

TEL (775)853-910 FAX (775)853-919

SHEET INDEX

**(**)

- CONSTRUCTION AND NATURALS SHALL CONFIRM TO THE LATEST EDITIONS OF THE PROJECT PERSPECTATIONS, AND PROJECT PLANS AND OFFICE THAT SHALL CHANGE SCHEMETERS (SEPERATION) AND THE SELECTION OF THE SEL
- AL TRAFFIC CONTRIGUA AND MARRIAGUMEN, WITHIN THE WASHES COUNTY RIGHT-OF-MAY SHALL CONFROIL BOYCES, LTD SECTION 100 FM STANJANE STEPSIFICATIONS, WITHIN THE TRAVAL OF STEPSIFICATIONS, AND THE STANJANE OWNER ZORE TRAFFIC CONTRIGUA HAMBOON CURRENT EDITION. AND STEPSIFICATION OF STEPSIF
- MODIFICATIONS TO THE APPROVED PLANS REQUIRES REVIEW AND APPROVAL BY THE GWALER & ENGINEER, WORK PERFORMED WITHOUT WRITTEN APPROVAL WILL REGUIRE REMOVAL AT THE CONTRACTORS EXPENSE INTERS MAY EXIST THAT ARE NOT SHOWN ON THE FLAVES, INDIGIDADLY, AND REPITAL LOCATIONS OF EXTRING UNITES, ARE APPROXIMED BOAY. DO SOMEWHOLD, CONTROLL OF EXEMPTION LOCATIONS SHALL EXIST AND ALL LOCATION OF EXEMPTION LOCATIONS AND LOCATION OF SHORT LOCATION CONTROLL OF EXAMPLE AND ALL LOCATIONS AND AL
- THE APPROVED PLANS, PERVITS AND INSPECTION RECORDS MUST BE ON THE JOB SITE AT ALL TIMES
- TIES THE REPORTEDATION FOR CONTRACTOR OF OPERALE DESIGN INTERNAL THE DAMPING THE COMMISSION THE CONTRACTOR OF MORE IN MANY AND A CONTRACTOR SHALL DESIGN A MINIMAR IT DAMPING SHALL DAMPING THE COMMISSION OF MORE IN MAY AREA CONTRACTOR SHALL REPORT THE FROMESS TO THE RESIDENCE WHEN ZA HOUSE STEEL CONTRACTOR IN MAY AREA CONTRACTOR SHALL REPORT THE TRUMPSS TO THE RESIDENCE WHEN
- THE CONTRACTOR IS RESPONSIBLE FOR OBTAINING ALL NECESSARY PERMITS OUTSIDE OF AN UNFORESEEN CIRCUMSTANCE WATER WAIN SHUTDOWNS/INTERRUPTION OF SERVICE IS NOT PERMITTED
- PURSUE WORK IN A CONTINUOUS AND DILICENT MANNER TO ENSURE A TINELY COMPLETION OF THE PROJECT
- A MODERNA MINICAC SAFE TO REPORT OF MEMORY AND THE CONTRIBUTION OF DIMER THE CONTRIBUTION OF THE MEMORY SHALL NOT THE CONTRIBUTION OF THE MEMORY AND THE STATE OF THE CONTRIBUTION OF THE MEMORY AND THE STATE OF THE CONTRIBUTION OF THE MEMORY AND T ALL CONSTRUCTION SHALL BE CLOSELY COORDINATED WITH THE OWNER SO THAT THE QUALITY OF WORK CAN BE CHECKED FOR ASPROVAL
- WASTE FROM CONSTRUCTION ACTIVITIES SHALL BE RECYCLED, REUSED, OR DISPOSED OF IN ACCOMPANIE WITH LOCAL. STATE OF FEDERAL REQUIREMENTS CONTRACTOR SHALL MAINTAIN AND D'ERATE EQUIPMENT IN A MANNEY TO MINIMIZE THE POTENTIAL FOX SFILLS. SPILLS OF HAZARDOUS OF FLAMMACHE MATERIALS SHALL SE INMEDIATELY REPORTED TO THE OWNER OR OWNER REDRESENTATIVE ORDANCE WITH LOCAL, STATE OR FEDERAL REQUIREMENTS
- VEHICLE ACCIDENTS, MILIMES, SPILLS OR OTHER MOLERITS SHALL BE MAIDIAIDLY REPORTED TO THE OWIER OR OWNER REPRESENTATIVE CONTRACTOR SHALL OPENATE VEHICLES IN ACCORDANCE WITH STATE AND LOCAL REMINERADITS, VEHICLE AND EQUIPADIT OPENATORS SHALL BE PROPERLY LICENSED AND TRAINED.
- CONSTRUCTION STANDS AFER THAT HE AT DESIGNATED MEES COMMINATED WITH GIBBS OWNERS WAT DESIGNATE WHICH AREAS WAT HE WOMEN AFFER THAT DISCOVERED WAT BELLEGATED WHITH GIBBS OWNERS WAT DESIGNATION SHALL BE ATSWARDED FOR THE SECURITY OF ALL EXCHANGES WAS UNAFIEDED SO THE SECURITY OF ALL EXCHANGES WAS UNAFIEDED SO THE WAY THAT THE ALL EXCHANGES WAS UNAFIEDED SO THE WAY THAT THE WAY THE WAY THAT THE WAY THAT THE WAY THE WAY THE WAY THAT THE WAY THE WAY THE WAY THE WAY THE WAY THAT THE WAY THAT THE WAY THE WAY THE WAY THAT THE WAY THAT THE WAY THAT THE WAY THAT THE WAY THE WAY THE WAY THAT THE WAY THAT THE WAY THAT THE WAY THE WAY THAT THE WAY THAT THE WAY THE WA
- THE CONTRACTOR SHALL BE RESPONSIBLE FOR PROTECTION OF ALL ENSITING SURVEY MOVIMENTS AND SHALL REFLACE ANY MOVIMENTS GRUDENATED OR DAMAGED DIMING CONSTRUCTION AT HIS EXPENSE, REPLACEMENT SHALL BE PERFONED BY A LICENSED PROTESSIONAL LIAND SURVEY DIMING. NAME (2013) RO PHYS OLD WILKEN BANKSONYT ONE OMIGEN WILKSMAN TYPE CHARGES ONE OF STREET OF STREET STREET OF STREET STREET
- THE CONTRACTOR SHALL SUBMIT SHOP DRAWNES OF ALL MATERIALS TO BE USED ON THE SITE TO NOLICEE BIT NOT BE UNITED TO, AND PLC., MAY EXCENSE ASSESSANT BASE QUARTENDROS, PERSON FROMER, CAST BIT OF THE PROJECT EXCENSES PERSON, FROMER, AND SIGNS TO THE PROJECT EXCENSES PERSON FROMER, AND SIGNS TO THE PROJECT EXCENSES PERSON APPROVAL PRIOR TO THE MANUFACTURED BY USE OF SUCH TRESS.
- ALL QUANTINES SHOWN HERBIN ARE APPROXIMATE AND USED FOR PERMIT AND BOND PURPOSES ONLY. THEY SHALL NOT BE USED IN ARY MAY FOR BIDDING OR CONSTRUCTION. IT SHALL BE THE CONTRACTORS RESPONSIBILITY TO CONDUCT QUANTITY TRACE—OPES FOR BIDDING AND CONSTRUCTION PLRFOSES.
- IT SHALL BE THE RESPONSIBILITY OF THE CONFRACTOR TO VISIT AND MAKE HIS 0WM INTERPRETATIONS WITH REGARD TO MATERIALS, WETHOUS AND EQUIPMENT NECESSARY TO PERFORM THE WORK REQUIRED FOR THIS PROJECT.
- RE, EXCAVATION WITHIN 5' OF POWER POLE WILL REQUIRE SUPPORT FROM POWER COMPANY AT NO ADDITIONAL COST TO OWNER

DEMOLITION NOTES:

- THE CONTROLING SHALL ADJUST ALL DESTING UTILD'S DOES, AND PRANE AND CONESS, BOTH HORIZONTALLY AND NESTICALLY AS REQUIRED TO FIT THE YEN WORK THE CONTRACTION SHALL REPLACE AND APPLICATIONS. PLANTS AND SUPPLIAND DAMAGES WIRHOW RECOVERING SUPPLIANCE SHALL BE MOTHOR FITTH REPLACE AND APPLICATIONS. EXENSIA MANABERIS, AGMEDI SECRETI, UNITES ANO CHES PAGITES, ANO CHESS ANO CHESS AND CLAST THAT ARE NOT TO SE READED SHALL SE CRETETES PARK MUNICULO MANAS RESULTAR FROM THE CONTRIBUTION OFFICIATION IN ACCOUNTING WITH THE COSTA, AND SECRET MUNICULO MANAGE.
- ROSION CONTROL NOTES
- BEST MANAGEMENT PRACTICES SHALL BE IN PLACE FOR BUST CONTROL AND EMOSION CONTROL DURING CONSTRUCTION (CONT. LOGS, GRAVEL BASS, SLT FENCE)
- THE CONTRACTOR SHALL INCORPORATE AUGULATE DRAWAGE PROCEDURES WEREN THE CONSTRUCTION PRACES TO LUMNATE EXCESSIRE PROSENO, RO PROMING AUTO "PROTECT AUGULATE VIRGINATOR TIS AND PROFERTES FROM AN NETUX OF RUNDIFF OR SEDMENT, SEDMENTATION FENCING IS REQUIRED AT THE LIMITS OF GRADING
- THE CONTRACTOR SHALL MAINTAIN A BUST CONTROL PROGRAM INCLUDING WATERING OF OPEN AREAS. TIGATED WEEK, 30 FUCTINE BUST FROM THE SITE SHALL BE ALLOWED. CONTRACTOR SHALL ENHANCE EROSION CONTROL MEASURES IN THE FIELD
- PHORY TO CONSTRUCTION, CONTRACTOR SHELL:
  5.1 STABILIZE ENTRANCES AND EQUIPMENT PARKING AREAS;
  5.2 INSTALL SEDIMENT CONTROL DEVICES, AND
  5.3 INSTALL WASH DOWN AREA.
- UNION COMPLIANO OF THE PROCEST, MITHALLS DAYS OF COMPLIANO OF ANY PARCE, THE COMPACTOR SMALL
  6.1 BROWNE ALL COMPACTOR (AND CONTROL RESIDENCE)
  6.2 BROWNE ALL COMPACTOR PROCESSOR CONTROL MESSANDER (ATTRI-VERMANDIT URBOWNES AND ESTABLISHED), AND
  6.3 RECORDER DISSIDENCES AND CONTROL MADE SEED.
  6.3 RECORDER DISSIDENCES AND CONTROL MADE SEED.
- AND VEHICLES SHALL NOT TRAVEL BEYOND THE LIVITS OF GRADING TO PREVENT DISRUPTION OF NATIVE
- all areas disturred and tert undretloped for a period of more than 30 days shall be stardized by the application of dust pallarde, all areas lett undredened for more than 90 days shall be fyoro-seeded with an approved seed MIX and tackfer and shall be irrigated until firmly established STOCKPILED TOP SOILS AND VEGETATIVE STRIPPINGS ARE TO BE REAPPLIED TO DISTURBED SLOPE AREAS
- CONCENTRATED CONSTRUCTION FLOWS SHALL DE CHANNELIZED TO TEMPOPARY OF PERMANENT SEDIVENT TREATMEN FACILITIES SEDIMENT LADEN WATER SHALL NOT ENTER THE NATURAL DRAIMAGE OR PUBLIC STORM DRAIN SYSTEM.

## GRADING & EARTHWORK NOTES

- THE COMPACTOR SHALL FILLED REMAINED HAVE MEANING, RECEASING RECOVER, AND TEMPORARY AND REMAINED THE PROPERTY SHALL BE RECEASING WITH THE PROPERTY OF THE THE PROPERTY SHALL BE RECEASING WITH THE ACCORDANCE WITH THE REMAINED FOR ACCORDANCE WITH THE REMAINED FOR ACCORDANCE WITH THE REMAINED AND ACCORDANCE WITH THE REMAINED ACCORDANCE WITH THE ACCORDANC
- NO ESTIMATE OF EARTHWORK QUANTITIES HAS BEEN MADE FOR THIS PROJECT. EARTHWORK QUANTITIES SHALL BE PREPARED BY THE CONTRACTOR
- ALL EARTHWORK, CLEARING AND GRUBEING, SUBGRAUE PREPARATION, ETC. SHALL CONFORM OF THE STANDARD SPECIFICATIONS FOR PUBLIC WORKS CONSTRUCTION.

- SUL DIESE TO BE QUITTED FROM PROJECT INCLUDE:

  \$1 GROAND METRIAL (E.G. GROAND LATERAL) (E.G. TORAND LATERAL) (G.A. TORAND LATERAL)

  \$1 DORAND METRIAL (E.G. TORAND LATERAL)

  \$1 MATERIAL (G.A. TORAND LATERAL)

  \$1 MATERIAL (G.A.
- ELEVATIONS NOT SHOWN ON PLANS SHALL BE DETERMINED IN THE FIELD BY THE CONTRACTOR, OWNER SHALL APPROVE ALL ELEJATIONS
- THE CONTRACTOR SHALL GRACE ALL AREAS TO DRAW AND SHALL BE RESPONSIBLE FOR ELIMINATIVG ALL LOW SMOTS ON PRINCIPIO AREAS.
- NO FILL SHALL BE PLACED ON COMPACTED IN UNFAVORABLE WEATHER CONDITIONS, OVERLY WET, DRY OR FROZEN FILL SHALL NOT BE PLACED
- BERGE EDISMITIN AND GENATION SHALL CONSTRU WITH SETTIND 200.06 OF THE STRUMEN SECRETARING.
  BERGE SHOULD BE ANALEME IN SIMPE FEEL FROM GENES AND GROAND WHITE, FROM SIZE SHALL MARTIAN
  ALL DEFINITION OF THE SHALL BE MINIMUM & OF ITS LENGTH
  AD THEORESS SHALL BE MINIMUM & OF ITS LENGTH
  ALL MARKAIN SECTION GRANTY = 2 x 450
  OWERS SHALL ARRIVED FEEL BERGE PROJECT PRIDE TO STOCKPUING.
- USE DAUTION, MINI DIESTRA DUBBI UNES MANTAN PROFER CLEARANCE AS RECURED BY POUER COMPANY DURNIC CONSTRUCTION, EXCANATION WITHIN 5 OF A POLE WILL REQUIRE SUPPORT FROM POUER COMPANY AT NO ADDITIONAL ONLY.
- DRAINAGE SHALES, DITCHES, ERRIUS, AND OTHER EXISTING CONDITIONS SHALL BE PROTECTED IN PLACE OR RE-ESTIMBISHED TO EQUAL OR BETTER CONDITIONS, INCLUDING BUT NOT LIMITED TO SLOPE PROTECTION (BE AGREGATE ROCK).

### DUST CONTROL NOTES:

- CONTRACTOR IS RESPONSIBLE FOR PREVENTING CONTRICILIBRIE FUGITAE DUST FROM THE PROJECT'S DISTURBED AREAS TO DECOM ARRORNE ON A 7-DAY/MEEK, 24-HOUR/DAY BASIS FROM COMMENCEMENT OF THE PROJECT TO FINAL COMPLETION
- REQUIAR VACUUM ON SMEEPING OF PAMED SURFACES WHERE CONSTRUCTION IS OCCURRING WILL BE PERFORMED AT LEAST DALLY AND MORE CHEM IF NECESSARY TO REMOVE LIRT ON WASTE RESULTING FROM THE CONSTRUCTION
- STOCKPIED EARTHEN MATERIALS SHALL BE STABILIZED BY MANTANING A VISIBLE CRUST BY APPLYING ACEDIATE MOETURE. OR COVERING THE NATERIALS WITH A TARD TO PREDENT VISIBLE FLIGHTNE DUST EMISSIONS.
- ALL TRAIGES INFORMING DIE REPORTING DRIE, ROOK DIE DEEL METRIJAKS SHALL PREDENT SETLAZIË DE LOSS DE BLUK MATERIA, FROM HELES DE OTRERO PERMONE IN THE CARGO COMPARATION TROOK SERES, AND/OR TAULANE, ALL HALL TRAIDS DATS ERCOREEN WITH A THAP DE OF OTRES SUITAGE CAUSANE DE BLUK MATERIALS MATS CONTAIN BOUGH MODIFIE AND/OR DATS EXPERENSANT TO SEREDE FOUNTIE. DE DISCISSOS DATON TRANSPORTS DA DA LI TROOKS BOUGH MODIFIE AND FREEDAMO IS NOT LESS THAN SIK (6) NOMES, ALL MATERIALS NOT TO BE INCOMPONIEDD INTO THE WORK SHALL BE HALLD DATABLE OF THE HAVE BORN.
- OFF EQUIPMENT AND VEHICLES NOT IN USE, IDLING OF DIESEL ENONESS SHALL BE KEFT AT A MINIMUM SO FAR AS PRACTICAL.

  OFFERENCES SHALL MANURAZ CONSTRUCTIONS RELEASED, DEFIDEL AND OSCILULAR DESIGNATIONS OF SHALLDERS OF RESTING CONSTRUCTIONS OF SHALLDERS OF RESTING CONSTRUCTIONS OF SHALLDERS.

  OFFI EQUIPMENT AND VEHICLES NOT IN USE, IDLING OF DIESEL ENONESS SHALL BE KEFT AT A MINIMUM SO FAR AS PRACTICAL.

## MATERIAL TESTING:

- CONTRACTOR WILL CONTRACT WITH AND PROVIDE THIRD SPECIFICATIONS):

  COMPACTION OF ALL SOILS, HERE, ETC.
- DRIVEWAY & ACCESS NOTES


### **WADMIN23-0015 EXHIBIT D**

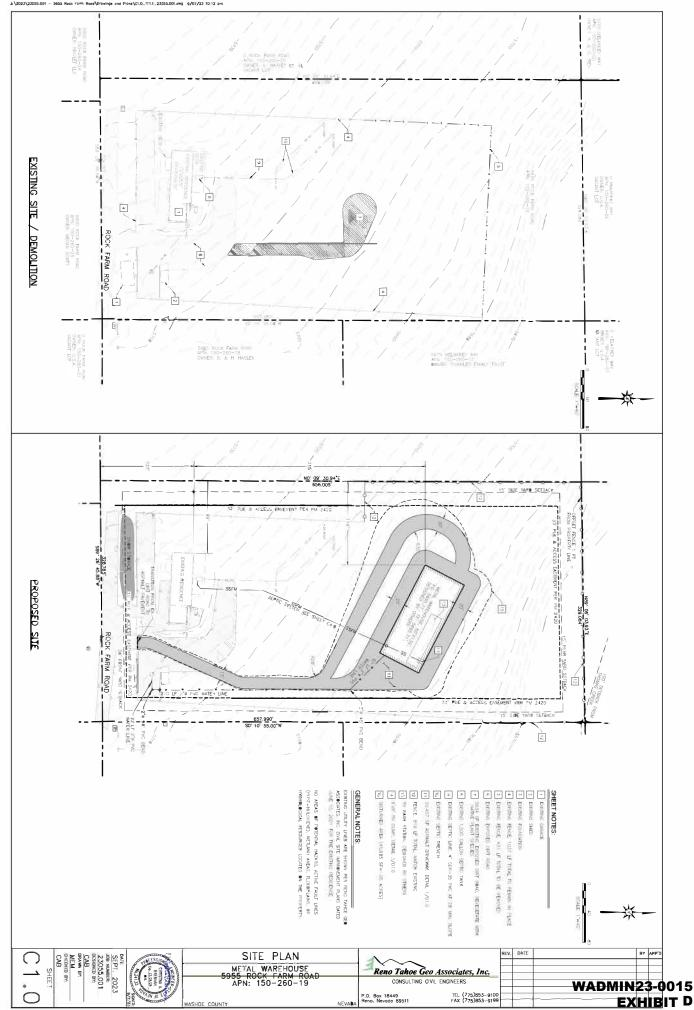
SEPT. 2023
JOB NUMBER:
23055,001
DESCRIPT BY:
CAB
DRAWN BY:
MEM
OHEOKED BY:

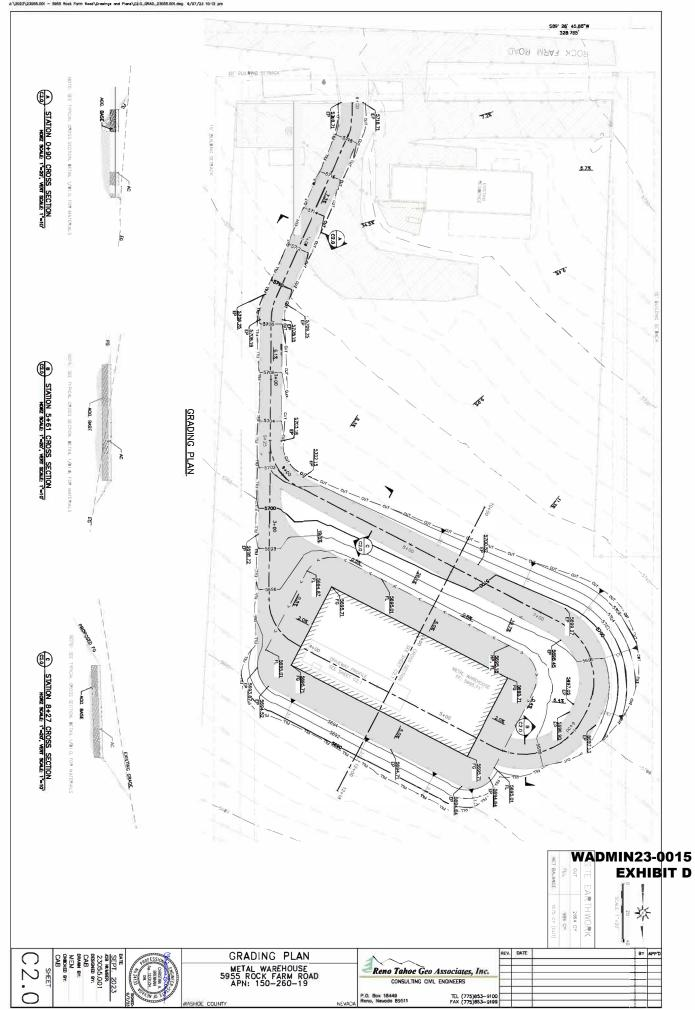


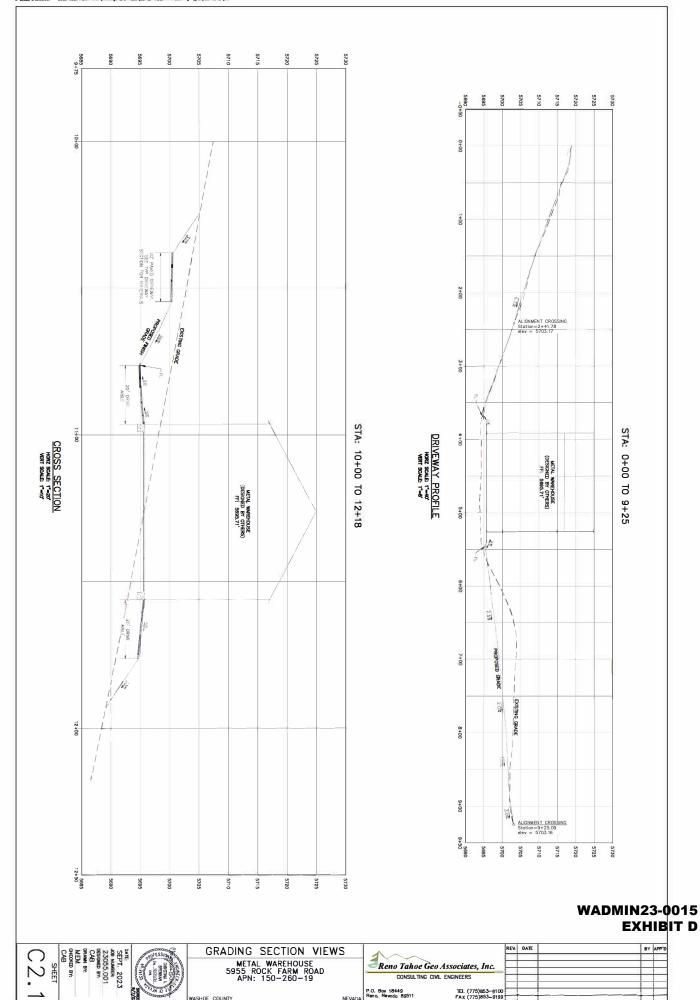
NOTES METAL WAREHOUSE 5955 ROCK FARM ROAD APN: 150-260-19


Reno Tahoe Geo Associates, Inc. TEL (775)853-9100 FAX (775)853-9199

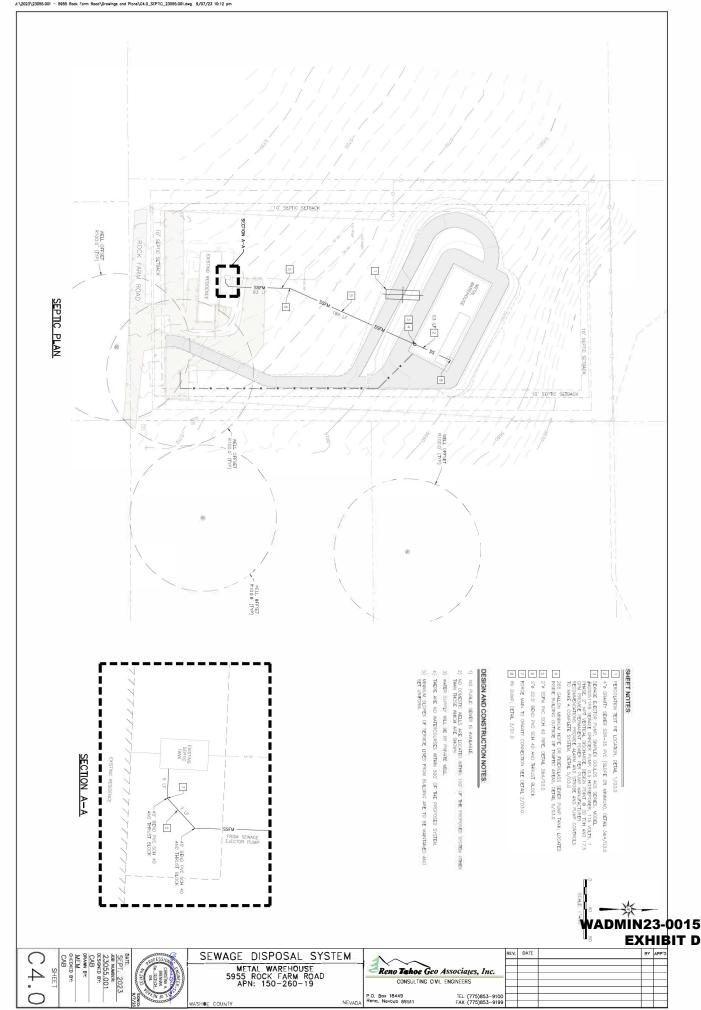


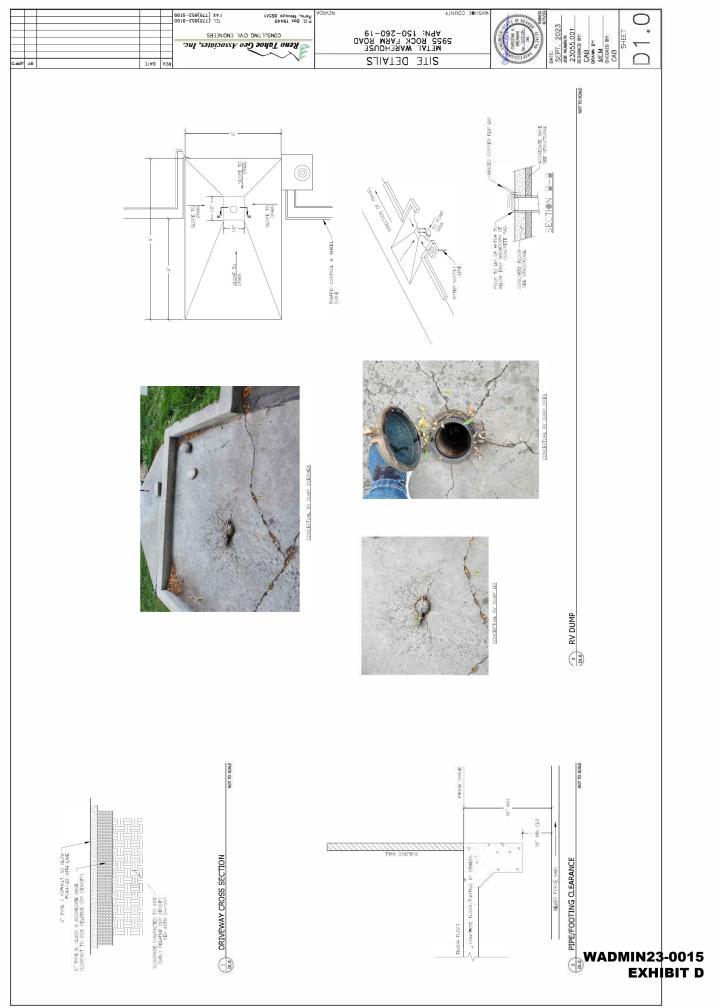


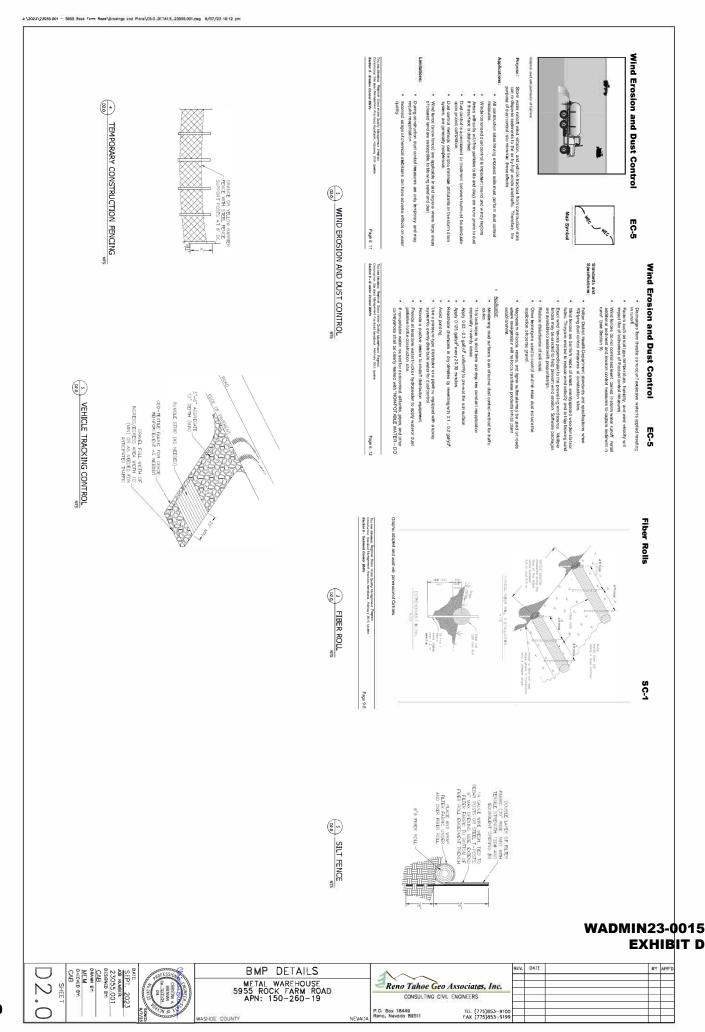












TEL (775)853-9100 FAX (775)853-9199