Community Services Department Planning and Building ADMINISTRATIVE PERMIT APPLICATION (Care for the Infirm see page 9)



Community Services Department Planning and Building 1001 E. Ninth St., Bldg. A Reno, NV 89520

Telephone: 775.328.6100

Washoe County Development Application

Your entire application is a public record. If you have a concern about releasing personal information, please contact Planning and Building staff at 775.328.6100.

Project Information	S	Staff Assigned Case No.:	
Project Name:			
Project Description:			
Project Address:			
Project Area (acres or square fe	et):		
Project Location (with point of reference to major cross streets AND area locator):			
Assessor's Parcel No.(s):	Parcel Acreage:	Assessor's Parcel No.(s):	Parcel Acreage:
Section(s)/Township/Range:			
	pe County approval	s associated with this applicat	tion:
Case No.(s).			
Applicant Inf	ormation (attach	additional sheets if necess	sary)
Property Owner:		Professional Consultant:	
Name:		Name:	
Address:		Address:	
	Zip:		Zip:
Phone:	Fax:	Phone:	Fax:
Email:		Email:	
Cell:	Other:	Cell:	Other:
Contact Person:		Contact Person:	
Applicant/Developer:		Other Persons to be Contacted:	
Name:		Name:	
Address:		Address:	
	Zip:	Zip:	
Phone:	Fax:	Phone: Fax:	
Email:		Email:	
Cell:	Other:	Cell: Other:	
Contact Person:	Contact Person: Contact Person:		
	For Office Use Only		
Date Received:	Initial:	Planning Area:	
County Commission District:	ounty Commission District: Master Plan Designation(s):		
CAB(s):		Regulatory Zoning(s):	

Property Owner Affidavit

Applicant Name: ____Hobey's Casino

The receipt of this application at the time of submittal does not guarantee the application complies with all requirements of the Washoe County Development Code, the Washoe County Master Plan or the applicable area plan, the applicable regulatory zoning, or that the application is deemed complete and will be processed.

STATE OF NEVADA

COUNTY OF WASHOE

Peter J. Mandas

(please print name)

being duly sworn, depose and say that I am the owner* of the property or properties involved in this application as listed below and that the foregoing statements and answers herein contained and the information herewith submitted are in all respects complete, true, and correct to the best of my knowledge and belief. I understand that no assurance or guarantee can be given by members of Planning and Building.

(A separate Affidavit must be provided by each property owner named in the title report.)

Assessor Parcel Number(s): 085-090-60

Printed Name Peter J. Mandas

analdes Signed

Address 5195 Sun Valley Blvd., Sun Valley, NV 89433

(Notary Stamp)

Subscribed and sworn to before me this <u>ZnJ</u> day of <u>Auguist</u>, <u>2019</u>.

eter J. Mondas

Notary Public in and for said county and state

My commission expires: March 16, 2022

*Owner refers to the following: (Please mark appropriate box.)

Owner

- Corporate Officer/Partner (Provide copy of record document indicating authority to sign.)
- Dever of Attorney (Provide copy of Power of Attorney.)
- Owner Agent (Provide notarized letter from property owner giving legal authority to agent.)
- Property Agent (Provide copy of record document indicating authority to sign.)
- □ Letter from Government Agency with Stewardship



Administrative Permit Application Supplemental Information

(All required information may be separately attached)

Chapter 110 of the Washoe County Code is commonly known as the Development Code. Specific references to administrative permits may be found in Article 808, Administrative Permits.

1. What is the type of project or use being requested?

2. What currently developed portions of the property or existing structures are going to be used with this permit?

3. What improvements (e.g. new structures, roadway improvements, utilities, sanitation, water supply, drainage, parking, signs, etc.) will have to be constructed or installed and what is the projected time frame for the completion of each?

4. What is the intended phasing schedule for the construction and completion of the project?

5. What physical characteristics of your location and/or premises are especially suited to deal with the impacts and the intensity of your proposed use?

6. What are the anticipated beneficial aspects or effect your project will have on adjacent properties and the community?

7. What will you do to minimize the anticipated negative impacts or effect your project will have on adjacent properties?

8. Please describe operational parameters and/or voluntary conditions of approval to be imposed on the administrative permit to address community impacts.

9. How many improved parking spaces, both on-site and off-site, are available or will be provided? (Please indicate on site plan.)

10. What types of landscaping (e.g. shrubs, trees, fencing, painting scheme, etc.) are proposed? (Please indicate location on site plan.)

11. What type of signs and lighting will be provided? On a separate sheet, show a depiction (height, width, construction materials, colors, illumination methods, lighting intensity, base landscaping, etc.) of each sign and the typical lighting standards. (Please indicate location of signs and lights on site plan.)

12. Are there any restrictive covenants, recorded conditions, or deed restrictions (CC&Rs) that apply to the area subject to the administrative permit request? (If so, please attach a copy.)

13. Utilities:

a. Sewer Service	
b. Water Service	

For most uses, the Washoe County Code, Chapter 110, Article 422, Water and Sewer Resource Requirements, requires the dedication of water rights to Washoe County. Please indicate the type and quantity of water rights you have available should dedication be required:

c. Permit #	acre-feet per year
d. Certificate #	acre-feet per year
e. Surface Claim #	acre-feet per year
f. Other, #	acre-feet per year

I. Title of those rights (as filed with the State Engineer in the Division of Water Resources of the Department of Conservation and Natural Resources):

Administrative Permit Development Application Submittal Requirements

- 1. Fees: See Master Fee Schedule. Bring payment with your application to Community Services Department (CSD). Make check payable to Washoe County. (Note: All fees are waived for Administrative Permits for "temporary occupancy for the care of the infirm" [see Washoe County Code Section 110.310.35(g)]; however, the Administrative Permit Application process is still required.)
- 2. **Development Application:** A completed Washoe County Development Application form.
- 3. **Owner Affidavit:** The Owner Affidavit must be signed and notarized by all owners of the property subject to the application request.
- 4. **Proof of Property Tax Payment:** The applicant must provide a written statement from the Washoe County Treasurer's Office indicating all property taxes for the current quarter of the fiscal year on the land have been paid.
- 5. **Application Materials:** The completed Administrative Permit Application materials. (Some Administrative Permits, due to the minor impact of the application, will not require some of the requirements. You are encouraged to meet with a planner to determine the applicability of individual requirements.)
- 6. **Title Report:** A preliminary title report, with an effective date of no more than one hundred twenty (120) days of the submittal date, by a title company which provides the following information:
 - Name and address of property owners.
 - Legal description of property.
 - Description of all easements and/or deed restrictions.
 - Description of all liens against property.
 - Any covenants, conditions and restrictions (CC&Rs) that apply.

Submit Title Report with "Original Packet" only. You may be requested to provide additional copies, but do not include Title Report in other copies of the packet.

7. Site Plan Specifications:

- a. Lot size with dimensions drawn using standard engineering scales (e.g. scale 1" = 100', 1" = 200', or 1" = 500') showing all streets and ingress/egress to the property.
- b. Show the location and configuration of all proposed buildings (with distances from the property lines and from each other), all existing buildings that will remain (with distances from the property lines and from each other), all existing buildings that will be removed, and site improvements on a base map with existing and proposed topography expressed in intervals of no more than five (5) feet.
- c. Show the location and configuration of wells, septic systems and leach fields, overhead utilities, water and sewer lines, and all easements.
- d. Show locations of parking, landscaping, signage and lighting.
- 8. **Traffic Impact Report:** Traffic impact reports are required whenever the proposed development project will generate 80 or more weekday peak hour trips as determined using the latest edition Institute of Transportation Engineers (ITE) trip generation rates or other such sources as may be accepted by the Engineering and Capital Projects. Projects with less than 200 peak hour trips may not need to perform an impact analysis for future years. Traffic consultants are encouraged to contact Engineering and Capital Projects staff prior to preparing a traffic impact report. (See attached Traffic Impact Report Guidelines.)

9. Floor Plan Specifications:

- a. If the project involves the use or construction of a building, include floor plans of the building(s).
- b. If the project involves the construction of an addition to a building or expansion of previously constructed structures, include floor plans of the existing and proposed construction.
- 10. Landscaping: Landscaping plans may be required. If required, a landscape plan must include: a soils evaluation; color and type of building material, such as fencing material; type of plant material; location of plant material and proposed maintenance schedule; size of plant material at planting and size of plant material at full maturation; type and amount of mulch material; and an irrigation plan.
 - a. **Planting Plan Specifications.** The planting plan must include all necessary information to satisfy Washoe County Code Section 110.412.60 Planting Standards.
 - Location, spacing, size, and genus and/or species of proposed plantings, and identification of existing plants.
 - Existing vegetation, natural features, and site improvements on adjoining properties within ten (10) feet of the property line.
 - Plant list which includes the following: quantity of proposed plants; existing plants to remain; number of proposed trees; number of existing trees to be preserved; amount of paved area; and the amount of turf.
 - b. **Irrigation Plan Specifications.** The irrigation plan must include all necessary information to satisfy Washoe County Code Section 110.412.65 Irrigation Standards.
 - Location, size, and specifications of water source(s), water mains, meter(s), valves, and the controller.
 - Temporary or permanent water irrigation systems.
 - Specifications of irrigation equipment identified by manufacturer's name and equipment identification number.
 - An approved backflow prevention device is required on all landscape irrigation systems.
- 11. **Signage Plan:** Show the location and configuration of all proposed signage including sign dimensions, sign materials, and methods and intensity of lighting.
- 12. Lighting Plan: Show the location and configuration of all proposed exterior lighting including a detail of the parking lot light fixtures, pole heights, security lighting, and wall mounted illumination fixtures. Parking lot areas shall be depicted showing lumen isolines demonstrating compliance with the provisions of the Washoe County Development Code.
- 13. **Building Elevations:** All buildings and structures including fences, walls, poles and monument signs proposed for construction within the project shall be clearly depicted in vertical architectural drawings provided in accurate architectural scale. All architectural elevations from all building faces shall be presented.
- 14. Packets: Three (3) packets and flash drive or DVD. One (1) packet must be labeled "Original" and must include the fee schedule (including the appropriate fees) and the original signed and notarized Owner Affidavit. Each packet shall include one (1) 8.5" x 11" reduction of any applicable site plan, development plan, and/or application map. These materials must be readable. Labeling on these reproductions should be no smaller than 8 point on the 8½ x 11" display. Large format sheets should be included in a slide pocket(s). Any specialized reports identified above shall be included as attachments or appendices and be annotated as such.
- Notes: (i) Application and map submittals must comply with all specific criteria as established in the Washoe County Development Code and/or the Nevada Revised Statutes.

- (ii) Appropriate map engineering and building architectural scales are subject to the approval of Planning and Building and/or Engineering and Capital Projects.
- (iii) All oversized maps and plans must be folded to a 9" x 12" size.
- (iv) Based on the specific nature of the development request, Washoe County reserves the right to specify additional submittal packets, additional information and/or specialized studies to clarify the potential impacts and potential conditions of development to minimize or mitigate impacts resulting from the project. No application shall be processed until the information necessary to review and evaluate the proposed project is deemed complete by the Director of Planning and Building.
- (v) **Labels:** If there is a mobile home park within five hundred (500) feet of the proposed project, the applicant is required to submit three (3) sets of mailing labels for every tenant residing in the mobile home park.

HOBEY'S CASINO

ILLUMINATED EMD PYLON STRUCTURE

CONTRA	CTOR
--------	------

These Plans Are Prepared And Submitted By Contractor As An Exemption To NRS 623.330 For Work Under The Contractor's Licence Category Authorized NRS 624

YESCO LLC

Company Name

0074289 / 0074290 Contractor Licence Number

JIM GRANDE

Plans Prepared By

(Please Print) Contractor Representative OR Master or Q.I. Plumbing or Electrical and Number

GILBERT SANCHEZ

Digitally signed by Gil Sanchez Date: 2019.07.31 17:10:46-07'00'

Signature





800-B Bennie Lane Reno, NV 89512 Office: 775.359.3131

NV. CONTRACTOR LICENSE NO. 0074289 / 0074290

Notice to the Customer his drawing was created to assist you n visualizing our proposal. The idea erein are the property of YESC(ain are the property of YESC nission to copy or revise this drawin only be obtained thru then agreement with YESC

©2018 by YESCO LLC All rights reserved

please refer to the detail drawing for the approved color specifications.

Note: The cost of providing electrical w o the sign area, all required permits anu all special inspections are no included in his sign proposal.

lote: The proportion of signs shown on uilding and landscape area photos is an

CLIENT HOBEY'S CASINO

5195 SUN VALLEY BLVD ADDRESS:

SUN VALLEY, NV 89433 CITY

ADAM KEEFER ACCOUNT EXECUTIVE:

DESIGN	IER	DATE
	BRENT	5/6/19
Λ	BRENT	6/13/19

APPROVAL

CUSTOMER DATE

LANDLORD DATE

DESIGN DATE

SALES DATE

DATE ESTIMATING

DATE

DESIGN NUMBER **OPY-23573**

CV-1

ARCHIVE NUMBER

SUBVEY

SHEET

All Electronic message display (EMD) signs shall require the approval of an Administrative Permit by the Board of Adjustment

Permanent Sign Regulations by Principal Use Type of Sites

Principal Use Type: Regional Recreation, Travel & Tourism

Freestanding Signs

Max Number Per Site: 1 per site frontage

Max Height: 20'-00"

Max Size per Sign: 120 sq. ft. or up to 300 sq. ft. with AP

Max Sign Area per Site: 1 sq. ft per Linear Site Frontage Linear Site Frontage: 644.79'

Proposal

Number of Freestanding Signs: 1 per site frontage

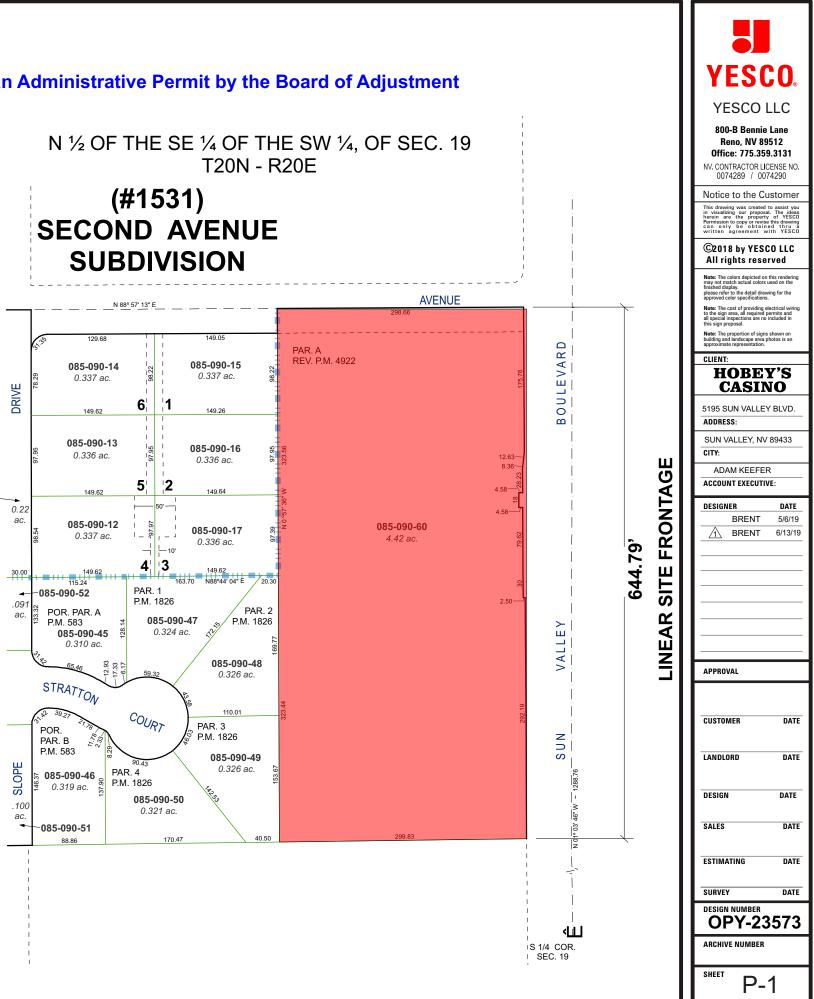
Height of Proposed Freestanding Sign: 20'-00"

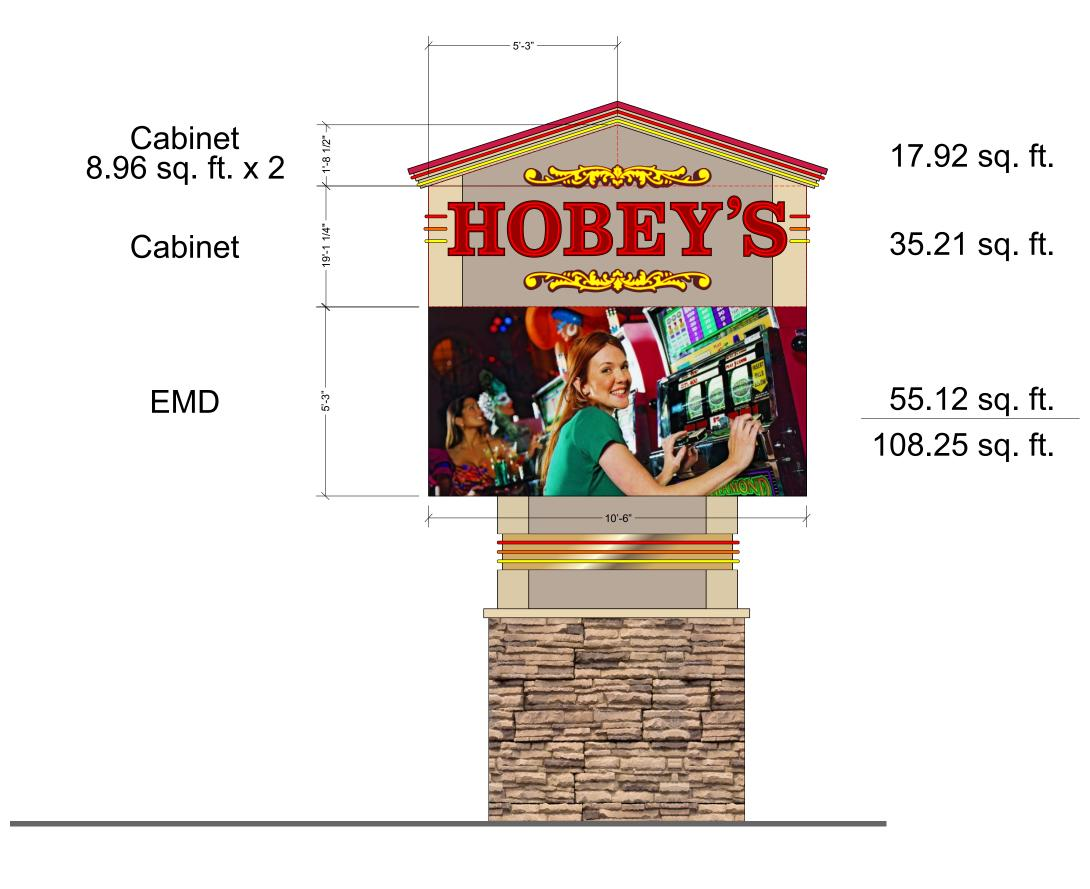
(A freestanding EMD sign structure shall not exceed 12' in height and shall be a monument sign, unless the EMD is placed on a property with a Regional Recreation, Travel & Tourism use type)

Size of Proposed Freestanding Sign: 108.25 sq. ft. (120 sq. ft. allowed)

Size of EMD: 55.12 sq. ft. (An EMD shall not exceed 50% of the allowable sign display area.)

Max Sign Area per Site: 644.79' sq. ft.





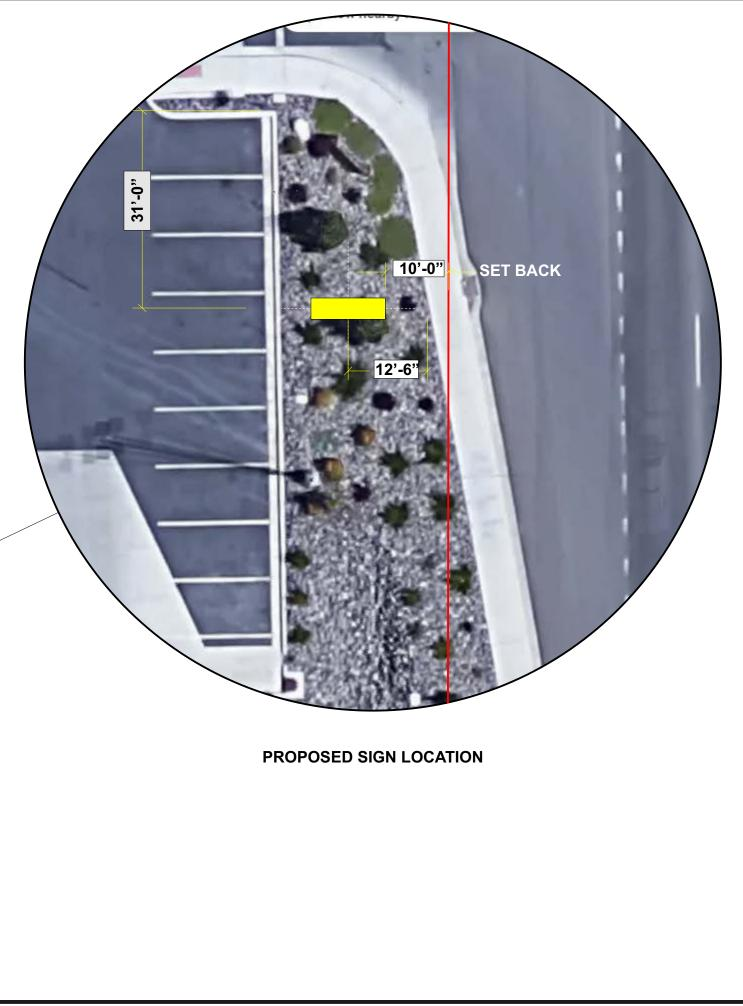


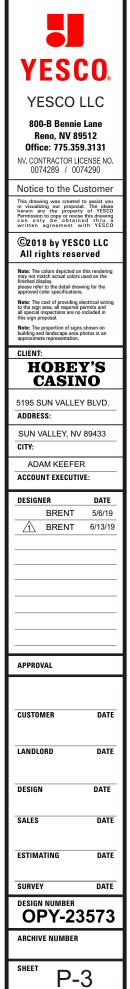
PY-1 D/F ILLUMINATED EMD PYLON SQ. FOOTAGE (1) REQ'D SCALE: 3/8" SCALE: 3/8" = 1'-0" Allowable sq. footage 120 sq. ft.

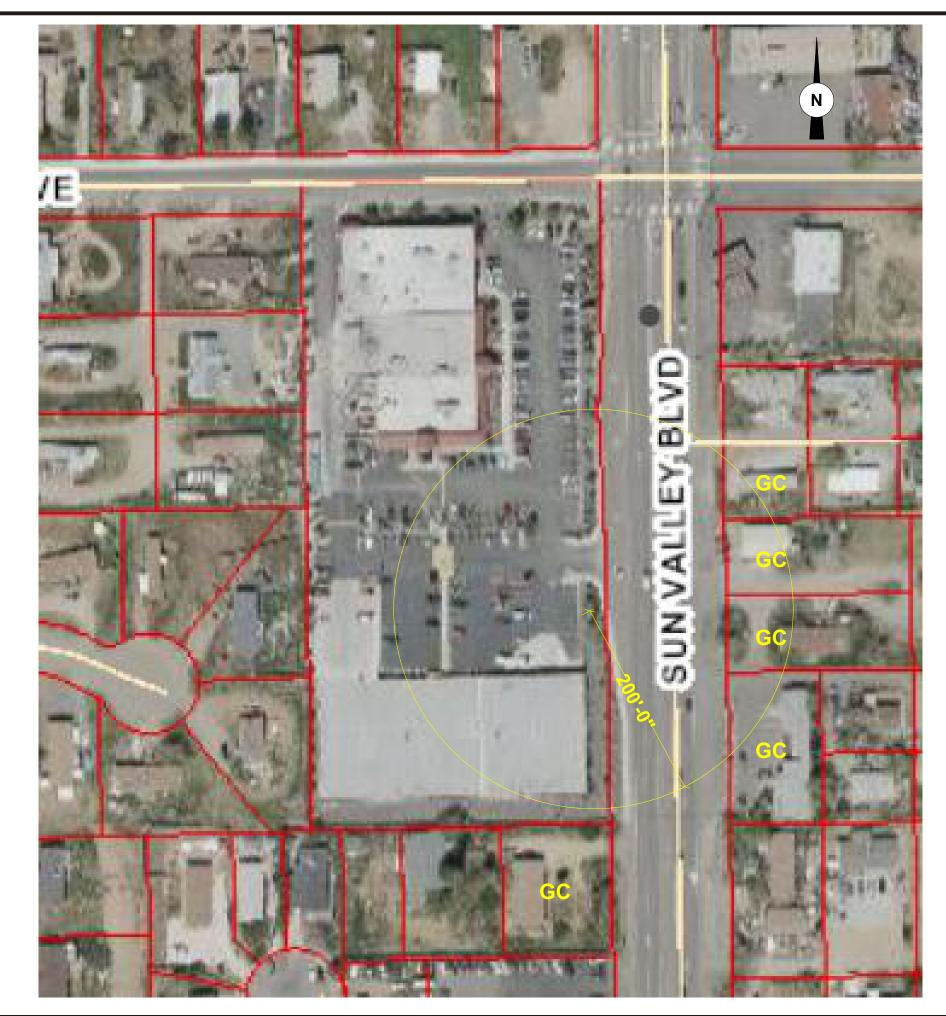
EMD 45.93% of allowable sq. footage

YESCO.		
YESCO LLC		
800-B Bennie Lane Reno, NV 89512		
Office: 775.359.3131		
NV. CONTRACTOR LICENSE NO. 0074289 / 0074290		
Notice to the Customer This drawing was created to assist you in visualizing our proposal. The ideas		
This drawing was created to assist you in visualizing our proposal. The ideas herein are the property of YESCO Permission to copy or revise this drawing can only be obtained thru a written agreement with YESCO		
©2018 by YESCO LLC All rights reserved		
Note: The colors depicted on this rendering may not match actual colors used on the finished display. please refer to the detail drawing for the approved color specifications.		
Note: The cost of providing electrical wiring to the sign area, all required permits and all special inspections are no included in this sign proposal.		
Note: The proportion of signs shown on building and landscape area photos is an approximate representation.		
HOBEY'S CASINO		
5195 SUN VALLEY BLVD. ADDRESS:		
SUN VALLEY, NV 89433		
ADAM KEEFER		
DESIGNER DATE		
BRENT 5/6/19		
BRENT 5/6/19 ABRENT 6/13/19		
BRENT 5/6/19 Image: Approval 6/13/19 Image: Approval Image: Approval		
BRENT 5/6/19 ① BRENT 6/13/19 ○ ○ ○		
BRENT 5/6/19 APPROVAL CUSTOMER DATE LANDLORD DATE DESIGN DATE		
BRENT 5/6/19 ABRENT 6/13/19 CUSTOMER DATE LANDLORD DATE DESIGN DATE SALES DATE ESTIMATING DATE SURVEY DATE		
BRENT 5/6/19 BRENT 6/13/19 BRENT 6/13/19 APPROVAL CUSTOMER DATE LANDLORD DATE DESIGN DATE SALES DATE ESTIMATING DATE		
BRENT 5/6/19 BRENT 6/13/19 BRENT 6/13/19 APPROVAL CUSTOMER DATE LANDLORD DATE DESIGN DATE SALES DATE ESTIMATING DATE SURVEY DATE DESIGN NUMBER		
BRENT 5/6/19 BRENT 6/13/19 BRENT 6/13/19 APPROVAL APPROVAL LANDLORD DATE DESIGN DATE SALES DATE ESTIMATING DATE SURVEY DATE DESIGN NUMBER OPY-23573		










NO RESIDENTIALLY ZONED PARCELS WITHIN 200' OF EMD

NO OTHER EMD'S WITHIN 200' OF PROPOSED EMD

VEOC	
YESC	JU.
YESCO L	LC
800-B Bennie Reno, NV 89	
Office: 775.359	.3131
NV. CONTRACTOR LIC 0074289 / 007	4290
Notice to the Cu	
This drawing was created t in visualizing our proposal herein are the property Permission to copy or revise can only be obtaine written agreement wi	
©2018 by YESC All rights reser	
Note: The colors depicted on t may not match actual colors u finished display. please refer to the detail drawi approved color specifications.	this rendering sed on the ing for the
Note: The cost of providing ele to the sign area, all required pr all special inspections are no i	
this sign proposal. Note: The proportion of signs building and landscape area pl approximate representation.	shown on
CLIENT:	
HOBE Y CASIN	7'S 10
5195 SUN VALLEY ADDRESS:	BLVD.
SUN VALLEY, NV	89433
CITY: ADAM KEEFER	,
ACCOUNT EXECUTIV	
DESIGNER	DATE
	DATE
BRENT BRENT	5/6/19 6/13/19
	5/6/19
	5/6/19
	5/6/19
	5/6/19
	5/6/19
BRENT	5/6/19
	5/6/19
APPROVAL	5/6/19 6/13/19
BRENT	5/6/19
APPROVAL BRENT	5/6/19 6/13/19
APPROVAL CUSTOMER	5/6/19 6/13/19
APPROVAL CUSTOMER	5/6/19 6/13/19
APPROVAL CUSTOMER LANDLORD	5/6/19 6/13/19 DATE
APPROVAL CUSTOMER LANDLORD DESIGN SALES	5/6/19 6/13/19 0/13/19 0/13/19 0/13/19 0/13/19 0/13/19 0/13/19 0/13/19 0/13/19 0/13/19 0/13/19 0/13/19 0/13/19 0/13/19
APPROVAL CUSTOMER LANDLORD DESIGN	5/6/19 6/13/19 DATE DATE DATE
APPROVAL CUSTOMER LANDLORD DESIGN SALES	5/6/19 6/13/19 0/13/19 0/13/19 0/13/19 0/13/19 0/13/19 0/13/19 0/13/19 0/13/19 0/13/19 0/13/19 0/13/19 0/13/19 0/13/19
BRENT BRENT BRENT BRENT BRENT BRENT BRENT BRENT SUPPROVAL BRENT SALES ESTIMATING SURVEY DESIGN NUMBER	5/6/19 6/13/19 0/13/19 0/13/19 0/13/19 0/13/19 0/13/19 0/19 0/19 0/19 0/19 0/19 0/19 0/19 0
BRENT SUBJES ESTIMATING SURVEY	5/6/19 6/13/19 0/13/19 0/13/19 0/13/19 0/13/19 0/13/19 0/19 0/19 0/19 0/19 0/19 0/19 0/19 0
APPROVAL CUSTOMER LANDLORD DESIGN SALES ESTIMATING SURVEY DESIGN NUMBER OPY-23	5/6/19 6/13/19 0/13/19 0/13/19 0/13/19 0/13/19 0/13/19 0/19 0/19 0/19 0/19 0/19 0/19 0/19 0



MANUFACTURE AND INSTALL (1) ONE D/F ILLUMINATED PYLON SIGN W/ LED DISPLAY.

S		
DISPOSE EXISTING PYLON SIGN		
'PE	STANDING SEAM METAL TO MATCH BUILDING.	
UMINATION	RED & YELLOW 1" SLOAN LED STRIPES MOUNTED TO MOLDING.	
2″ DEEP FABRIC	ATED ALUMINUM	
	INTERNAL LED BEHIND PUSH-THRU Color & Texture to Match Building.	
OUTED OUT ALI	JMINUM	
NISH	COLOR & TEXTURE TO MATCH Building.	
	E ACRYLIC PUSH-THRU T VINYL OVERLAY	
NYL	3 COLORS - SEE COLOR KEY	
GHTING SIDE COLOR ETURN COLOR OUNTING	15 mm CLEAR RED NEON DARK RED (TBD) GOLD BRUSHED ALUMINUM FLUSH TO TOP CABINET FACE	
XEL SPACING D COLOR ABINET	10 mm FULL COLOR 10'-6" X 5'-3"	
4" DEEP FABRICATED ALUMINUM		
IVEAL NISH	GOLD BRUSHED ALUMINUM Color & Texture to Match Building.	
ED, AMBER & YELLOW 1" SLOAN LED STRIPES. TEADY BURN. FLUSH MOUNT TO TOP CABINET ND REVEAL ON POLE COVER.		
NGLE IRON & DUROCK WITH CULTURED Edgestone to match building. 3" cap to E fabricated aluminum.		
ESIND ENG. DRAWING REQ'D. YESIND ELEC. HOOKUP INCLUDED YESIND		

ROOF LINE SUPPLY / JOHN MORENO 775-323-0747 MATCH 18" VERTICAL SEAM "COLONIAL RED" USED AT HOBEY'S.

INET	3	K	EY	
------	---	---	----	--

VINYL 3630-012 YELLOW (ORNAMENT FACE)

VINYL 3639-44 ORANGE (ORNAMENT FACE)

VINYL 3639-69 DURANODIC (ORNAMENT FACE)

PAINT SW 7588 SHOW STOPPER - SATIN FINISH (INSIDE OF OPEN CHANNEL LETTERS)

PAINT SW 9081 REDEND POINT - SATIN FINISH W/ MEDIUM TEXCOTE.

PAINT SW 6115 TOTALLY TAN - SATIN FINISH W/ MEDIUM TEXCOTE.

NOTE: UNLESS OTHERWISE NOTED, THE COLORS DEPICTED ON THIS RENDERING MAY NOT MATCH ACTUAL COLORS ON FINISHED DISPLAY. PLEASE REFER TO COLOR-CALLOUTS AND THEIR APPROPRIATE VENDOR SPECIFIED SAMPLES FOR APPROVED COLOR SPECIFICATIONS


YESCO .
YESCO LLC
800-B Bennie Lane
Reno, NV 89512 Office: 775.359.3131 NV. CONTRACTOR LICENSE NO.
Notice to the Customer
This drawing was created to assist you in visualizing our proposal. The ideal permission to copy or revise this drawing can only be obtained thru a written agreement with YESCO
©2018 by YESCO LLC All rights reserved
Note: The colors depicted on this rendering may not match actual colors used on the finished display. please refer to the detail drawing for the approved color specifications.
Note: The cost of providing electrical wiring to the sign area, all required permits and all special inspections are no included in this sign proposal.
Note: The proportion of signs shown on building and landscape area photos is an approximate representation.
HOBEY'S CASINO
5195 SUN VALLEY BLVD. Address:
SUN VALLEY, NV 89433
ADAM KEEFER ACCOUNT EXECUTIVE:
DESIGNER DATE BRENT 5/6/19 ① BRENT 6/13/19
APPROVAL
CUSTOMER DATE
LANDLORD DATE
DESIGN DATE
SALES DATE
ESTIMATING DATE
SURVEY DATE
DESIGN NUMBER OPY-23573
ARCHIVE NUMBER
SHEET P-5

EMD TO DISPLAY STATIC COPY ONLY

STATIC COPY TO DISPLAY FOR A MINIMUM OF 8 SECONDS WITH INSTANTANEOUS TRANSITION FROM ONE MESSAGE TO THE NEXT

EMD TO OPERATE AT A BRIGHTNESS LEVEL OF NOT MORE THAN 0.3 FOOT-CANDLES ABOVE AMBIENT LIGHT.

EMD TO BE EQUIPPED WITH A AMBIENT LIGHT SENSOR TO AUTOMATICALLY DIM TO MEET CODE REQUIREMENTS.



NIGHTTIME VIEW





NV. CONTRACTOR LICENSE NO. 0074289 / 0074290

Notice to the Customer This drawing was created to assist you in visualizing our proposal. The ideas herein are the property of YESCO Permission copy or revise this drawing can only be obtained thrue a written agreement with YESCO

©2018 by YESCO LLC All rights reserved

Note: The colors depicted on this rendering may not match actual colors used on the finished display. please refer to the detail drawing for the approved color specifications.

Note: The cost of providing electrical wirin to the sign area, all required permits and all special inspections are no included in this sign proposal.

Note: The proportion of signs shown on building and landscape area photos is an approximate representation.

CLIENT: HOBEY'S CASINO

5195 SUN VALLEY BLVD. ADDRESS:

SUN VALLEY, NV 89433

ADAM KEEFER

DESIGN	IER	DATE
	BRENT	5/6/19
Λ	BRENT	6/13/19

APPROVAL

CUSTOMER DATE

LANDLORD DATE

DESIGN DATE

SALES DATE

ESTIMATING DATE

IRVEY DATE

SURVEY

OPY-23573

P-6

ARCHIVE NUMBER

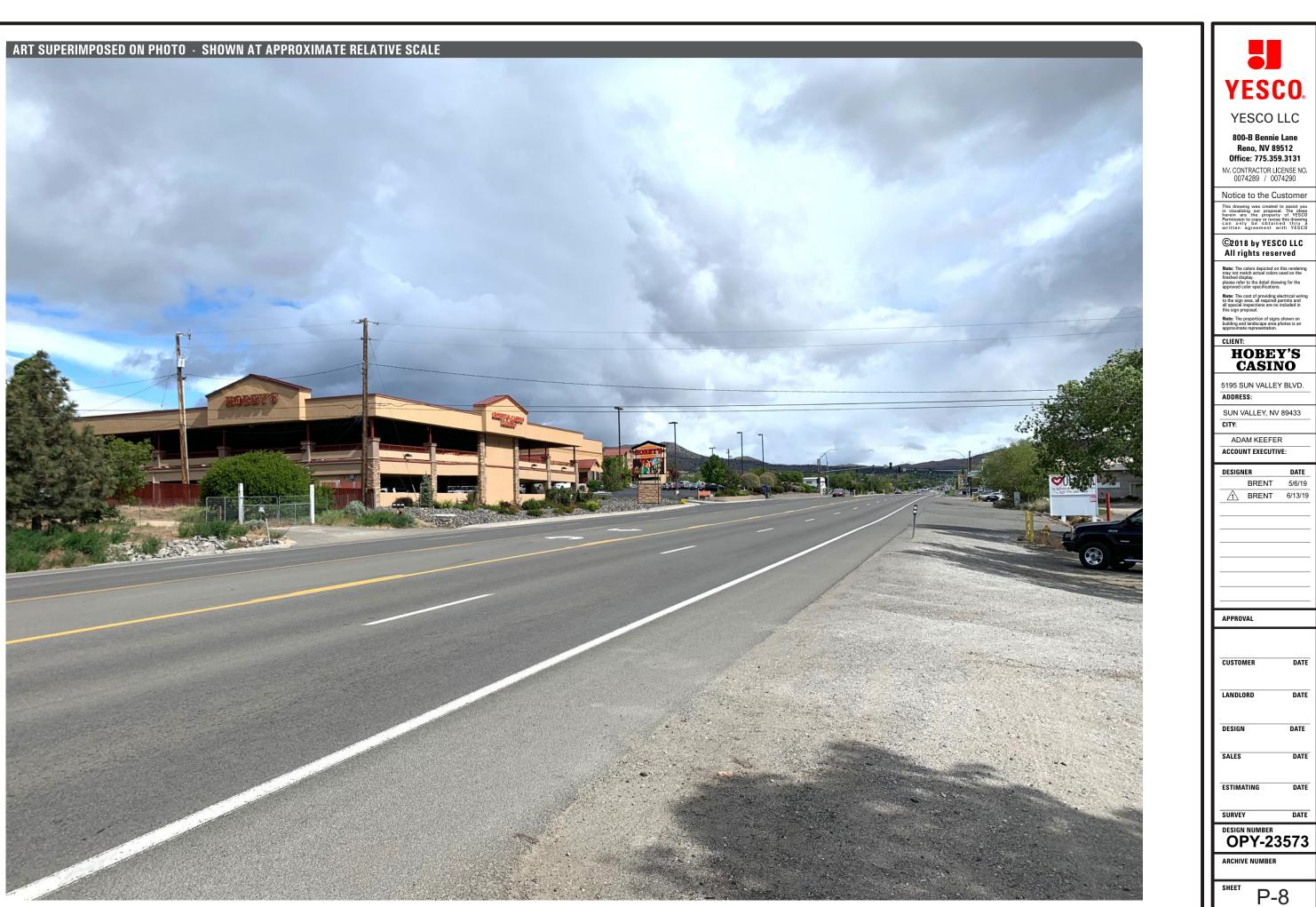
SHEET





YESCO _®
YESCO LLC
800-B Bennie Lane Reno, NV 89512
Office: 775.359.3131
NV. CONTRACTOR LICENSE NO. 0074289 / 0074290
Notice to the Customer
This drawing was created to assist you in visualizing our proposal. The ideas herein are the property of YESCO Permission to copy or revise this drawing can only be obtained thru a written agreement with YESCO
-
©2018 by YESCO LLC All rights reserved
Note: The colors depicted on this rendering may not match actual colors used on the finished display. please refer to the detail drawing for the approved color specifications.
Note: The cost of providing electrical wiring to the sign area, all required permits and all special inspections are no included in this sign proposal.
Note: The proportion of signs shown on building and landscape area photos is an approximate representation.
CLIENT: HOBEY'S
CASINO
5195 SUN VALLEY BLVD. Address:
SUN VALLEY, NV 89433
ADAM KEEFER
ACCOUNT EXECUTIVE:
DESIGNER DATE BRENT 5/6/19
BRENT 5/0/19
APPROVAL
CUSTOMER DATE
LANDLORD DATE
DESIGN DATE
SALES DATE
ESTIMATING DATE
SURVEY DATE
DESIGN NUMBER OPY-23573
ARCHIVE NUMBER
SHEET P-7





APPROVAL	
CUSTOMER	DATE
LANDLORD	DATE

DESIGN	DATE
SALES	DATE



ENTRANCE SIGN TO BE REMOVED



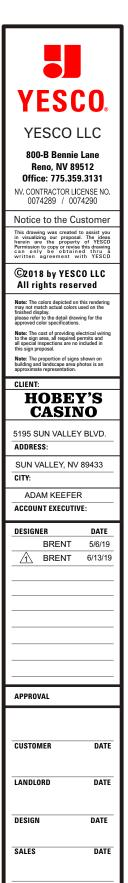
TWO PINE TREES TO BE RELOCATED ON THE PROPERTY



PROPOSED EMD SIGN AT SOUTH EAST ENTRANCE



ROCK GROUND COVER TO BE RESTORED AROUND THE BASE OF THE NEW EMD SIGN



ESTIMATING DATE

SURVEY

DATE

DESIGN NUMBER **OPY-23573**

P-9

ARCHIVE NUMBER

SHEET



EXISTING EMD SIGN STRUCTURE TO BE REMOVED TO GRADE

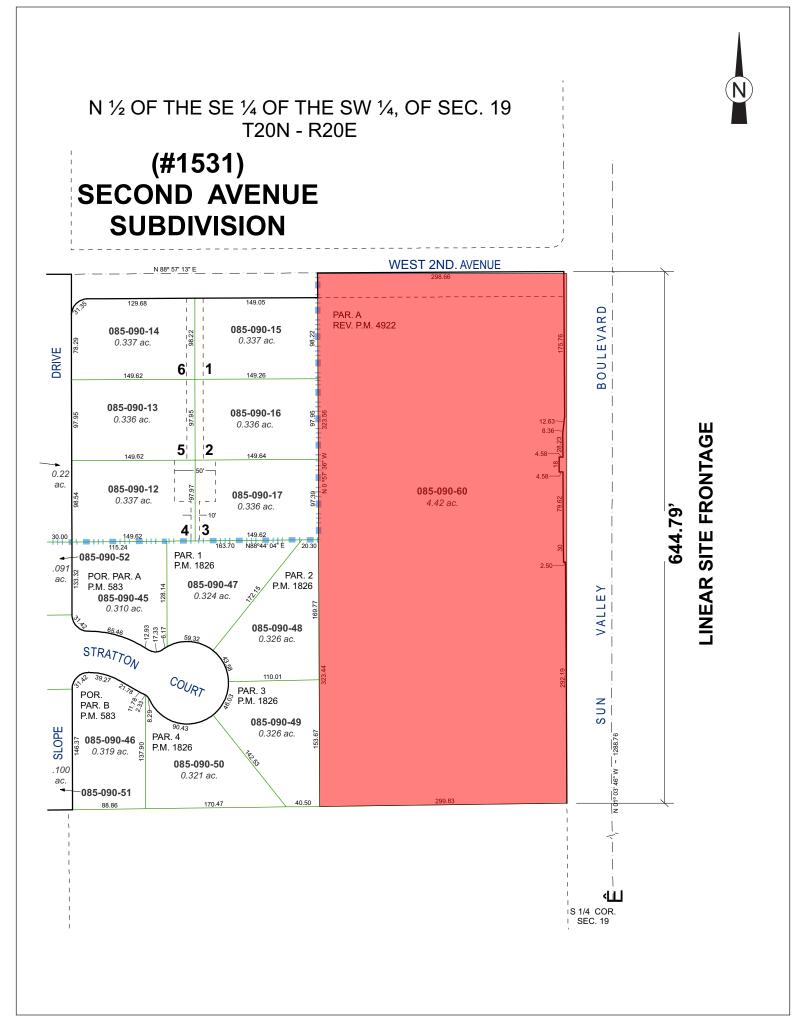


ROCK GROUND COVER TO BE RESTORED AT BASE OF SIGN LOCATION





YESCO _®
YESCO LLC
800-B Bennie Lane Reno, NV 89512 Office: 775.359.3131 NV. CONTRACTOR LICENSE NO. 0074289 / 0074290
Notice to the Customer
This drawing was created to assist you in visualizing our proposal. The ideas herein are the property of YESCon can only be obtained thru a written agreement with YESCO
©2018 by YESCO LLC All rights reserved
Note: The colors depicted on this rendering may not match actual colors used on the finished display, please refer to the detail drawing for the opproved color specifications. Note: The cost of providing electrical wiring to the sign area, all required permits and aispept impectors are no included in this sign proposal. Note: The proportion of signs shown on building and landscape area photos is an opproximate representation.
HOBEY'S CASINO
5195 SUN VALLEY BLVD. Address:
SUN VALLEY, NV 89433
ADAM KEEFER
DESIGNER DATE
BRENT 5/6/19
<u>/1</u> BRENT 6/13/19
APPROVAL
CUSTOMER DATE
LANDLORD DATE
DESIGN DATE
SALES DATE
ESTIMATING DATE
SURVEY DATE
DESIGN NUMBER OPY-23573
ARCHIVE NUMBER
^{SHEET} P-10



Washoe County Treasurer Tammi Davis

ccount De	tail					
						Disclaimer
	Back to Account	Detail Char	ge of Address	Print t	his Page	ALERTS: If your real
Collection	Cart		property taxes are			
	Collection	Cart	Total Chec 50.00	kout Vie	N	delinquent, the search results displayed may not reflect the correct amount owing. Please contact our office
Pay Online	9					for the current amount due.
		he oldest charge f	ïrst.			
Total Du	nyment option: ne \$95,295.56 Due \$23,899.00	ADD TO) CART			 For your convenience, online payment is available on this site. E-check payments are accepted without a fee However, a service
						fee does apply for online credit card
Washoe Co	ounty Parcel Inf	ormation				payments.
	arcel ID		Status		Last Update	See Payment Information for details
	8509060		Active	8	/14/2019 2:07:35 AM	
Current Owner: SITUS: HOBEY'S INC 5195 SUN VALLEY BLVD WASHOE COUNTY NV						Pay By Check Please make checks payable to: WASHOE COUNTY TREASURER
SUN VALLEY, NV 89433 Taxing District Geo CD: 4020						Mailing Address: P.O. Box 30039 Reno, NV 89520-3039 Overnight Address: 1001 E. Ninth St., Ste D140
			Reno, NV 89512-2845			
Section Lot	A Block Range 20	SubdivisionName	_REVERSION To	ownship 20		
Tay Bill (C	lick on desired t	ax year for due	dates and furt	hor dotaile	.)	
Tax Year	Net Tax		Penalty/Fees	Interest	Balance Due	Derment Information
2019	\$95,295.56	\$0.00	\$0.00	\$0.00	\$95,295.56	Payment Information
2019	\$93,972.49	\$93,972.49	\$0.00	\$0.00	\$0.00	Concert La
2017	\$71,112.98	\$71,112.98	\$0.00	\$0.00	\$0.00	Special Assessment District
2017	\$16,027.87	\$16,027.87	\$0.00	\$0.00	\$0.00	
2016	\$61,342.16	\$61,342.16	\$0.00	\$0.00	\$0.00	Installment Date Information
2015	\$61,358.65	\$61,358.65	\$0.00	\$0.00	\$0.00	
				Tota	l \$95,295.56	Assessment Informatio