STAFF REPORT

Date: June 9, 2021

To: Mayor and City Council

Thru: Doug Thornley, City Manager

Subject:

D.1. Staff Report (For Possible Action): Presentation, discussion and potential sponsorship of an amendment to the Truckee Meadows Regional Plan to remove 28 parcels totaling ±33.6 acres from the City of Reno's Sphere of Influence (SOI) boundary. The subject parcels are located south of La Salle Heights, east of Burks Boulevard, east and west of Mae Anne Avenue and north of I-80. The parcels have a City of Reno Master Plan land use designation of Large-Lot Neighborhood. Parcel numbers include 039-131-03, 039-131-17 thru 21, 039-131-26, 039-131-28, 039-131-29, 039-131-31 through 039-131-33, 039-133-11, 039-133-21, 039-133-23 through 039-133-28, 039-136-02, 039-136-04 through 039-136-08, 212-121-01 and 212-121-02.

From: Angela Fuss, Assistant Community Development Director

Summary: A request has been made for the City of Reno to sponsor an amendment to the Truckee Meadows Regional Plan (TMRP) removing 28 parcels totaling ±33.6 acres from the City of Reno's Sphere of Influence (SOI) boundary. Materials provided by the property owners indicate that the request is being sought to allow the existing homes, many of which were approved and constructed decades ago under Washoe County's jurisdiction, to be able to expand and be updated under the County's regulations. Most of the parcels are considered legal nonconforming under the City's zoning regulations, and expansion or alteration would require additional entitlements and site improvements. Approval of the requested Regional Plan amendment by the Regional Planning Governing Board (RPGB) would relinquish jurisdictional authority over land use (i.e. building permits, entitlements) to Washoe County. Staff recommends Council sponsor the requested amendment to the TMRP and remove the subject parcels from the City of Reno's SOI and direct staff to submit an application to the Regional Planning Agency for this amendment.

Background: Nevada Revised Statutes (NRS) 278.0274 requires the TMRP identify the spheres of influence for each local government. A city's SOI is the area into which a city plans to expand within the time horizon of the Regional Plan, which is twenty years.

When lands are included in a city's portion of the SOI, NRS 278.02788 sets forth that the city shall adopt a master plan concerning the territory within the SOI. Following adoption of that master plan that is consistent with the Regional Plan, the city may exercise any power conferred pursuant to NRS 278.010 to 278.630 within the SOI. Powers include, but are not limited to, master planning, zoning, divisions of land, parks and playgrounds for residential development and deed restrictions. Extension of such powers to a city that has not yet annexed the real property within its SOI is commonly referred to as exerting extra-territorial jurisdiction.

In 2003, an interlocal agreement was adopted between the City of Reno and Washoe County to govern our authority to exercise extra-territorial jurisdiction within the SOI. Through this agreement, for properties located within the SOI, yet outside of the City of Reno limits, the City of Reno has zoning/land use authority and shall process and inspect all building permits and construction. Within this area, Washoe County maintains business license and code enforcement authority, but the City master plans, zones, and issues building permits.

Currently, the properties have City of Reno Master Plan land use designation of Large-Lot Neighborhood (LL) and a City of Reno zoning designation of Large Lot Residential (1 acre) (LLR1) and is part of the McQueen Neighborhood Planning Area.

At this time the applicant is proposing to remove the subject properties from the City of Reno's SOI, which would result in the properties remaining within unincorporated Washoe County.

Discussion: Amendments to the TMRP may be sponsored by any of the three local governing bodies, as well as the RPC and RPGB. In this instance, the applicant applied directly to the City of Reno. In order to move the request forward, Council must sponsor an amendment to the TMRP.

Sponsorship of this Regional Plan amendment and ultimate approval by the RPGB would relinquish jurisdictional authority over land use (i.e. building permits, entitlements) to Washoe County. This rollback of ± 33.6 from the City of Reno's SOI will revert land back into unincorporated Washoe County's planning jurisdiction.

All transfers of lands into or out of a city's SOI must comply with the most recent TMRP. The current Regional Plan policy RC2 outlines that the following conditions must be adhered to when lands are removed from a City's SOI:

- 1. The affected local governments must confer regarding potential amendments to the SOI and provide TMRPA with proof of discussion and any comments as part of the submission.
- 2. Rationale for the request, including an analysis of changes to conditions in the Region

- and in the vicinity of the request.
- 3. An accompanying master plan amendment must be submitted to establish the appropriate land use planning authority on site at the time of the SOI request.
 - a. If the master plan land use proposed for the site is translated to a nearly equivalent land use utilizing Table 3.3, the conformance review analysis will not be subject to a strict review of the policies in the Regional Plan
 - b. If the master plan land use proposed for the site is not in line with a nearly equivalent land use translation from Table 3.3, the master plan conformance review analysis will include a substantive review using the applicable Regional Plan policies.

Excerpt from TMRP Table 3.3 – Jurisdictional Master Plan Land Use Translation Table

Washoe County	Reno	Sparks
Rural Residential	Large-Lot Neighborhood	Large Lot Residential
	Unincorporated Transition	Rural Reserve
Suburban Residential	Large-Lot Neighborhood	Large Lot Residential
	Single-Family Neighborhood	Low Density Residential
		Intermediate Density Residential

The subject parcels currently have a City of Reno land use designation of Large-Lot Neighborhood, which would translate to a Washoe County land use designation of Suburban Residential. The parcels are located within Tier 2 of the TMRP Regional Land Use Designation, defined as areas within the Truckee Meadows Service Area where there is generally less dense development occurring at suburban levels, with some higher density nodes, and third in the priority hierarchy for development.

Financial Implications: Final approval of the requested amendment through the RPGB would remove any future responsibility for the provision of public services and infrastructure by the City of Reno to the subject properties.

Legal Implications: Legal review completed for compliance with City procedures and Nevada Law.

Recommendation: Staff recommends Council sponsor the requested amendment to the Truckee Meadows Regional Plan and remove the subject parcels from the City of Reno's Sphere of Influence and direct staff to submit an application to the Regional Planning Agency for this amendment.

Proposed Motion: I move to approve staff recommendation.

Attachments:

- Exhibit A Maps (PDF)
- Exhibit B Parcel Information (PDF)
- Exhibit C Mesa Park Petition and Signed Affidavits (5 23 21). (PDF)

Billinghurst Mid. Westergard Elem AVENIDA DE LANDA SHARLANDS MAE'ANNE THE PERSON NAMED IN COLUMN TWO IS NOT THE PERSON NAMED IN COLUMN TWO IS NOT THE PERSON NAMED IN COLUMN TO THE PERSON NAMED IN GREENBEL HIGHLAND DITCH SIERRA VISTA FUTURE PARK SUBJECT SITE SOMERSETT BOEB CARCIONE PROPERTY MOGUL OPEN SPACE

VICINITY MAP

Mesa Park SOI Rollback

Subject Area ▶



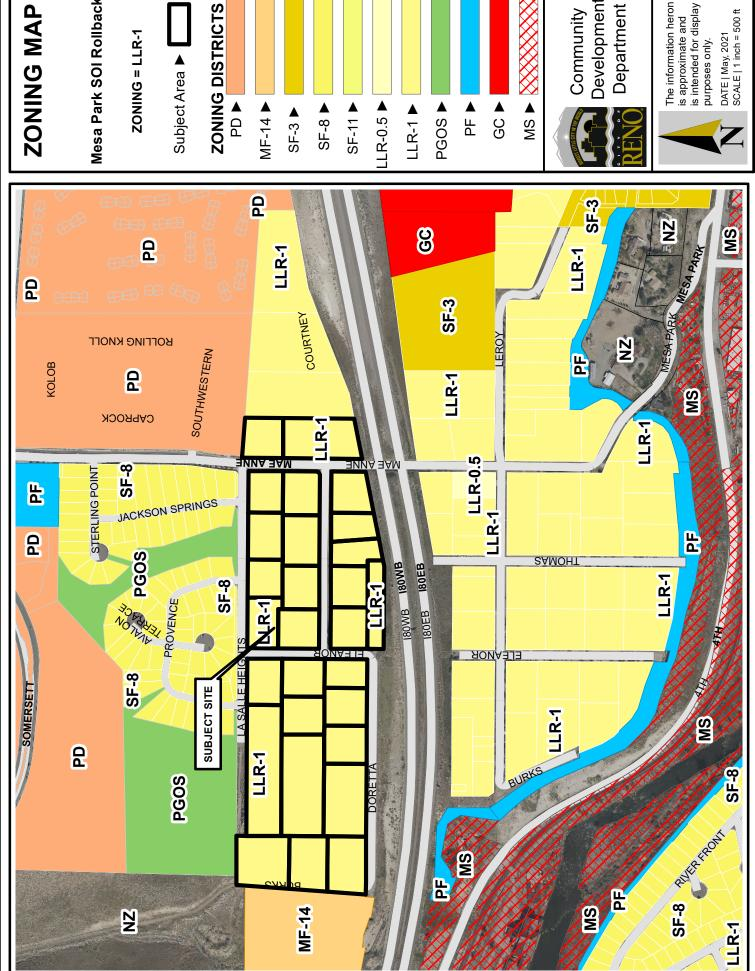


Development Department Community



The information heron is approximate and is intended for display purposes only.

DATE | May, 2021 SCALE | 1 inch = 1,000 ft



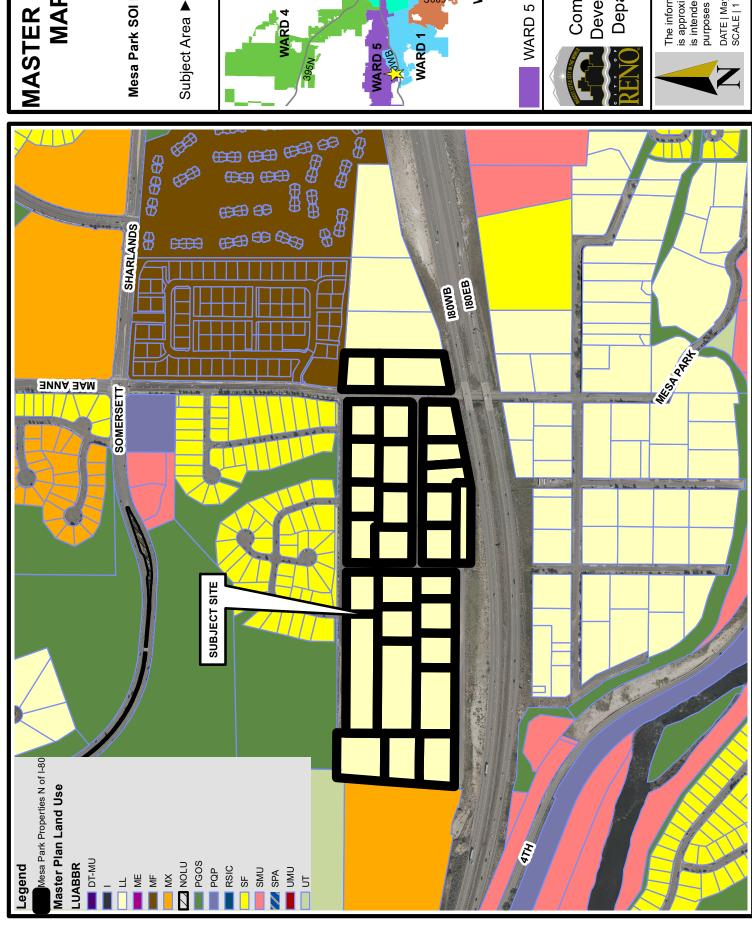
ZONING MAP

Mesa Park SOI Rollback

Development Community

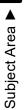
The information heron is approximate and is intended for display purposes only.

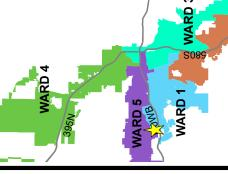
DATE | May, 2021 SCALE | 1 inch = 500 ft



MASTER PLAN MAP

Mesa Park SOI Rollback





WARD 2



Department



The information heron is approximate and is intended for display purposes only.

DATE | May 2021 SCALE | 1 inch = 500 ft

Owner	Parcel Number	Address	Parcel Acreage	Reno Master Plan	City Zoning
DICKMAN, BLAINE R & CORINNE E	039-131-03	265 Eleanor Ave., Washoe County, NV 89523	0.763	Large-Lot Neighborhood	LLR1
HARVEST HILL PROPERTIES LLC	039-131-17	280 La Salle Heights, Washoe County, NV 89523	1	Large-Lot Neighborhood	LLR1
HASTINGS LIVING TRUST, JOHN B	039-131-18	290 La Salle Heights, Washoe County, NV 89523	2.83	Large-Lot Neighborhood	LLR1
STEWART, GEORGE, and GHISLETTA, JESSE L	039-131-19	8455 Doretta Ln., Washoe County, NV 89523	7-	Large-Lot Neighborhood	LLR1
PEDROTTI, ANTHONY	039-131-20	275 Doretta Ln., Washoe County, NV 89523	7-	Large-Lot Neighborhood	LLR1
CORDOVA, TONY M	039-131-21	8485 Doretta Ln., Washoe County, NV 89523	1.918	Large-Lot Neighborhood	LLR1
ALLEGRETTO, BRYAN J & MIKAYLA C	039-131-26	8465 Doretta Ln., Washoe County, NV 89523	2.693	Large-Lot Neighborhood	LLR1
Schulz, Michael and Jessica	039-131-28	8445 Doretta Ln., Washoe County, NV 89523	1	Large-Lot Neighborhood	LLR1
Sack, Robert and Lynn	039-131-29	275 Eleanor Ave., Washoe County, NV 89523	1	Large-Lot Neighborhood	LLR1
CGLRR TRUST, Owner 2 or Trustee-GERKEN TRUSTEE, WALTER C. TRUSTEE, Owner 3 or Trustee-REMINGTON TRUSTEE, LINDA	039-131-31	270 Burks Blvd., Washoe County, NV 89523	1.613	Large-Lot Neighborhood	LLR1
FOREST B HARNESS & QING Y WANG TRUST	039-131-32	250 Burks Blvd., Washoe County, NV 89523	1.28	Large-Lot Neighborhood	LLR1
Buick Properties LLC	039-131-33	0 La Salle Heights, Washoe County, NV 89523	1.344	Large-Lot Neighborhood	LLR1
WARD, CRYSTAL	039-133-11	295 Mae Anne Ave., Washoe County, NV 89523	668.0	Large-Lot Neighborhood	LLR1
LUDWIG, RYAN & KATHLEEN	039-133-21	250 La Salle Heights, Washoe County, NV 89523	1.024	Large-Lot Neighborhood	LLR1
Sredy, Mark & Patty	039-133-23	260 La Salle Heights, Washoe County, NV 89523	1	Large-Lot Neighborhood	LLR1
MacLennan, Alex & Tara	039-133-24	290 Eleanor Ave., Washoe County, NV 89523	1	Large-Lot Neighborhood	LLR1
Howland, Edward & Amber	039-133-25	270 Eleanor Ave., Washoe County, NV 89523	1	Large-Lot Neighborhood	LLR1
Sredy, Mark & Patty	039-133-26	260 Courtney Ln, Washoe County, NV 89523	1	Large-Lot Neighborhood	LLR1

	1000	285 Mae Anne Ave., Washoe	,		
Kerlin, Deborah L. and Hargraves, Shelley J.	039-133-27	County, NV 89523	-	Large-Lot Neighborhood	LLR1
Kerlin, Deborah L. and Hargraves, Shelley J.	039-133-28	250 Courtney Ln., Washoe County, NV 89523	1.16	Large-Lot Neighborhood	LLR1
PINKSTON, EVERETTE D, and Owner 2 or Trustee-PINKSTON, BARBARA C., Owner 3 or Trustee-ATKINS-GRAVIER,	030-136-02	245 Mae Anne Ave., Washoe	° ° ° ° ° ° ° ° ° ° ° ° ° ° ° ° ° ° °	or Neighborhood	_ _ 0
	20-001-000	Goding, 147 65525	66:50	Earge-Early Silbolliosa	
ARELLANO, JOSE et al (AND OTHERS) Owner 2 or Trustee- ARELLANO, ADELA	039-136-04	250 Eleanor Ave., Washoe County, NV 89523	6.0	Large-Lot Neighborhood	LLR1
TABER FAMILY TRUST, ANDREW & KIMBERLY	039-136-05	275 Courtney Ln., Washoe County, NV 89523	0.946	Large-Lot Neighborhood	LLR1
MILLER, MICHAEL W & CHESLEY S	039-136-06	265 Courtney Ln., Washoe County, NV 89523	0.946	Large-Lot Neighborhood	LLR1
ROCCO, MICHAEL P. et al (AND OTHERS)	039-136-07	255 Courtney Ln., Washoe County, NV 89523	0.761	Large-Lot Neighborhood	LLR1
BRESHEARS, DAMON & LINDSEY	039-136-08	251 Courtney Ln., Washoe County, NV 89523	0.761	Large-Lot Neighborhood	LLR1
Wilhelm, Gerd	212-121-01	290 Mae Anne Ave., Reno, NV 89523	~	Large-Lot Neighborhood	LLR1
Lamantia, Chuck & Loni	212-121-02	260 Mae Anne Ave. Washoe County, NV 89523	1.88	Large-Lot Neighborhood	LLR1

City of Reno

1 East First Street, Second Floor

Reno, Nevada 89501

Re: Mesa Park Subdivision Annexation

Dear Madam Mayor and Reno City Council,

We are formally requesting that the City of Reno consider not exerting its extraterritorial jurisdiction on the Mesa Park Subdivision (NE ½ Section 13, T19N – R18E) as it is currently located within Washoe County as well as within the City of Reno Sphere of Influence.

The Mesa Park Subdivision includes rural lots ranging from .51 acres to 2.83 acres and often include farming an agriculture. All homes in the Mesa Park Subdivision are custom homes. Ten of the homes are single-story ranch homes.

Many of the homes on the lots are older and in need of remodeling. However, in doing so, we are struggling to adhere to both Reno and Washoe County requirements. This includes but is not limited to the following:

- City of Reno requiring additional structures be located 20 feet from property line and behind main dwelling.
 Many of these homes were built at the back of the property line on 1+ acres and no additions can be added behind the home. The expectation is to be able to make use of the full property by building in front and to the sides of the home.
- City of Reno requiring paved easements to said dwellings. With many lots being 1+ acre, it is cost prohibitive to require a road running through the property to reach said dwelling (quotes ranging from \$45,000-\$60,000).
- City of Reno requirement of sidewalks and gutter additions. With lots being of substantial size, the requirements are very cost prohibitive, often costing more than the remodel or addition themselves (quote received for sidewalks was \$82,000 for a single property).

Most of the homes in the Mesa Park Subdivision were built originally between 1970-1980's and are in need of updating. During the original builds, the area was not under City of Reno SOI, therefore, homes were not built to City of Reno land requirements and to make additions/remodels, we are finding it impossible and cost prohibitive to adhere to City of Reno requirements.

This subdivision is a low/middle class community with smaller homes and families looking to update the homes through owner construction permits. These are not owned by development companies looking to circumvent the system. We simply want to be able to afford our remodels. The Mesa Park Subdivision does not use City of Reno tax supported services (Fire, Police). The residents of Mesa Park Subdivision do not have any rights or decision making when it comes to Reno City politics, bills, or amendments. Therefore, it is not sound for the residents of the Mesa Park Subdivision to be required to obtain permits for a city in which we do not belong.

Thank you for your serious consideration.

With Respect,

amendments. Therefore, it is not sound for the residents of the Mesa Park Subdivision to be required to obtain permits for a city in which we do not belong.

Thank you for your serious consideration.

With Respect,		
uch-	Walter C. Gerken	4-2-2021
Owner Signature	Owner Name	Date
APN#039-131-31, Address: 270 Burks, Blvd, W	ashoe County, 89523	
"See Last Page	· · · · · · · · · · · · · · · · · · ·	
Owner Signature	Owner Name	Date
APN#039-131-32, Address: 250 Burks, Blvd, W	ashoe County, 89523	
Lelu B. Himos	JOHN B. MASTING	5 4/11/21
Owner Signature	Owner Name	Date
APN#039-131-18, Address: 290 La Salle Heigh	ts, Washoe County, 89523	
# 12	Bryan Allegretto + Mikayla	4/2/21
Owner Signature	Owner Name	Date
APN#039-131-26, Address 8465 Doretta Ln.,	Washoe County NV 89523	
forthe !	Tordova.	11April 20
Owner Signature	Owner Name	Date
APN#039-131-21, Address: 8485 Doretta Ln.,	Washoe County NV 89523	
Cay Hamm -	CARL SASSENRATH	4/9/21
Owner Signature	Owner Name	Date

APN#039-131-17, Address: 280 La Salle Heigh	ts, Washoe County, 89523	
Owner Signature John John John John John John John John	Michael Schulz Jessica Schulz	4/3/2021 Date
Owner Signature APN#039-131-29, Address: 275 Eleanor Ave.,	Owner Name Washoe County 89523	4/1/202) Date
Owner Signature	Owner Name	4(4)21 Date
APN#039-131-19, Address: 8455 Doretta Ln., Owner Signature	9	04.02.21 Date
Coreine Llick	ORINNE E DICKMAN	04 02 21
Owner Signature APN#039-131-03, Address: 265 Eleanor Ave.,	Owner Name Washoe County, 89523	Date
Owner Signature	Darred Ward Owner Name	3/31/21 Date
APN#039-133-11, Address: 295 Mae Anne Av	e., Washoe County, 89523	
Owner Signature -	Owner Name	3/3 / Date

APN#039-133-21, Address: 250 La Salle Heights, Washoe County, 89523

	Mark Svedy	4/2/21
Owner Signature	Owner Name	Date
APN#039-133-23, Address: 260 La Salle Heig	hts, Washoe County, 89523	
Owner Signature APN#039-133-24, Address: 290 Eleanor Ave.	Owner Name Owner County, 89523	4-1-2021 Date
Aub D Owner Signature	Amber Howland Owner Name	4/1/21 Date
APN#039-133-25, Address: 270 Eleanor Ave.		Date
mal Spedy	Ratty Sredy Mark Sredy	4/2/21
Owner Signature Mal A	Owner Name	Date
APN#039-133-26, Address: 260 Courtney Lin	Washoe County, 89523	
Owner Signature	Chycu Lawruh M Owner Name	4-8-21 Date
APN#039-133-28, Address: 250 Courtney Ln	Shelley Hargrave.	7 04/0.8/ 5
Owner Signature	Owner Name	Date
APN#039-133-27, Address: 285 Mae Anne A	ve., Washoe County, 89523	
Owner Signature	Owner Name	Date 4/8
APN#039-136-02, Address: 245 Mae Anne A Darbara L. Pink	Owner Name Eve., Washoe County, 89523 Show BARBARA L.F.	PINKSTON

Tureseg Breste	aux Lindsey Breshears	4-2-20
Owner Signature /	Owner Name	Date
APN#039-136-08, Address: 251 C	ourtney Ln., Washoe County, 89523	
M. Porco	Michael Rocco	4-2-2
Owner Signature	Owner Name	Date
APN#039-136-07, Address: 255 C	ourtney Ln., Washoe County, 89523	
Mar Mar	Mile Miller	4-2-202
Owner Signature	Owner Name	Date
APN#039-136-06, Address: 265 C	Courtney Ln., Washoe County, 89523	
APN#039-136-05, Address: 275 0	Courtney Ln., Washoe County, 89523	
APN#039-136-05, Address: 275 (Courtney Ln., Washoe County, 89523	
APN#039-136-05, Address: 275 C	Courtney Ln., Washoe County, 89523 Owner Name	Date
Owner Signature		Date
Owner Signature	Owner Name	Date Date
Owner Signature APN#039-139-01, Address: 225 N	Owner Name Mae Anne Ave., Washoe County, 89523	
Owner Signature APN#039-139-01, Address: 225 N	Owner Name Viae Anne Ave., Washoe County, 89523 Owner Name	
Owner Signature APN#039-139-01, Address: 225 N	Owner Name Viae Anne Ave., Washoe County, 89523 Owner Name	

- Date
- Date
- Date

JOSE M ARELIANO

AAN 03913604 Address: 250 Eleanor Ave. Washoe County 89523

1ARR 21

APN#039-131-32, Address: 250 Burks, Blvd, Washoe County, 89523

Owner Signature

Owner Name

Forest Bruce Harvess 4 Qing Yun Wang

Andrea Brosheau	D Lindsey Breshears	4-2-2021
Owner Signature	Owner Name	Date
APN#039-136-08, Address: 251 Court	ney Ln., Washoe County, 89523	
M. Pocco	Michael Rocco	4-2-200
Owner Signature	Owner Name	Date
APN#039-136-07, Address: 255 Court	ney Ln., Washoe County, 89523	
Mar Man	Mike Miller	4-2-2021
Owner Signature	Owner Name	Date
APN#039-136-06, Address: 265 Court	ney Ln., Washoe County, 89523	
anen Jonen	ANDREW L. TABLE	5/3/2021
Owner Signature	Owner Name	Date
APN#039-136-05, Address: 275 Court	ney Ln., Washoe County, 89523	
Owner Signature	Owner Name	Date
APN#039-139-01, Address: 225 Mae /	Anne Ave., Washoe County, 89523	
Owner Signature	Owner Name	Date
APN#039-139-05, Address: 220 Thom	as Ave., Washoe County, 89523	
Owner Signature	Owner Name	Date

amendments. Therefore, it is not sound for the residents of the Mesa Park Subdivision to be required to obtain permits for a city in which we do not belong.

Thank you for your serious consideration.

With Respect,		
- WCA-	WOLTER C. GERKEN	4-2-2021
Owner Signature	Owner Name	Date
APN#039-131-31, Address: 270 Burks, Blvd,	Washoe County, 89523	
See Last Pag	*	
Owner Signature	Owner Name	Date
APN#039-131-32, Address: 250 Burks, Blvd,	Washoe County, 89523	
blu B. Hans	JOHN B. HASTINE	55 4/11/21
Owner Signature	Owner Name	/ / Date
APN#039-131-18, Address: 290 La Salle Heig	ghts, Washoe County, 89523	
Owner Signature	Bryan Allegretto + Mikayla Owner Name Allegretto	4/2/2/ Date
APN#039-131-26, Address: 8465 Doretta Ln.	., Washoe County NV 89523	
forthe !	1 Cordova	11April 202
Owner Signature	Owner Name	Date
APN#039-131-21, Address: 8485 Doretta Ln.	., Washoe County NV 89523	
Owner Signature	CARL SASSENRATH Owner Name	4/9/21
OTTICI DIBIIGUIC	CANTEL MATTIE	Date

APH \$039-131-17, Address: 280 La Salle Heights, Washoe County, 89523

APN#039-131-17, Address: 280 La Salle Hei	ahts Washoo County 80572	
Owner signatures ica Solution	Michael Schulz Jessica Schulz Owner Name	4/2/2021 Date
APN#039-131-28, Address: 8445 Doretta Lr	n., Washoe County NV 89523	
John fails Owner Signature	ROBERT Y LYNN SAGK	4/1/202) Date
APN#039-131-29, Address: 275 Eleanor Avo	e Washoe County, 89523	
Almoud	Jose Ghisletta	44/21 Date
Owner Signature	Owner Name	Date
APN#039-131-19, Address: 8455 Doretta Li	n., Washoe County, 89523	
Owner Signature	TONY PEDROTTI	04.02.21 Date
APN#039-131-20, Address: 275 Doretta Ln.	., Washoe County, 89523	
	CORINNE E DICKMAN	04/02/21
Owner Signature	Owner Name	['] Date
APN#039-131-03, Address: 265 Eleanor Av	Owner Name	3/31/21 Date
APN#039-133-11, Address: 295 Mae Anne	Ave., Washoe County, 89523	2414
Owner Signature APN#039-133-21, Address: 250 La Salle He	Owner Name	3/3/ Date
ביין ייים ביים ביים ביים וליים ו	ignes, washide county, 89523	

signed below	Mark Svedy	4/2/21
Owner Signature	Owner Name	Date
APN#039-133-23, Address: 260 La Salle Heig		
Owner Signature	Tara MacLennan Owner Name	4-1-2021 Date
APN#039-133-24, Address: 290 Eleanor Ave	., Washoe County, 89523	
Aub A	Amber Howland	4/1/21
Owner Signature	Owner Name	Date
APN#039-133-25, Address: 270 Eleanor Ave	., Washoe County, 89523	
039-133-26, Address: 260 Gourtney L	Mark Sredy Duo Courtney in Inashoe County, 5 Owner Name Mashoe County, 89523	4(2/21 <u>4(2/21</u> 39523 Date
Owner Signature	Chyca Lawruhy Owner Name	4-8-4 Date
APN#039-133-28, Address: 250 Courtney Lr		
Thilly for pres	Shelley Hargraves	7 04/08/24
Owner Signature	Owner Name	Date
APN#039-133-27, Address: 285 Mae Anne A	ve., Washoe County, 89523	
Signed above	*	
Owner Signature	Owner Name	Date 4/ala
Barbara L. Punk	Owner Name Ave., Washoe County, 89523 BARBARA LT	INKSTON

	Shieley	5/19/2
	S. HANDLIN	5/17/2
APN#039-137-04, Address: 8855 Leroy St., Wash	County BOE22	,
a y, vide, dos. doss teroy st., wasr	10e County, 89523	
Owner Name		Date
APN#030-137 05 Address 8005 Laws 6: 144		Date
APN#039-137-05, Address: 8895 Leroy St., Wash	noe County, 89523	
Own at Name		-
Owner Name		Date
APN#039-137-06, Address: 8101 Leroy St., Wasl	hoe County, 89523	
Owner Name		Date
APN#039-137-07, Address: O Lerpy St., Washoe	County, 89523	
tus M AM.		
TOSE M ARELIANO		LARP ?1
		The Co
913604 Address: 250 E	ileanor Ave. Washo	2 County 89523
Ja P. Sell	Pen	d Pe Wilhelm

wner Signature	Owner Name	9-2-20 Date
PN#039-136-08, Address: 251 Courtney I	Ln., Washoe County, 89523	
M. Pocco	Michael Rocco	4-2-2
wner Signature	Owner Name	Date
PN#039-136-07, Address: 255 Courtney I	Ln., Washoe County, 89523	
Mar Mar	Mulce Miller	4-2-20
Owner Signature	Owner Name	Date
NPN#039-136-06, Address: 265 Courtney I	Ln., Washoe County, 89523	
anen Toman	ANDREW L. TABER	5/3/20
Owner Signature	Owner Name	Date
Owner Signature APN#039-136-05, Address: 275 Courtney I		Date
	Ln., Washoe County, 89523 Owner Name	Date Date
Owner Signature Owner Signature Owner Signature Owner Signature	Owner Name Ave., Washoe County, 89523 Owner Name	
APN#039-136-05, Address: 275 Courtney I	Owner Name Ave., Washoe County, 89523 Owner Name	Date

ner Signature	Owner Name	Date
N#039-138-01, Address: 8405 L	eroy St., Washoe County, 89523	
	9	
vner Signature	Owner Name	Date
N#039-138-02, Address: 8433 l	eroy St., Washoe County, 89523	
RAG	SRAySbraka	5-19-21
wner Signature	Owner Name	Date
PN#039-138-03, Address: 8443	Leroy St., Washoe County, 89523	
lames 9. H	auser James F. Ha	juser 5-13-20
Owner Signature	Owner Name	Date
APN#039-137-01, Address: 900 E	leanor Ave., Washoe County, 89523	
H		
Owner Signature	Owner Name	Date
APN#039-137-02, Address: 8775	Leroy St., Washoe County, 89523	
Bigned above April	#029-187-04	
Owner Signature	Owner Name	Date
_	Leroy St., Washoe County, 89523	

Owner Signature APN#039-148-01 8410 Leron Co. 111	Owner Name	Date
APN#039-148-01, 8410 Leroy St., Washoe County, 899	523	
1100	Nieda Cheviden	8/13/21
Owner Signature	Owner Name	Date
APN#039-148-02, 175 Eleanor Ave., Washoe County, 8	39523	
- huse Harris	Michael i Lisa Hans	5/13/21
Owner Signature	Owner Name	Date
APN#039-148-03, 150 Burks Blvd., Washoe County, 89	523	
Soudres Therenton	L.w. Floraton	5-13-21
Owner Signature	Owner Name	Date
		german reprincipal conditions de la
Owner Signature	Owner Name	Date
APN#039-148-29, 125 Eleanor Ave., Washoe County N	Roy & RAND; WALKER	<u>_ 5-17-</u>
Owner Signature	Owner Name	Date
APN#039-148-30, 120 Burke Blvd., Washoe County, 89	523	
, A		-
Owner Signature	Owner Name	Date
APN#039-148-31, Washoe County NV 89523		
Owner Signature	Owner Name	Date
APN#039-148-37, 8690 Leroy St., Washoe County, 8952	23	

Elizabeth Beekle	Elizabeth H. Biehle	5/16/21
Owner Signature	Owner Name	Date
APN#039-148-38, 195, Thomas Ave., Washoe County,	89523	
Owner Signature	Owner Name	Date
APN#039-148-42, 150 Eleanor Ave., Washoe County, 8	39523	
11	~ 1	
	Steve LiDlaw	5-16-21
Owner Signature	Owner Name	Date
APN#039-148-43, 175 Thomas Ave., Washoe County, 8	89523	
1/ // -	011	ر ر سر
(f/m/Pm	KVSS TROCKES	5-16-21
Owner Signature	Owner Name	Date
APN#039-148-44, 145 Thomas Ave., Washoe County, 1	89523	
Owner Signature	Owner Name	Date
APN#039-148-45, Washoe County, 89523	1 1.0	
+ Trust Donor	Laura Mon red	5/13/21
1 Jura V	Owner Name	_
Owner Signature APN#039-148-40, 100 Elanor Ave., Washoe County, 89		Date
CAPIANOSS-140-40, 100 Eldilor Mcci, 110siloc conint)		
Same owner 1 signed al	sove	
Owner Signature	Owner Name	Date
APN#039-148-41, 105 Thomas Ave., Washoe County,	89523	
I Stephine De Box	Stephanie S. SeBear	5/13/21
Owner Signature	Owner Name	Date
APN#039-148-12, 8378 Leroy St., Washoe County, 895	523	

/		
jowner Signature	Owner Name	Date
APN#039-148-13, 150 Thomas Ave., Washoe Co	unty, 89523 Lonathan P. Wathen	05/16/2002
owner Signature	Owner Name	Date
APN#039-148-14, 140 Thomas Ave., Washoe Co.	.nty, 89523	
Owner Signature APN#039-148-15, 155 Mae Anne Ave., Washoe (Owner Name	Date
A THOUSE THE 13, 133 IVIDE ATTILE AVE., WASHOE	ounty, 89523.	
Caroly Hansen	Carolyn Hansen	<u>os/16/ao</u>
Owner Signature	Owner Name	Date
APN#039-148-16, 120 Thomas Ave., Washoe Cou	inty, 89523	
Owner Signature APN#039-148-18, 100 Thomas Ave., Washoe Cou	Owner Name inty, 89523	Date
Owner Signature APN#039-148-33, 125 Mae Anne Ave., Washoe Co	Owner Name ounty, 89523	Date
Owner Signature	Owner Name	Date
APN#039-148-34, 0 Mae Anne Ave., Washoe Cou	nty, 89523	
Owner Signature	Owner Name	Date
APN#039-148-35, 105 Mae Anne Ave., Washoe Co	ounty, 89523	

Owner Signature	Owner Name	Date
APN#039-141-40, 8225 Leroy St., Washoe Count	y, 89523	
Owner Signature	Owner Name	Date
Jonle Sille	Loreter Gilberti	5-11-2
-Kyrleger Gilfrif.	Lore la Cilberte	5/11/ 5-71-2
APN#039-141-60, 8220 Leroy St., Washoe Count	y, 89523	<u>-1.</u>
Owner Signature	Owner Name	Date
9		
APN#039-141-54, 8240 Leroy St., Washoe Count	γ, 89523	
Owner Signature	Owner Name	Date
Rosenarie Bachman	ROSEMARIE BACHMAN	5/11/21
The state of the s	4, 05525	, (
Owner Signature APN#039-141-53, 8260 Leroy St., Washoe Count	Owner Name	Date
Owner Claneture		
APN#039-141-56, 8300 Leroy St., Washoe Count		-310
Owner Signature	Owner Name	Date
NPN#039-141-57, 8306 Leroy St., Washoe Count	Owner Name y, 89523	Date
Owner Signature		
APN#039-141-03, 8420 Leroy St., Washoe Count	Owner Name Ty, 89523	Date
Owner Signature	- CORAL PARIS	

Owner Signature Owner Name Date APN#039-141-14, 8155 Leroy St., Washoe County, 89523 **Owner Signature** Owner Name Date APN#039-141-17, 0 Leroy St., Washoe County, 89523 off Rowe 8/02/ **Owner Signature** Date **Owner Name** APN#039-141-16, 8140 Leroy St., Washoe County, 89523 Date **Owner Signature Owner Name** APN#039-141-55, 8345 Mesa Park Rd., Washoe County, 89523 **Owner Name** Date **Owner Signature** APN#039-141-61, 0 Leroy St., Washoe County, 89523 Owner Name Owner Signature Date APN#039-141-58, 8290 Mesa Park Rd., Washoe County, 89523 **Owner Signature Owner Name** Date APN#039-141-48, 8295 Mesa Park Rd., Washoe County, 89523 Owner Signature Owner Name Date APN#039-141-34, 8275 Mesa Park Rd., Washoe County, 89523

obtain permits for a city in which we	do not belong.	at T	
Thank you for your serious considera	tion.		
With Respect,			
Owner Signature	Owner Name	Date	
APN#039-131-31, Address: 270 Burks	, Blvd, Washoe County, 89523		
prior page			_
Owner Signature	Owner Name	Date	
APN#039-131-32, Address: 250 Burks	i, Blvd, Washoe County, 89523		Ŧ
Frest Barness	29/10	Forest Bruce Harness & Qing Yun Wang Revocable trust	4/2
Owner Signature	Owner Name	Revocable Trust Date	
APN#039-131-18, Address: 290 La Sa	lle Heights, Washoe County, 8952	3	
	e		
Prior page			-
Owner Signature	Owner Name	Date	
APN#039-131-26, Address: 8465 Dore	etta Ln., Washoe County NV 89523	3	
prior page			_
Owner Signature	Owner Name	Date	
APN#039-131-21, Address: 8485 Dore	etta Ln., Washoe County NV 89523		
prior page			
Owner Signature	Owner Name	Date	

amendments. Therefore, it is not sound for the residents of the Mesa Park Subdivision to be required to

Shieley Shieley Shieley	5/19/200
APN#039-137-04, Address: 8855 Leroy St., Washoe County, 89523	
Owner Name	Date
APN#039-137-05, Address: 8895 Leroy St., Washoe County, 89523	
Owner Name	Date
APN#039-137-06, Address: 8101 Leroy St., Washoe County, 89523	bate
Owner Name APN#039-137-07, Address: 0 Lerpy St., Washoe County, 89523	Date
Print: JOSE M ARELIANO	JARE ZI
03913604 Address: 250 Eleanor Ave. Wash	
#312-121-01 Address: 290 Mae April Ave Wash	rd P. Wilhel M. Date no e Country 89523
X John F Duck Signorfune Date APN # 039-131-33 Address: 0 L	e Salle Heights